



berwickwaters::

contract of sale

Stage 14 – Lot number:

the pride of the south-east.





CONTRACT OF SALE OF REAL ESTATE

Honour Village, Stage 14

Lot on PS900617P Berwick Waters, Clyde North

AllyLaw

CONTRACT OF SALE OF REAL ESTATE

Property Address: Lot on PS900617P, Berwick Waters, Clyde North

The vendor agrees to sell and the purchaser agrees to buy the property, being the land and the goods, for the price and on the terms set out in this contract.

The terms of this contract are contained in the-

- Particulars of sale; and
- Special conditions, if any;
- General conditions

in that order of priority.

IMPORTANT NOTICE TO PURCHASERS

Cooling-off period (Section 31 Sale of Land Act 1962)

You may end this contract within 3 clear business days of the day that you sign the contract if none of the exceptions listed below applies to you.

You must either give the vendor or the vendor's agent written notice that you are ending the contract or leave the notice at the address of the vendor or the vendor's agent to end this contract within this time in accordance with this cooling-off provision.

You are entitled to a refund of all the money you paid EXCEPT for \$100 or 0.2% of the purchase price (whichever is more) if you end the contract in this way

EXCEPTIONS - The 3-day cooling-off period does not apply if-

- you bought the property at or within 3 clear business days before or after a publicly advertised auction; or
- the property is used primarily for industrial or commercial purposes; or
- the property is more than 20 hectares in size and is used primarily for farming; or
- you and the vendor have previously signed a contract for the sale of the same land in substantially the same terms; or
- you are an estate agent or a corporate body.

SIGNING OF THIS CONTRACT

WARNING: THIS IS A LEGALLY BINDING AGREEMENT. YOU SHOULD READ THIS CONTRACT BEFORE SIGNING IT.

Purchasers should ensure that prior to signing this contract, they have received:

- a copy of the section 32 statement required to be given by a vendor under section 32 of the Sale of Land Act 1962 in accordance with Division 2 of Part II of the Act; and
- a copy of the full terms of this contract.

The authority of a person signing:

- under power of attorney; or
- as director of a corporation; or
- as an agent authorised in writing by one of the parties

must be noted beneath the signature.

Any person whose signature is secured by an estate agent acknowledges being given by the agent at the time

of signing a copy of the terms of	this contract.
SIGNED BY THE PURCHASER	
	on
Print name of person signing	
State nature of authority (if applic (e.g. "Director, Attorney under po This offer will lapse unless accep	·
SIGNED BY THE VENDOR	
	on
Print name of person signing	Tod O'Dwyer / Craig Muse/ Sarah Bloom / Anthony Boyd / Alex Newell / Jill Lim / Theo Della Bosca / Penelope Dabner under power of attorney dated 26 August 2021
State nature of authority (if applicable)	Signed for and on behalf of Frontlink Pty Ltd by an authorised substitute attorney of Frontlink Pty Ltd's attorney Australand Residential No. 156 Pty Ltd (formerly known as Australand Industrial No. 156 Pty Ltd and appointed pursuant to power of attorney dated 14 September 2007) pursuant to power of attorney dated 26 August 2021
SIGNED BY THE DEVELOPER	
	on
Print name of person signing	Tod O'Dwyer / Craig Muse/ Sarah Bloom / Anthony Boyd / Alex Newell / Jill Lim / Theo Della Bosca / Penelope Dabner under power

of attorney dated 26 August 2021

The **DAY OF SALE** is the date by which all parties have signed this contract.

State nature of authority (if applicable)

NOTICE TO PURCHASERS OF PROPERTY "OFF-THE-PLAN"

Off-the-plan sales

Section 9AA(1A)

Sale of Land Act 1962

You may negotiate with the vendor about the amount of the deposit moneys payable under the contract of sale, up to 10 per cent of the purchase price.

A substantial period of time may elapse between the day on which you sign the contract of sale and the day on which you become the registered proprietor of the lot.

The value of the lot may change between the day on which you sign the contract of sale of that lot and the day on which you become the registered proprietor.

on which yo	ou become the	register	ed proprietor.					
			PAR1	ΓICULARS OF	SALE	Ē		
VENDOR'S	ESTATE AGEN	NT						
Name:	Oliver Hume	Real E	state Group Pt	y Ltd				
Address:	Level 2, 4 Riv	erside (Quay, Southbar	nk, Victoria 300	06			
Telephone:	9669 5999	Fax:	9669 5995	DX		Email:		
VENDOR								
Name:	Frontlink Pty	Ltd A	CN 074 034 496	;				
Address:	C/- Level 9, 4	84 St K	ilda Road, Melb	ourne 3004				
VENDOR'S	LAWYER OR (CONVE	YANCER					
Name:	Russell Ken	nedy Pi	y Ltd	F	Ref:	NBW		
Address:	Level 12, 469	La Tro	be Street, Melbe	ourne, 3000				
Telephone	9609 1555	Fax:	9609 1600	DX 494		Email:	nwlasiuk@rk.com.au	
DEVELOPE	R							
Name:	Australand F	Resider	itial No. 156 Pt	y Ltd ACN 10	7 356 5	543		
Address: PURCHASE		lomebu	sh Bay Drive, R	hodes, NSW 2	2138			
Name:								
Address:								
Telephone:						Email:		
Is the purcha	aser registered	for GST	?				Yes	No 🗌
	e purchaser c ditable purpose		on the purchaing the land?	ser's busines	s or e	nterpris	e Yes □	No 🗌
If there is mo		arty nan	ned as Purchas	er, the parties	will ho	old the P	Property in the following	j manner (tic
Joint tenants	; <u> </u>		Tenants in com	mon	☐ i	n the fol	lowing respective share	es:
			%		%		<u></u> %	
IDENTIFICA	TION REQUIR	EMENT	S					
A copy of an	y one of the fol	lowing h	nas been provid	ed to the Vend	dor (ticl	k as app	olicable):	
Australian dr	river's licence			Birth certif	icate			
Australian ci	tizenshin certifi	cate		Passnort*		☐ (*Fo	reign nurchasers must provid	de convi

PURCHASER	R'S LAW	YYER OR CONVEY	ANCER				
Name:			R	ef:			
Address:							
Telephone:		Fax:	DX	Email:			
PROPERTY A	ADDRE	ss					
Address:		d together with any k Waters, Clyde Nort	improvements known h	as Lot on Plan	of Subdivision PS900617P,		
Project Stage:	:Honour	Village Stage 14					
LAND							
Certificate of t Lot on volume 12393 and includes a	title volu propose folios 9 all impro	me folio ed plan of subdivision 174 and 975 and volutivements and fixtures	me 12448 folio 793		e land in certificates of title		
	D WITH	I THE LAND (List or	attach schedule)				
Nil							
PAYMENT		•					
Price		\$	boing 10% of	the price of which	t was paid on		
Deposit		\$	being 10% of the price, of which \$ was paid ("Initial Deposit"), with the balance payable on execution of this contract by the purchaser or within from the date of this contract				
Balance	_	\$	payable at sett	lement			
GST (refer to	Special	Condition 18)					
The price inclu	udes GS	ST (if any) unless the	words ' plus GST ' ap	pear in this box:			
inclusive o	of GST						
If this is a sa		'farming business'	or 'going concern' the	en add the words 'fari	ming business' or 'going		
not applica	able						
If the margin s	scheme	will be used to calcu	late GST then add the	words 'margin schen	ne' in this box:		
margin scl	heme						
SETTLEMEN	Т						
is due on							
unless the lan	id is a lo	ot on an unregistered	plan of subdivision, in	which case settlement	is due on the later of:		
• the abo	ve date	; and					
• 14 days	s after th	ne vendor gives notic	e in writing to the purc	haser of registration of	the plan of subdivision.		
LEASE							
At settlement			vacant possession of general condition 1.1.	the property unless the	e words ' subject to lease'		
not applica	able						
If 'subject to	lease' t	hen particulars of the	e lease are:				

TERMS CONTRACT

NBW 13945571v3 NBW

not applicable

If this	contract	t is intende	ed to be	a terms	contract	within	the me	aning	of the	Sale	of Land	Act 1	1962 th	en a	dd the
words	'terms	contract'	in this	box and	refer to	genera	I condi	tion 23	and	add ar	ny furthe	r pro	visions	by \	vay o
Specia	al Condit	tions:				_						-		-	-

not applicable	
LOAN	
Lender –	
Loan being not less than \$ and no greater	than \$
Approval Date / /	
FOREIGN INTEREST Is the Purchaser a Foreign Interest? Yes No	
If the Purchaser is a Foreign Interest, has the Purchas Yes No	er obtained FIRB approval?
	eans a foreign person as defined in the Foreign Acquisitions ned to be a foreign person pursuant to section 54(7) of the
SPECIAL CONDITIONS	
This contract does not include any special conditions u	inless the words 'Special Conditions' appear in this box:
Special Conditions	
If the contract is subject to 'Special Conditions' then	particulars of the Special Conditions are attached.
Settlement and lodgement will be conducted electr National Law (Victoria) and Special Condition 58 applications applied to the conducted electric National Law (Victoria) and Special Condition 58 applied to the conducted electric National Law (Victoria) and Special Condition 58 applied to the conducted electric National Law (Victoria) and Special Condition 58 applied to the conducted electric National Law (Victoria) and Special Condition 58 applied to the conducted electric National Law (Victoria) and Special Condition 58 applied to the conducted electric National Law (Victoria) and Special Condition 58 applied to the conducted electric National Law (Victoria) and Special Condition 58 applied to the conducted electric National Law (Victoria) and Special Condition 58 applied to the conducted electric National Law (Victoria) and Special Condition 58 applied to the conducted electric National Law (Victoria) and Special Condition 58 applied to the conducted electric National Law (Victoria) and Special Condition 58 applied to the conducted electric National Law (Victoria) and Special Condition 68 applied to the conducted electric National	onically in accordance with the <i>Electronic Conveyancing</i> es, if " EC " is inserted in the box below.
EC	

CONTRACT OF SALE OF REAL ESTATE—GENERAL CONDITIONS

Part 2 of the standard form of contract prescribed by the Estate Agents (Contracts) Regulations 2008

TITLE

1. Encumbrances

- 1.1 The purchaser buys the property subject to:
 - (a) any encumbrance shown in the section 32 statement other than mortgages or caveats;
 and
 - (b) any reservations in the crown grant; and
 - (c) any lease referred to in the particulars of sale.
- 1.2 The purchaser indemnifies the vendor against all obligations under any lease that are to be performed by the landlord after settlement.
- 1.3 In this general condition 'section 32 statement' means a statement required to be given by a vendor under section 32 of the Sale of Land Act 1962 in accordance with Division 2 of Part II of that Act.

2. Vendor warranties

- 2.1 The vendor warrants that these general conditions 1 to 28 are identical to the general conditions 1 to 28 in the standard form of contract of sale of real estate prescribed by the Estate Agents (Contracts) Regulations 2008 for the purposes of section 53A of the Estate Agents Act 1980.
- 2.2 The warranties in general conditions 2.3 and 2.4 replace the purchaser's right to make requisitions and inquiries.
- 2.3 The vendor warrants that the vendor:
 - (a) has, or by the due date for settlement will have, the right to sell the land; and
 - (b) is under no legal disability; and
 - (c) is in possession of the land, either personally or through a tenant; and
 - (d) has not previously sold or granted any option to purchase, agreed to a lease or granted a pre-emptive right which is current over the land and which gives another party rights which have priority over the interest of the purchaser; and
 - (e) will at settlement be the holder of an unencumbered estate in fee simple in the land; and
 - (f) will at settlement be the unencumbered owner of any improvements, fixtures, fittings and goods sold with the land.
- 2.4 The vendor further warrants that the vendor has no knowledge of any of the following:
 - (a) public rights of way over the land;
 - (b) easements over the land;
 - (c) lease or other possessory agreement affecting the land;
 - (d) notice or order affecting the land which will not be dealt with at settlement, other than the usual rate notices and any land tax notices;
 - (e) legal proceedings which would render the sale of the land void or voidable or capable of being set aside.
- 2.5 The warranties in general conditions 2.3 and 2.4 are subject to any contrary provisions in this contract and disclosures in the section 32 statement required to be given by the vendor under section 32 of the *Sale of Land Act 1962* in accordance with Division 2 of Part II of that Act.
- 2.6 If sections 137B and 137C of the *Building Act 1993* apply to this contract, the vendor warrants that:
 - (a) all domestic building work carried out in relation to the construction by or on behalf of the vendor of the home was carried out in a proper and workmanlike manner; and
 - (b) all materials used in that domestic building work were good and suitable for the purpose for which they were used and that, unless otherwise stated in the contract, those materials were new; and
 - (c) domestic building work was carried out in accordance with all laws and legal requirements, including, without limiting the generality of this warranty, the *Building Act* 1993 and regulations made under the *Building Act* 1993.

2.7 Words and phrases used in general condition 2.6 which are defined in the *Building Act 1993* have the same meaning in general condition 2.6.

3. Identity of the land

- 3.1 An omission or mistake in the description of the property or any deficiency in the area, description or measurements of the land does not invalidate the sale.
- 3.2 The purchaser may not:
 - (a) make any objection or claim for compensation for any alleged misdescription of the property or any deficiency in its area or measurements; or
 - (b) require the vendor to amend title or pay any cost of amending title.

4. Services

- 4.1 The vendor does not represent that the services are adequate for the purchaser's proposed use of the property and the vendor advises the purchaser to make appropriate inquiries. The condition of the services may change between the day of sale and settlement and the vendor does not promise that the services will be in the same condition at settlement as they were on the day of sale.
- 4.2 The purchaser is responsible for the connection of all services to the property after settlement and the payment of any associated cost.

Consents

The vendor must obtain any necessary consent or licence required for the sale. The contract will be at an end and all money paid must be refunded if any necessary consent or licence is not obtained by settlement.

6. Transfer

The transfer of land document must be prepared by the purchaser and delivered to the vendor at least 10 days before settlement. The delivery of the transfer of land document is not acceptance of title. The vendor must prepare any document required for assessment of duty on this transaction relating to matters that are or should be within the knowledge of the vendor and, if requested by the purchaser, must provide a copy of that document at least 3 days before settlement.

7. Release of security interest

- 7.1 This general condition applies if any part of the property is subject to a security interest to which the *Personal Property Securities Act 2009* (Cth) applies.
- 7.2 For the purposes of enabling the purchaser to search the Personal Property Securities Register for any security interests affecting any personal property for which the purchaser may be entitled to a release, statement, approval or correction in accordance with general condition 7.4, the purchaser may request the vendor to provide the vendor's date of birth to the purchaser. The vendor must comply with a request made by the purchaser under this condition if the purchaser makes the request at least 21 days before the due date for settlement.
- 7.3 If the purchaser is given the details of the vendor's date of birth under condition 7.2, the purchaser must—
 - (a) only use the vendor's date of birth for the purposes specified in condition 7.2; and
 - (b) keep the date of birth of the vendor secure and confidential.
- 7.4 The vendor must ensure that at or before settlement, the purchaser receives—
 - (a) a release from the secured party releasing the property from the security interest; or
 - (b) a statement in writing in accordance with section 275(1)(b) of the *Personal Property Securities Act 2009* (Cth) setting out that the amount or obligation that is secured is nil at settlement: or
 - (c) a written approval or correction in accordance with section 275(1)(c) of the *Personal Property Securities Act 2009* (Cth) indicating that, on settlement, the personal property included in the contract is not or will not be property in which the security interest is granted.
- 7.5 Subject to general condition 7.6, the vendor is not obliged to ensure that the purchaser receives a release, statement, approval or correction in respect of personal property—
 - (a) that—
 - (i) the purchaser intends to use predominantly for personal, domestic or household purposes; and

- (ii) has a market value of not more than \$5000 or, if a greater amount has been prescribed for the purposes of section 47(1) of the *Personal Property Securities Act* 2009 (Cth), not more than that prescribed amount; or
- (b) that is sold in the ordinary course of the vendor's business of selling personal property of that kind.
- 7.6 The vendor is obliged to ensure that the purchaser receives a release, statement, approval or correction in respect of personal property described in general condition 7.5 if—
 - (a) the personal property is of a kind that may or must be described by serial number in the Personal Property Securities Register; or
 - (b) the purchaser has actual or constructive knowledge that the sale constitutes a breach of the security agreement that provides for the security interest.
- 7.7 A release for the purposes of general condition 7.4(a) must be in writing.
- 7.8 A release for the purposes of general condition 7.4(a) must be effective in releasing the goods from the security interest and be in a form which allows the purchaser to take title to the goods free of that security interest.
- 7.9 If the purchaser receives a release under general condition 7.4(a) the purchaser must provide the vendor with a copy of the release at or as soon as practicable after settlement.
- 7.10 In addition to ensuring that a release is received under general condition 7.4(a), the vendor must ensure that at or before settlement the purchaser receives a written undertaking from a secured party to register a financing change statement to reflect that release if the property being released includes goods of a kind that are described by serial number in the Personal Property Securities Register.
- 7.11 The purchaser must advise the vendor of any security interest that is registered on or before the day of sale on the Personal Properties Securities Register, which the purchaser reasonably requires to be released, at least 21 days before the due date for settlement.
- 7.12 The vendor may delay settlement until 21 days after the purchaser advises the vendor of the security interests that the purchaser reasonably requires to be released if the purchaser does not provide an advice under general condition 7.11.
- 7.13 If settlement is delayed under general condition 7.12 the purchaser must pay the vendor—
 - (a) interest from the due date for settlement until the date on which settlement occurs or 21 days after the vendor receives the advice, whichever is the earlier; and
 - (b) any reasonable costs incurred by the vendor as a result of the delay—as though the purchaser was in default.
- 7.14 The vendor is not required to ensure that the purchaser receives a release in respect of the land. This general condition 7.14 applies despite general condition 7.1.
- 7.15 Words and phrases which are defined in the *Personal Property Securities Act 2009* (Cth) have the same meaning in general condition 7 unless the context requires otherwise.

8. Builder warranty insurance

The vendor warrants that the vendor will provide at settlement details of any current builder warranty insurance in the vendor's possession relating to the property if requested in writing to do so at least 21 days before settlement.

9. General law land

- 9.1 This general condition only applies if any part of the land is not under the operation of the *Transfer of Land Act 1958*.
- 9.2 The vendor is taken to be the holder of an unencumbered estate in fee simple in the land if there is an unbroken chain of title starting at least 30 years before the day of sale proving on the face of the documents the ownership of the entire legal and equitable estate without the aid of other evidence.
- 9.3 The purchaser is entitled to inspect the vendor's chain of title on request at such place in Victoria as the vendor nominates.
- 9.4 The purchaser is taken to have accepted the vendor's title if:
 - (a) 21 days have elapsed since the day of sale; and
 - (b) the purchaser has not reasonably objected to the title or reasonably required the vendor to remedy a defect in the title.
- 9.5 The contract will be at an end if:

- (a) the vendor gives the purchaser a notice that the vendor is unable or unwilling to satisfy the purchaser's objection or requirement and that the contract will end if the objection or requirement is not withdrawn within 14 days of the giving of the notice; and
- (b) the objection or requirement is not withdrawn in that time.
- 9.6 If the contract ends in accordance with general condition 9.5, the deposit must be returned to the purchaser and neither party has a claim against the other in damages.
- 9.7 General condition 10.1 should be read, in respect of that part of the land which is not under the operation of the *Transfer of Land Act 1958*, as if the reference to 'registered proprietor' is a reference to 'owner'.

MONEY

10. Settlement

- 10.1 At settlement:
 - (a) the purchaser must pay the balance; and
 - (b) the vendor must:
 - do all things necessary to enable the purchaser to become the registered proprietor of the land; and
 - give either vacant possession or receipt of rents and profits in accordance with the particulars of sale.
- 10.2 The vendor's obligations under this general condition continue after settlement.
- 10.3 Settlement must be conducted between the hours of 10.00 a.m. and 4.00 p.m. unless the parties agree otherwise.

11. Payment

- 11.1 The purchaser must pay the deposit:
 - (a) to the vendor's licensed estate agent; or
 - (b) if there is no estate agent, to the vendor's legal practitioner or conveyancer; or
 - (c) if the vendor directs, into a special purpose account in an authorised deposit-taking institution in Victoria specified by the vendor in the joint names of the purchaser and the vendor.
- 11.2 If the land sold is a lot on an unregistered plan of subdivision, the deposit:
 - (a) must not exceed 10% of the price; and
 - (b) must be paid to the vendor's estate agent, legal practitioner or conveyancer and held by the estate agent, legal practitioner or conveyancer on trust for the purchaser until the registration of the plan of subdivision.
- 11.3 The purchaser must pay all money other than the deposit:
 - (a) to the vendor, or the vendor's legal practitioner or conveyancer; or
 - (b) in accordance with a written direction of the vendor or the vendor's legal practitioner or conveyancer.
- 11.4 At settlement, payments may be made or tendered:
 - (a) in cash; or
 - (b) by cheque drawn on an authorised deposit-taking institution; or
 - (c) if the parties agree, by electronically transferring the payment in the form of cleared funds.
- 11.5 For the purpose of this general condition 'authorised deposit-taking institution' means a body corporate in relation to which an authority under section 9(3) of the *Banking Act 1959 (Cth)* is in force.
- 11.6 At settlement, the purchaser must pay the fees on up to three cheques drawn on an authorised deposit-taking institution. If the vendor requests that any additional cheques be drawn on an authorised deposit-taking institution, the vendor must reimburse the purchaser for the fees incurred.

12. Stakeholding

- 12.1 The deposit must be released to the vendor if:
 - (a) the vendor provides particulars, to the satisfaction of the purchaser, that either—
 - (i) there are no debts secured against the property; or

- (ii) if there are any debts, the total amount of those debts does not exceed 80% of the sale price; and
- (b) at least 28 days have elapsed since the particulars were given to the purchaser under paragraph (a); and
- (c) all conditions of section 27 of the Sale of Land Act 1962 have been satisfied.
- 12.2 The stakeholder must pay the deposit and any interest to the party entitled when the deposit is released, the contract is settled, or the contract is ended.
- 12.3 The stakeholder may pay the deposit and any interest into court if it is reasonable to do so.

13. GST

- 13.1 The purchaser does not have to pay the vendor any GST payable by the vendor in respect of a taxable supply made under this contract in addition to the price unless the particulars of sale specify that the price is 'plus GST'. However the purchaser must pay to the vendor any GST payable by the vendor:
 - (a) solely as a result of any action taken or intended to be taken by the purchaser after the day of sale, including a change of use; or
 - (b) if the particulars of sale specify that the supply made under this contract is of land on which a farming business is carried on and the supply (or a part of it) does not satisfy the requirements of section 38-480 of the GST Act; or
 - (c) if the particulars of sale specify that the supply made under this contract is of a going concern and the supply (or a part of it) does not satisfy the requirements of section 38-325 of the GST Act.
- 13.2 The purchaser must pay to the vendor any GST payable by the vendor in respect of a taxable supply made under this contract in addition to the price if the particulars of sale specify that the price is 'plus GST'.
- 13.3 If the purchaser is liable to pay GST, the purchaser is not required to make payment until provided with a tax invoice, unless the margin scheme applies.
- 13.4 If the particulars of sale specify that the supply made under this contract is of land on which a 'farming business' is carried on:
 - (a) the vendor warrants that the property is land on which a farming business has been carried on for the period of 5 years preceding the date of supply; and
 - (b) the purchaser warrants that the purchaser intends that a farming business will be carried on after settlement on the property.
- 13.5 If the particulars of sale specify that the supply made under this contract is a 'going concern':
 - (a) the parties agree that this contract is for the supply of a going concern; and
 - (b) the purchaser warrants that the purchaser is, or prior to settlement will be, registered for GST; and
 - (c) the vendor warrants that the vendor will carry on the going concern until the date of supply.
- 13.6 If the particulars of sale specify that the supply made under this contract is a 'margin scheme' supply, the parties agree that the margin scheme applies to this contract.
- 13.7 This general condition will not merge on either settlement or registration.
- 13.8 In this general condition:
 - (a) 'GST Act' means A New Tax System (Goods and Services Tax) Act 1999 (Cth); and
 - (b) 'GST includes penalties and interest.

14. Loan

- 14.1 If the particulars of sale specify that this contract is subject to a loan being approved, this contract is subject to the lender approving the loan on the security of the property by the approval date or any later date allowed by the vendor.
- 14.2 The purchaser may end the contract if the loan is not approved by the approval date, but only if the purchaser:
 - (a) immediately applied for the loan; and
 - (b) did everything reasonably required to obtain approval of the loan; and
 - (c) serves written notice ending the contract on the vendor within 2 clear business days after the approval date or any later date allowed by the vendor; and

- (d) is not in default under any other condition of this contract when the notice is given.
- 14.3 All money must be immediately refunded to the purchaser if the contract is ended.

15. Adjustments

- 15.1 All periodic outgoings payable by the vendor, and any rent and other income received in respect of the property must be apportioned between the parties on the settlement date and any adjustments paid and received as appropriate.
- 15.2 The periodic outgoings and rent and other income must be apportioned on the following basis:
 - (a) the vendor is liable for the periodic outgoings and entitled to the rent and other income up to and including the day of settlement; and
 - (b) the land is treated as the only land of which the vendor is owner (as defined in the Land Tax Act 2005); and
 - (c) the vendor is taken to own the land as a resident Australian beneficial owner; and
 - (d) any personal statutory benefit available to each party is disregarded in calculating apportionment.

TRANSACTIONAL

16. Time

- 16.1 Time is of the essence of this contract.
- 16.2 Time is extended until the next business day if the time for performing any action falls on a Saturday, Sunday or bank holiday.

17. Service

- 17.1 Any document sent by-
 - post is taken to have been served on the next business day after posting, unless proved otherwise;
 - (b) email is taken to have been served at the time of receipt within the meaning of section 13A of the *Electronic Transactions (Victoria) Act 2000*.
- 17.2 Any demand, notice or document required to be served by or on any party may be served by or on the legal practitioner or conveyancer for that party. It is sufficiently served if served on the party or on the legal practitioner or conveyancer—
 - (a) personally; or
 - (b) by pre-paid post; or
 - (c) in any manner authorised by law or the Supreme Court for service of documents, including any manner authorised for service on or by a legal practitioner; or
 - (d) by email.
- 17.3 This general condition applies to the service of any demand, notice or document by or on any party, whether the expression 'give' or 'serve' or any other expression is used.

18. Nominee

The purchaser may nominate a substitute or additional transferee, but the named purchaser remains personally liable for the due performance of all the purchaser's obligations under this contract.

19. Liability of signatory

Any signatory for a proprietary limited company purchaser is personally liable for the due performance of the purchaser's obligations as if the signatory were the purchaser in the case of a default by a proprietary limited company purchaser.

20. Guarantee

The vendor may require one or more directors of the purchaser to guarantee the purchaser's performance of this contract if the purchaser is a proprietary limited company.

21. Notices

The purchaser is responsible for any notice, order, demand or levy imposing liability on the property that is issued or made on or after the day of sale that does not relate to periodic outgoings. The purchaser may enter the property to comply with that responsibility where action is required before settlement.

22. Inspection

The purchaser and/or another person authorised by the purchaser may inspect the property at any reasonable time during the 7 days preceding and including the settlement day.

23. Terms contract

- 23.1 If this is a 'terms contract' as defined in the Sale of Land Act 1962:
 - (a) any mortgage affecting the land sold must be discharged as to that land before the purchaser becomes entitled to possession or to the receipt of rents and profits unless the vendor satisfies section 29M of the Sale of Land Act 1962; and
 - (b) the deposit and all other money payable under the contract (other than any money payable in excess of the amount required to so discharge the mortgage) must be paid to a legal practitioner or conveyancer or a licensed estate agent to be applied in or towards discharging the mortgage.
- 23.2 While any money remains owing each of the following applies:
 - the purchaser must maintain full damage and destruction insurance of the property and public risk insurance noting all parties having an insurable interest with an insurer approved in writing by the vendor;
 - (b) the purchaser must deliver copies of the signed insurance application forms, the policies and the insurance receipts to the vendor not less than 10 days before taking possession of the property or becoming entitled to receipt of the rents and profits;
 - (c) the purchaser must deliver copies of any amendments to the policies and the insurance receipts on each amendment or renewal as evidence of the status of the policies from time to time;
 - (d) the vendor may pay any renewal premiums or take out the insurance if the purchaser fails to meet these obligations;
 - (e) insurance costs paid by the vendor under paragraph (d) must be refunded by the purchaser on demand without affecting the vendor's other rights under this contract;
 - (f) the purchaser must maintain and operate the property in good repair (fair wear and tear excepted) and keep the property safe, lawful, structurally sound, weatherproof and free from contaminations and dangerous substances;
 - (g) the property must not be altered in any way without the written consent of the vendor which must not be unreasonably refused or delayed;
 - (h) the purchaser must observe all obligations that affect owners or occupiers of land;
 - (i) the vendor and/or other person authorised by the vendor may enter the property at any reasonable time to inspect it on giving 7 days written notice, but not more than twice in a year.

24. Loss or damage before settlement

- 24.1 The vendor carries the risk of loss or damage to the property until settlement.
- 24.2 The vendor must deliver the property to the purchaser at settlement in the same condition it was in on the day of sale, except for fair wear and tear.
- 24.3 The purchaser must not delay settlement because one or more of the goods is not in the condition required by general condition 24.2, but may claim compensation from the vendor after settlement.
- 24.4 The purchaser may nominate an amount not exceeding \$5,000 to be held by a stakeholder to be appointed by the parties if the property is not in the condition required by general condition 24.2 at settlement.
- 24.5 The nominated amount may be deducted from the amount due to the vendor at settlement and paid to the stakeholder, but only if the purchaser also pays an amount equal to the nominated amount to the stakeholder.
- 24.6 The stakeholder must pay the amounts referred to in general condition 24.5 in accordance with the determination of the dispute, including any order for payment of the costs of the resolution of the dispute.

25. Breach

A party who breaches this contract must pay to the other party on demand:

- compensation for any reasonably foreseeable loss to the other party resulting from the breach;
 and
- (b) any interest due under this contract as a result of the breach.

DEFAULT

26. Interest

Interest at a rate of 2% per annum plus the rate for the time being fixed by section 2 of the *Penalty Interest Rates Act 1983* is payable on any money owing under the contract during the period of default, without affecting any other rights of the offended party.

27. Default notice

- 27.1 A party is not entitled to exercise any rights arising from the other party's default, other than the right to receive interest and the right to sue for money owing, until the other party is given and fails to comply with a written default notice.
- 27.2 The default notice must:
 - (a) specify the particulars of the default; and
 - (b) state that it is the offended party's intention to exercise the rights arising from the default unless, within 14 days of the notice being given—
 - (i) the default is remedied; and
 - (ii) the reasonable costs incurred as a result of the default and any interest payable are paid.

28. Default not remedied

- 28.1 All unpaid money under the contract becomes immediately payable to the vendor if the default has been made by the purchaser and is not remedied and the costs and interest are not paid.
- 28.2 The contract immediately ends if:
 - (a) the default notice also states that unless the default is remedied and the reasonable costs and interest are paid, the contract will be ended in accordance with this general condition; and
 - (b) the default is not remedied and the reasonable costs and interest are not paid by the end of the period of the default notice.
- 28.3 If the contract ends by a default notice given by the purchaser:
 - the purchaser must be repaid any money paid under the contract and be paid any interest and reasonable costs payable under the contract; and
 - (b) all those amounts are a charge on the land until payment; and
 - (c) the purchaser may also recover any loss otherwise recoverable.
- 28.4 If the contract ends by a default notice given by the vendor:
 - (a) the deposit up to 10% of the price is forfeited to the vendor as the vendor's absolute property, whether the deposit has been paid or not; and
 - (b) the vendor is entitled to possession of the property; and
 - (c) in addition to any other remedy, the vendor may within one year of the contract ending either:
 - (i) retain the property and sue for damages for breach of contract; or
 - (ii) resell the property in any manner and recover any deficiency in the price on the resale and any resulting expenses by way of liquidated damages; and
 - (d) the vendor may retain any part of the price paid until the vendor's damages have been determined and may apply that money towards those damages; and
 - (e) any determination of the vendor's damages must take into account the amount forfeited to the vendor.
- 28.5 The ending of the contract does not affect the rights of the offended party as a consequence of the default.

SPECIAL CONDITIONS

TABLE OF CONTENTS

1	DEFINITIONS	17
2	INTERPRETATION	22
3	GENERAL CONDITIONS DELETED OR AMENDED	23
4	GUARANTEE	24
5	NOMINATION	24
6	ACKNOWLEDGMENTS BY PURCHASER	25
7	DEPOSIT	26
8	DEPOSIT BY BANK GUARANTEE OR DEPOSIT BOND	27
9	LOAN	28
10	DEFAULT	28
11	CONDITION, RISK, IDENTITY AND USE OF PROPERTY	29
12	FOREIGN INVESTMENT	32
13	FIRB APPROVAL	33
14	PURCHASER'S WARRANTIES CONCERNING FUNDS	35
15	SETTLEMENT AND TRANSFER	35
16	CONFIDENTIALITY	36
17	PURCHASER'S WARRANTIES	37
18	GST	38
19	GST WITHHOLDING LEGISLATION	38
20	DUTY INDEMNITY	41
21	VENDOR WARRANTIES	41
22	ADJUSTMENTS	41
23	ADDITIONAL LAND TAX LIABILITY	42
24	NOTICES	43
25	FENCING	43
26	FILLED LAND	44
27	UNREGISTERED PLAN	45
28	PERSONAL INFORMATION	47

29	PURCHASER AS TRUSTEE	48
30	PLANNING CONTROLS	49
31	SECTION 173 AGREEMENTS	49
32	GAIC	50
33	DESIGN AND SITING GUIDELINES	50
34	AMENDMENTS TO RESTRICTIONS	51
35	REPLACEMENT RESTRICTIVE COVENANT	52
36	BUILDING PERMIT	53
37	MEDIUM DENSITY SITES/MULTI DWELLING LOTS	53
38	SIGNAGE	53
39	ENTRY FEATURE	54
40	CONCEPT PLAN	54
41	RECYCLED WATER	54
42	VENDOR'S RIGHT TO MAINTAIN	55
43	UTILITY SERVICES	55
44	ELECTRICAL SUBSTATIONS	55
45	FIBRE OPTIC INSTALLATION	56
46	ACKNOWLEDGEMENT REGARDING STREET NAMES	56
47	BUSHFIRE PRONE AREAS	56
48	INSPECTION	57
49	TIME	57
50	SALES MATERIAL	57
51	ACKNOWLEDGEMENT REGARDING SCHOOL SITE	57
52	OPEN SPACE	57
53	DRAINAGE RESERVES	57
54	DEVELOPER'S OBLIGATIONS	58
55	ACKNOWLEDGEMENT REGARDING FOOTPATHS	58
56	LANDSCAPING	59
57	NATURE STRIP	59
58	FLECTRONIC CONVEYANCING	59

59	FOREIGN RESIDENT CAPITAL GAINS WITHHOLDING TAX	61
60	DISPUTES	61
61	ONLINE DUTIES FORM	62
62	NEIGHBOURHOOD ACTIVITY CENTRE	63
63	BELLS ROAD	63
64	ENERGISATION OF ESTATE	63
65	CARE AND REWARDS PROGRAM	63
66	ELECTRONIC EXECUTION OF CONTRACT	64
67	DISPLAY VILLAGE	65
68	NATIONAL CONSTRUCTION CODE	65
69	GENERAL	66

SPECIAL CONDITIONS

1 DEFINITIONS

In this Contract and the Vendor's Statement, capitalised terms have the meaning given to them in the Particulars of Sale, and, unless the context otherwise requires:

- 1.1 "ASIC" means the Australian Securities & Investments Commission.
- 1.2 "ATO" means the Australian Taxation Office.
- 1.3 "Bank" means an authorised deposit-taking institution as defined in the *Banking Act 1959* (Cth).
- 1.4 "Bank Guarantee" means an unconditional and irrevocable bank guarantee issued by a Bank with a current Standard and Poor rating of A minus or above and an office maintained in Australia, in a form and on terms which are acceptable to the Vendor (acting reasonably).
- 1.5 "Business Day" means a day other than a Saturday, Sunday or public holiday in Melbourne.
- 1.6 "Claim" includes:
 - 1.6.1 any claim, objection, requisition, notice, demand, action, proceeding, litigation, investigation or judgment, whether based in contract, tort, statute or otherwise;
 - 1.6.2 any delay in Settlement or rescission or termination of this Contract or attempt to do so;
 - 1.6.3 the Purchaser requiring the Vendor to take or refrain from taking any action; and
 - 1.6.4 the Purchaser withholding any part of the Price.
- 1.7 **"Clearance Certificate"** means a certificate issued under section 14-220 of Schedule 1 to the TAA.
- 1.8 "Commissioner" has the meaning given in the TAA.
- 1.9 "Concept Plan" means the concept plan attached to the Vendor's Statement.
- 1.10 **"Contaminant**" includes all materials, pollutants, contaminants and substances that make or may make the Property:
 - 1.10.1 polluted as defined in the *Environment Protection Act 2017* (Vic);
 - 1.10.2 poisonous or noxious;
 - 1.10.3 poisonous, noxious, offensive, harmful or potentially harmful to human beings, animals, birds or wildlife, plants or vegetation;
 - 1.10.4 degraded in any way; or
 - 1.10.5 not comply with any Law including any Environmental Law.

- 1.11 "Contract" means this contract of sale of real estate, including the Particulars of Sale, General Conditions, Special Conditions, Schedules and annexures (if any) and attachments to this contract.
- 1.12 "Corporations Act" means the Corporations Act 2001 (Cth).
- 1.13 "Council" means Casey City Council.
- 1.14 "**Default Interest**" means interest calculated at the rate of 2% above the rate for the time being fixed under section 2 of the *Penalty Interest Rates Act 1983* (Vic).
- 1.15 "Deposit Bond" means an unconditional and irrevocable deposit bond issued by a Bank with a current Standard and Poor rating of A minus or above and an office maintained in Australia, in a form and on terms which are acceptable to the Vendor (acting reasonably).
- 1.16 "**Design and Siting Guidelines**" means the design and siting guidelines in the form or substantially in the form of those attached to the Vendor's Statement or as provided by the Vendor to the Purchaser from time to time.
- 1.17 "Development Land" means all the land described in certificate of title volume 4024 folio 689 including any lot, reserve, road or otherwise created upon subdivision of that land.
- 1.18 "**Due Date for Settlement**" means the date provided for in the Particulars of Sale for payment of the Balance.
- 1.19 "**Due Diligence Checklist**" means the due diligence checklist defined in Section 33A of the *Sale of Land Act 1962* (Vic).
- 1.20 "ECN Law" means the Electronic Conveyancing National Law (Victoria).
- 1.21 **"Environmental Law"** means any Law relating to the environment or occupational, health and safety matters or regulating or imposing liability or standards of conduct concerning any substance or material.
- 1.22 **"Finished Surface Levels Plan"** means the layout plan attached to the Vendor's Statement.
- 1.23 "FIRB" means the Foreign Investment Review Board.
- 1.24 "FIRB Application" means a notice of the Purchaser's intention to purchase the Property made and delivered pursuant to the Takeovers Act in the prescribed form and in accordance with any current guidelines or policies regarding Australian foreign investment policy.
- 1.25 **"FIRB Approval"** means the decision made by or on behalf of the Treasurer under the Takeovers Act to the effect that the Commonwealth Government does not object to the transactions contemplated by this Contract, either unconditionally or subject to conditions.
- 1.26 "FIRB Approval Date" means the date which is 60 days after the Day of Sale.
- 1.27 **"Foreign Interest"** means a foreign person as defined in the Takeovers Act and includes a person deemed to be a foreign person pursuant to section 54(7) of the Takeovers Act.

- 1.28 "GAIC" means the growth areas infrastructure contribution pursuant to the GAIC Law.
- 1.29 "GAIC Law" means Part 9B and any other applicable parts of the *Planning and Environment Act 1987* (Vic) and any regulations in relation to GAIC.
- 1.30 **"General Conditions"** means the general conditions included in this Contract.
- 1.31 "Government Agency" means any:
 - 1.31.1 government or government department or other body;
 - 1.31.2 governmental, semi-governmental, municipal, administrative, statutory or judicial person, body or authority; and
 - 1.31.3 a person (whether autonomous or not) charged with administration of any applicable Law.
- 1.32 "**GST**" has the same meaning as defined in the GST Law and also includes penalties and interest.
- 1.33 "GST Act" means the A New Tax System (Goods and Services Tax) Act 1999 (Cth).
- 1.34 "GST Law" has the same meaning as defined in the GST Act.
- 1.35 **"GST Settlement Notification Form**" means the notification given by the Purchaser to the Commissioner that an amount of GST was withheld at Settlement and paid to the Commissioner.
- 1.36 "**GST Withholding Amount**" means the amount that the Purchaser is required to withhold on account of GST from the Price and pay to the Commissioner as notified by the Vendor in the GST Withholding Notice.
- 1.37 "GST Withholding Notice" means the notification required under section 14-255 of Schedule 1 to the TAA to be made on or before the making of the supply which states whether or not the Purchaser is required to make a payment on account of GST to the Commissioner and, if so, the amount of the payment.
- 1.38 **"Guarantee"** means the guarantee and indemnity in the form attached to this Contract.
- 1.39 **"Guarantor**" means the person(s) named in the Guarantee as guarantor.
- 1.40 "Insolvency Event" means:
 - 1.40.1 if the party is a natural person, the party:
 - (a) dies or ceases to be of full legal capacity or otherwise becomes incapable of managing the party's own affairs; or
 - (b) becomes insolvent under administration (as the terms is defined in the Corporations Act);
 - 1.40.2 if the party is a corporation, the party:
 - (a) is placed under administration;

- (b) is placed in liquidation or provisional liquidation;
- (c) has a controller (as defined in the Corporations Act) or analogous person appointed to that party or any of that party's property;
- (d) enters into an arrangement, composition or compromise with, or assignment for the benefit of, any of that party's creditors or any class of them:
- (e) as a result of section 459F(1) of the Corporations Act, is taken to have failed to comply with a statutory demand; or
- (f) lodges an application for that party's voluntary deregistration with ASIC or is subject to any actions by ASIC to initiate the deregistration of that party,

or any analogous event under the laws of any applicable jurisdiction.

- 1.41 "Interest" means interest earned on the Deposit less any taxes, duties, fees, costs and charges.
- 1.42 "Law" means any law, rule, Act, ordinance, regulation, by-law, local law, order, statutory instrument, control, restriction, direction, notice or proclamation and includes the requirements of any municipal or statutory body or any permit, planning scheme or approval affecting the Land.
- 1.43 "**Loss**" means any liability, charge, claim, loss, damage, expense or cost including any legal costs on a solicitor/client basis.
- 1.44 "Online Duties Form" means the digital form introduced and imposed by the SRO for the purpose of assessment of duty on transfers of land.
- 1.45 "Particulars of Sale" means the particulars of sale in this Contract.
- 1.46 "Personal Information" means all personal information as defined in the Privacy Act relating to the Purchaser including all Personal Information set out in this Contract and otherwise collected by the Vendor whether before or after the Contract date.
- 1.47 "Privacy Statement" means the statement containing matters about the Vendor's information-handling practices as required by the Privacy Act set out in Annexure 1.
- 1.48 "**Plan**" means Plan of Subdivision PS900617P a copy of which is annexed to the Vendor's Statement.
- 1.49 "Planning Controls" means the planning scheme, overlays, planning permits and other planning controls imposed by any Law or any regulation of any Government Agency (including any municipal council) which apply to, from time to time, the use or development of the Land or the Development Land.
- 1.50 "Planning Permit" means planning permit PlnA00048/16 issued by the Council on 27 April 2017 or any other planning permit issued for the use and/or development of the Development Land, or any part of the Development Land of which the Land is a part, issued by the Council (as amended from time to time).

- 1.51 "**Privacy Act**" means the *Privacy Act 1988* (Cth) and any ancillary rules, regulations, guidelines, orders, directions, directives, codes of conduct or practice or other instrument made or issued thereunder, including:
 - 1.51.1 any consolidation, amendment, re-enactment or replacement of any of them or the Privacy Act; and
 - 1.51.2 the Australian Privacy Principles under the Privacy Act.
- 1.52 **"Property"** means the Land and any improvements on the Land.
- 1.53 "Purchaser's Warranties" means the Purchaser's warranties referred to in Special Condition 17.1.
- 1.54 "Purchaser Withholding Notification Form" means the notification that the Purchaser is required to make in the approved form under section 16-150(2) of Schedule 1 to the TAA.
- 1.55 "Related Body Corporate" means the same as "Related Body Corporate" means in the Corporations Act.
- 1.56 "Replacement Restrictive Covenant" means the restrictive covenant created or to be created pursuant to Special Condition 35.
- 1.57 "Representatives" means all employees, agents, officers and successors in title of the relevant party.
- 1.58 "Responsible Authority" means the responsible authority under the Casey Planning Scheme in respect of the Land.
- 1.59 "Restrictions" means the restrictions, building envelopes and the building envelope profiles forming part of the Plan, some or all of which may be included in a Memorandum of Common Provisions incorporated into the Plan, a copy of which current form is set out in the Plan (and Memorandum of Common Provisions, if applicable) attached to the Vendor's Statement. If Replacement Restrictive Covenants are required then such covenants also constitute Restrictions.
- 1.60 **"Sales Material**" means any marketing and/or sales publications, price lists, Concept Plans, any other plans, and advertisements issued by or on behalf of the Vendor or any Related Body Corporate.
- 1.61 "**Schedule**" means a schedule to this Contract.
- 1.62 "Section 173 Agreement" means an agreement under Section 173 of the Planning and Environment Act 1987 (Vic).
- 1.63 "**Settlement**" means:
 - 1.63.1 the provision of:
 - (a) vacant possession; or
 - (b) receipt of the rents and profits,

- 1.63.2 of the Property to the Purchaser; and
- 1.63.3 the acceptance of title and payment by the Purchaser of the Price and all other money due to the Vendor under this Contract.
- 1.64 "Settlement Date" means the date Settlement occurs.
- 1.65 "Special Conditions" means the special conditions included in this Contract.
- 1.66 "**Subscriber**" means a subscriber for the purposes of the ECN Law.
- 1.67 "SRO" means the Victorian State Revenue Office.
- 1.68 "TAA" means the Taxation Administration Act 1953 (Cth).
- 1.69 "**Takeovers Act**" means the *Foreign Acquisitions and Takeovers Act 1975* (Cth) and includes any policies published by FIRB from time to time.
- 1.70 "**Treasurer**" means the Treasurer of the Commonwealth of Australia, or such other person or entity authorised to make a decision under the Takeovers Act with respect to the Purchaser's acquisition of the Property.
- 1.71 "**Transfer**" means the instrument of transfer of land to the Purchaser.
- 1.72 "Vendor's Lawyers" means Russell Kennedy Pty Ltd of Level 12, 469 La Trobe Street, Melbourne.
- 1.73 "Vendor's Statement" means the statement made by the Vendor under section 32 of the Sale of Land Act 1962 (Vic), which the purchaser acknowledges having received prior to execution of this contract.
- 1.74 "Workspace" means an electronic workspace generated by the Electronic Lodgement Network (as defined under the ECN Law).

2 INTERPRETATION

In this Contract, unless the context otherwise requires:

- 2.1 A reference to:
 - 2.1.1 the singular includes the plural and vice versa;
 - 2.1.2 words that suggest one gender include other genders;
 - 2.1.3 a document or instrument, including this Contract, includes that document or instrument as novated, altered or replaced;
 - 2.1.4 a person includes any type of entity or body of persons whether or not it is incorporated or has a separate legal identity and any executor, administrator or successor in law of that person:
 - a party includes that party's substitutes and assigns provided that the substitution or assignment complies with this Contract and is effective under any applicable law;
 - 2.1.6 anything includes any part of it; and

- 2.1.7 a statute, code or other Law includes regulations and other instruments made under it and includes consolidations, amendments, re-enactments or replacements of any of them.
- 2.2 Where a word or expression is defined, other parts of speech and grammatical forms of that word or expression have a corresponding meaning.
- 2.3 All monetary amounts are in Australian dollars.
- 2.4 Headings and the provision of a table of contents are for convenience only and do not affect the interpretation of this Contract.
- 2.5 Any word or expression that is defined in the GST Law has the same meaning in this Contract.
- 2.6 Any reference to the *Estate Agents (Contracts) Regulations 2008* is a reference to those Regulations as in force prior to 11 August 2018.

3 GENERAL CONDITIONS DELETED OR AMENDED

- 3.1 General Conditions 5.1 (Transfer) and 10.3 (Settlement) are deleted and replaced with Special Condition 15.
- 3.2 General Condition 8 (Builder warranty insurance) is deleted.
- 3.3 General Conditions 12.2 and 12.3 (Stakeholding) are deleted and replaced with Special Condition 7.
- 3.4 General Condition 13 (GST) is deleted and replaced with Special Condition 18.
- 3.5 General Condition 14 (Loan) is deleted and replaced with Special Condition 9.
- 3.6 General Condition 15 (Adjustments) is deleted and replaced with Special Condition 22.
- 3.7 General Condition 16.2 (Time) is deleted and replaced with Special Condition 49.
- 3.8 General Condition 18 (Nominee) is deleted and replaced with Special Condition 5.
- 3.9 General Condition 20 (Guarantee) is deleted and replaced with Special Condition 4.
- 3.10 General Condition 21 (Notices) is deleted and replaced with Special Condition 24.
- 3.11 General Condition 22 (Inspection) is deleted and replaced with Special Condition 48.
- 3.12 General Condition 24 (Loss or damage before Settlement) is deleted and replaced with Special Condition 11.
- 3.13 General Conditions 25 (Breach) and 26 (Interest) are deleted and replaced with Special Condition 10.

3.14 General Condition 28.4(a) is amended to read as follows:

"an amount equal to 10% of the price is forfeited to the vendor as the vendor's absolute property."

4 **GUARANTEE**

4.1 Corporate purchaser

If the Purchaser is or includes a corporation or trustee or the Purchaser wishes to nominate another party to be the substitute or additional purchaser and that party is or includes a corporation or a trustee, the Purchaser must deliver to the Vendor the Guarantee:

- 4.1.1 at the same time as the Purchaser executes this Contract; or
- 4.1.2 at the same time as the Purchaser nominates another party to be the substitute or additional purchaser.

4.2 Exclusions

Special Condition 4.1 does not apply if the shares of the corporation are listed on the Australian Stock Exchange Ltd.

4.3 Execution of Guarantee

- 4.3.1 Where the Purchaser or a nominee of the Purchaser is or includes a corporation, the Guarantee must be executed by all of the directors of the Purchaser and of any nominee of the Purchaser.
- 4.3.2 Where the Purchaser is or includes a corporate trustee, the Guarantee must be executed by all directors of the corporate trustee and the principal beneficiaries of the trust.
- 4.3.3 Where the Purchaser is or includes a trustee, the Guarantee must be executed by the trustee and the principal beneficiaries of the trust.

4.4 Failure to provide Guarantee

If the Purchaser does not deliver the Guarantee as required by this Special Condition within the time set out in Special Condition 4.1, the Vendor may rescind this Contract and retain the Deposit and any Interest.

5 NOMINATION

5.1 **Nomination**

- 5.1.1 The Purchaser must not:
 - (a) nominate a substitute or additional purchaser; or
 - (b) assign this Contract or any right under it,

except as provided for in this Special Condition.

5.1.2 The Purchaser shall not be entitled to nominate a Foreign Interest unless that Foreign Interest has already obtained approval from FIRB to be bound by this Contract by nomination.

5.2 Timing and Process

The Purchaser may nominate a substitute or additional purchaser if the Purchaser, at the Purchaser's expense:

- 5.2.1 gives the Vendor notice in writing of the Purchaser's intention at least 10 days before the Due Date for Settlement;
- 5.2.2 complies with Special Conditions 4 and 5; and
- 5.2.3 documents and completes the nomination or substitution to the reasonable satisfaction of the Vendor.

5.3 **Disclosure and indemnity**

- 5.3.1 The original Purchaser and any substitute or additional purchaser must fully and truthfully disclose the details of the substitution to the State Revenue Office or other relevant Government Agency.
- 5.3.2 The original Purchaser remains personally liable for the due performance of all the Purchaser's obligations under this Contract.
- 5.3.3 The original Purchaser and any substitute or additional purchaser must indemnify hold harmless and keep indemnified the Vendor against any Loss or Claim that the Vendor, the Representatives of the Vendor or the Vendor's Lawyers pay, suffer, incur or are liable for as a result of any breach of this Special Condition.

5.4 Continuation of acts

The acts and omissions of the Vendor and the original Purchaser continue to bind the Vendor and the nominee respectively. The Vendor must treat the Deposit paid by the original Purchaser as Deposit money paid by the nominee.

6 ACKNOWLEDGMENTS BY PURCHASER

6.1 Sale of Land Act 1962 (Vic)

- 6.1.1 The Purchaser received a copy of the Vendor's Statement before signing the Contract.
- 6.1.2 The Purchaser acknowledges and agrees that a Due Diligence Checklist was made available to the Purchaser from the time the Land was offered for sale in the manner described in section 33B(6) of the Sale of Land Act 1962 (Vic).

6.2 Estate Agents Act 1980 (Vic)

- 6.2.1 The Purchaser received a copy of the Contract before paying any money or signing the Contract or any other document in relation to the Purchaser's purchase of the Property.
- 6.2.2 Neither the Vendor nor any person on behalf of the Vendor has made any promise to the Purchaser about obtaining a loan to defray some or all of the Price.

6.3 Vendor's legitimate commercial interests

The Purchaser acknowledges and agrees that all of the provisions of this Contract are reasonable and are necessary to protect the Vendor's legitimate commercial interest in providing the Vendor with sufficient flexibility in relation to design and construction changes and compliance with the requirements of any Government Agency.

7 DEPOSIT

7.1 Payment

The Purchaser must pay the Deposit to the Vendor's Lawyers to be held by the Vendor's Lawyers on trust as a stakeholder for the parties until the earlier of:

- 7.1.1 the Settlement Date; or
- 7.1.2 the release of the Deposit under the Sale of Land Act 1962 (Vic).

7.2 Investment

The Vendor and Purchaser authorise the Vendor's Lawyers to lodge the Deposit (at the option of the Vendor's Lawyers) either:

- 7.2.1 with a Bank as an unsecured deposit in the name of the Vendor's Lawyers in its capacity as stakeholder in a controlled money account authorised by the *Legal Profession Uniform Law* (Victoria); or
- 7.2.2 in the general trust account of the Vendor's Lawyers.

7.3 Entitlement to Deposit

The Interest is the absolute property of the Vendor unless the Purchaser becomes entitled to a refund of the Deposit. If the Purchaser becomes entitled to a refund of the Deposit, the Purchaser also becomes entitled to the Interest.

7.4 Giving effect to this Special Condition

The Vendor and Purchaser must do all things necessary, including providing the relevant tax file numbers, to enable the Vendor's Lawyers to do the following:

- 7.4.1 open the account specified in Special Condition 7.2.1; and
- 7.4.2 withdraw the Deposit and the Interest.

7.5 **Deposit release authorisation**

Where the Purchaser is deemed by section 27(7) of the Sale of Land Act 1962 to have given the deposit release authorisation referred to in section 27(1) of that Act, the Purchaser is also deemed to have accepted title in the absence of any prior express objection to title.

8 DEPOSIT BY BANK GUARANTEE OR DEPOSIT BOND

8.1 Payment by Bank Guarantee or Deposit Bond

The Deposit must be paid by the Purchaser in cash or by cheque drawn on an Australian Bank. However, if the Vendor agrees, payment of all or part of the Deposit may be secured by means of:

- 8.1.1 a Bank Guarantee; or
- 8.1.2 a Deposit Bond.

8.2 **Payment at Settlement**

If the Purchaser secures payment of the Deposit or any part of it by way of a Bank Guarantee or Deposit Bond in accordance with Special Condition 8.1, then, Settlement must take place on the basis that the Purchaser must pay to the Vendor 100% of the Price (less any amount of the Deposit paid in cash or by cheque) by way of cash or bank cheque in accordance with the terms of this Contract. Upon receipt of the cash or bank cheque at Settlement, the Vendor must return to the Purchaser the Bank Guarantee or Deposit Bond (as the case may be).

8.3 Term of Bank Guarantee or Deposit Bond

If the Purchaser secures payment of all or part of the Deposit by way of a Bank Guarantee or a Deposit Bond, the term of the Bank Guarantee or Deposit Bond must be for a period of at least 54 months from the Day of Sale.

8.4 Replacement Bank Guarantee or Deposit Bond

If the Vendor, in its absolute discretion, accepts a Deposit Bond or Bank Guarantee that has an expiry date which is less than 54 months from the Day of Sale, the Purchaser must deliver a replacement Deposit Bond or Bank Guarantee to the Vendor no later than 45 days before the expiry date.

8.5 **Insolvency of issuer**

Should an Insolvency Event occur in relation to the party who has issued the Deposit Bond or Bank Guarantee, the Purchaser must deliver a replacement Deposit Bond or Bank Guarantee to the Vendor within 7 days of the Vendor's request for such a replacement.

8.6 Purchaser's default

Subject to General Condition 27, if the Purchaser is in default under any provision of this Contract and does not remedy the default, then, the Vendor will be entitled to:

- 8.6.1 rescind this Contract; and
- 8.6.2 exercise its rights under the Bank Guarantee or Deposit Bond (as the case may be).

For the avoidance of doubt, the Vendor confirms that it may only exercise its rights under the Bank Guarantee or Deposit Bond if the Contract has been rescinded.

8.7 Compliance with Sale of Land Act 1962

The Vendor and Purchaser agree that the moneys paid out from the Bank Guarantee or Deposit Bond, including any replacement of that Bank Guarantee or Deposit Bond, are deemed to form all or part (as the case may be) of the cash Deposit under this Contract, and must be dealt with in accordance with the terms of this Contract and the Sale of Land Act 1962.

9 LOAN

9.1 Contract subject to loan approval

If the Particulars of Sale specify that this Contract is subject to a loan being approved, this Contract is subject to the Lender approving the loan on the security of the Property by the Approval Date or any later date allowed by the Vendor.

9.2 Loan not approved

The Purchaser may end the Contract if the loan is not approved by the Approval Date, but only if the Purchaser:

- 9.2.1 immediately applied for the loan; and
- 9.2.2 did everything reasonably required to obtain approval of the loan; and
- 9.2.3 serves written notice ending the Contract on the Vendor on or before the Approval Date or any later date allowed by the Vendor ("**Notice**"); and
- 9.2.4 attaches to the Notice written evidence from the Lender which:
 - (a) is dated and on the Lender's letterhead;
 - (b) identifies the Purchaser and the Property; and
 - (c) sets out the Loan Amount applied for and states that the loan has not been approved; and
- 9.2.5 is not in default under any other condition of this Contract when the Notice is given.

9.3 Refund of Deposit

All monies paid by the Purchaser must be immediately refunded to the Purchaser if the Contract is ended in accordance with this Special Condition.

10 DEFAULT

10.1 Costs on default

If the Purchaser breaches this Contract, without limiting any other rights or remedies the Vendor may have against the Purchaser, the Purchaser must pay or reimburse the Vendor on demand:

10.1.1 all costs, charges and expenses incurred, whether directly or indirectly, by the Vendor as a result of the breach, including any legal costs on a solicitor and client basis; and

10.1.2 any other money payable under this Contract.

10.2 Interest on default

If the Purchaser defaults in payment of any money due under this Contract, the Purchaser must pay to the Vendor Default Interest on the money overdue during the period of default without the need for any demand and without prejudice to any other rights of the Vendor.

10.3 **Insolvency**

- 10.3.1 If an Insolvency Event occurs in respect of the Purchaser, a Guarantor or a Related Body Corporate of the Purchaser, without limiting any other rights or remedies the Vendor may have against the Purchaser or the Guarantor, the Vendor may rescind this Contract and retain the Deposit and any Interest.
- 10.3.2 Any Insolvency Event in relation to the Vendor or a Related Body Corporate does not constitute a breach of this Contract.

11 CONDITION, RISK, IDENTITY AND USE OF PROPERTY

11.1 Condition

- 11.1.1 The Purchaser buys the Property in its condition on the Day of Sale.
- 11.1.2 The Purchaser carries the risk of loss or damage to the Property from the Day of Sale.
- 11.1.3 The Purchaser relied on its own enquiries about the nature, quality and condition of the Property (including any fill or the extent of any fill on the Property) in entering into this Contract.
- 11.1.4 If any buildings or improvements fail to comply with any applicable Law, this does not constitute a defect in the Vendor's title, or affect the validity of this Contract.

11.2 **No warranty**

- 11.2.1 The Vendor and the Representatives of the Vendor make no representation or warranty:
 - (a) that the Property as offered for sale is identical with that described in the Particulars of Sale;
 - (b) that the improvements are constructed on or inside the boundaries of the Land:
 - (c) that any improvements owned by third parties do not encroach onto the Land;
 - (d) that any boundary fences or walls are correctly located on the title boundaries of the Land:
 - (e) that the Property may be used for any particular purpose;
 - (f) that the Property complies with any applicable Laws;

- (g) as to any financial return or income derived or to be derived from the Property; and
- (h) as to the condition of the Property or their suitability or fitness for any particular purpose.
- 11.2.2 Except to the extent disclosed by the Vendor in the Vendor's Statement or this Contract, the Vendor makes no representation or warranty as to whether:
 - (a) any Contaminants are present or exist in, on or adjacent to the Property;
 - (b) any Contaminants have migrated from the Property;
 - (c) the previous use of the Property resulted in the presence on the Property of any Contaminant;
 - (d) to the extent that any Contaminant is present on the Property, it limits or affects the use or development of the Property; or
 - (e) that the Property complies with all Laws, including any Environmental Law and the requirements of any Government Agency in respect of any Contaminants.

11.3 Acknowledgment

The Purchaser buys the Property subject to:

- 11.3.1 any faults or defects;
- 11.3.2 any notices or orders disclosed in the Vendor's Statement or otherwise:
- any restrictions or conditions on their use or development imposed by any Law or Government Agency; and
- 11.3.4 any applicable Law.

11.4 Independent assessment

- 11.4.1 The Purchaser inspected and made an independent assessment of the following:
 - (a) the Property;
 - (b) the Contract and the Vendor's Statement;
 - (c) any applicable Law concerning this Contract;
 - (d) any Planning Controls or any Planning Permits affecting the Property; and
 - (e) any other agreement, contract, document, correspondence and other information available or provided to the Purchaser or any Representative of the Purchaser.

- 11.4.2 The Purchaser made an independent assessment of the financial implications of the matters referred to in Special Condition 11.4.1 and is satisfied with those matters. The Purchaser had regard to the Purchaser's particular circumstances in making this assessment. The Vendor is not aware of the Purchaser's particular circumstances.
- 11.4.3 The Purchaser obtained or had the opportunity to obtain independent legal and financial advice prior to signing the Contract.
- 11.4.4 The Purchaser warrants that the Purchaser entered into this Contract as a result of the Purchaser's own inspection and enquiries and subject to all Contaminants (if any) which may be on the Property.
- 11.4.5 The Purchaser has not relied on, and has not been induced to enter into this Contract by any representations or warranties made or purportedly made by the Vendor including those concerning the matters referred to in Special Condition 11.2.1 and 11.2.2.

11.5 **Assumption of risk**

The Purchaser assumes full liability and responsibility from the Day of Sale for the following:

- any Contaminants in, on or adjacent to the Property;
- 11.5.2 any Contaminants that have migrated from the Property; and
- 11.5.3 complying with all Laws, including any Environmental Law and the requirements of any Government Agency in respect of any Contaminants.

11.6 No reliance or inducement

The Purchaser has not relied on or been induced to enter into the Contract by any representations or warranties (whether express or implied) about the matters referred to in this Special Condition, including the following:

- 11.6.1 the fitness or suitability of the Property for any purpose;
- 11.6.2 any financial return or income derived or to be derived from the Property; or
- 11.6.3 the state of repair of the Property.

11.7 Release

The Purchaser releases the Vendor and the Representatives of the Vendor from any Loss or Claim that the Purchaser and the Representatives of the Purchaser directly or indirectly suffer, incur, pay or are liable for which results in any way from the existence of any Contaminant on or emanating from the Property including any actions based on injury to any person, corporation, property or segment of the environment.

11.8 **Indemnity**

The Purchaser must indemnify hold harmless and keep indemnified the Vendor and the Representatives of the Vendor against any Loss or Claim that the Vendor and the Representatives of the Vendor directly or indirectly suffer, incur, pay or

are liable for which results in any way from the existence of any Contaminant on or emanating from the Property including any actions based on injury to any person, corporation, property or segment of the environment.

11.9 **Draft contract**

The Purchaser acknowledges that this Contract may vary from any draft contract which may have been provided to the Purchaser before the Purchaser signed this Contract. The Purchaser confirms that the Purchaser is satisfied as to the contents of this Contract.

11.10 Planning permit requirements

The Purchaser acknowledges that the operation of the applicable planning scheme and overlays may require, among other things, a planning permit for the construction of a building or to carry out works. The Purchaser acknowledges having read and being satisfied as to the requirements of the relevant planning scheme, including all applicable overlays, and all other relevant legislation and regulations regarding the Purchaser's intended use of the Land.

11.11 No Claim

The Purchaser must not:

- 11.11.1 make any Claim or require the Vendor to take or refrain from taking any action because of any matter referred to in this Special Condition; or
- 11.11.2 require the Vendor to pay all or any part of the cost of making any alteration to the Property to ensure it is fit for any particular purpose, are free from defect or comply with any applicable Law.

12 FOREIGN INVESTMENT

12.1 Warranty

Unless the Purchaser has stated in the Particulars of Sale that the Purchaser is a Foreign Interest, the Purchaser warrants that the Purchaser has not breached the Takeovers Act by entering into this Contract.

12.2 Consequences

If the warranty in Special Condition 12.1 is untrue:

- the Vendor may rescind this Contract and retain the Deposit and any Interest; and
- the Purchaser must indemnify hold harmless and keep indemnified the Vendor against any Loss or Claim that the Vendor suffers, incurs or is liable for as a result of any breach of Special Condition 12.1.

13 FIRB APPROVAL

13.1 Condition subsequent

If the Purchaser:

- 13.1.1 has stated in the Particulars of Sale that the Purchaser is a Foreign Interest; and
- has not, as at the Day of Sale, procured approval from the Treasurer to permit the Purchaser to buy the Property,

then this Contract is subject to the condition subsequent that on or before 5.00pm on the FIRB Approval Date:

- 13.1.3 FIRB Approval is granted; or
- the Treasurer is no longer empowered to make an order or decision under the Takeovers Act concerning the acquisition of the Property.

13.2 **Application by Purchaser**

The Purchaser must:

- submit the FIRB Application and pay all applicable fees in connection with the FIRB Application within 7 days from the Day of Sale;
- produce evidence to the Vendor that the Purchaser has delivered the FIRB Application to the Treasurer within 7 days from the Day of Sale;
- promptly do all things required by the Treasurer or which, in the Vendor's opinion, are desirable to satisfy Special Condition 13.1;
- 13.2.4 not withdraw the FIRB Application or do anything which may jeopardise satisfaction of Special Condition 13.1; and
- 13.2.5 use its best endeavours to satisfy Special Condition 13.1 as soon as possible.

13.3 Vendor to be kept informed

The Purchaser must keep the Vendor informed of the progress of the FIRB Application and promptly deliver to the Vendor copies of:

- 13.3.1 the FIRB Application and all relevant documents;
- 13.3.2 all amendments or variations to the FIRB Application;
- 13.3.3 all communications received or transmitted by the Purchaser concerning the FIRB Application including, without limitation, written details of all verbal communications; and
- 13.3.4 all orders or decisions made by the Treasurer.

13.4 Vendor may communicate with Treasurer

The Vendor may communicate with the Treasurer about the FIRB Application and any order or decision of the Treasurer concerning it. The Purchaser must provide

the Vendor with all things required by the Vendor to enable the exercise of its rights under this Special Condition.

13.5 Failure of condition

If on or before the FIRB Approval Date the Treasurer:

- 13.5.1 makes an order prohibiting the Purchaser's acquisition of the Property;
- 13.5.2 makes a decision that the Treasurer objects to entry into this Contract by the Purchaser; or

extends the examination period for the FIRB Application beyond the FIRB Approval Date by issuing an interim order under section 68 of the Takeovers Act:

then the Purchaser may, within 4 days after the FIRB Approval Date, terminate this Contract by written notice to the Vendor. In that event, all moneys paid by the Purchaser under this Contract must be refunded to the Purchaser. If the Purchaser does not terminate this Contract within 4 days after the FIRB Approval Date, the Vendor may, at any time after the FIRB Approval Date, but before the Purchaser provides evidence that FIRB has granted its approval to the FIRB Application, terminate this Contract by notice in writing to the Purchaser. In that event, and subject always to Special Condition 13.1, all moneys paid by the Purchaser under this Contract must be refunded to the Purchaser.

13.6 Where conditional approval given

- 13.6.1 The Purchaser acknowledges that the Treasurer may grant approval to the FIRB Application subject to a condition to the effect that the Purchaser builds or causes a dwelling to be built and completed on the Property within specified time frames. The Purchaser confirms and agrees that such a condition is a condition which is satisfactory and acceptable to the Purchaser.
- 13.6.2 If the Treasurer makes a conditional order or approval with conditions that are satisfactory to the Purchaser, then the Purchaser must use its best endeavours to comply with the conditions.

13.7 **Breach by Purchaser**

For the avoidance of doubt, the parties confirm and agree that if:

- 13.7.1 the Purchaser breaches any part of Special Conditions 13.2 or 13.3; or
- due to any action or inaction by the Purchaser, the FIRB Application is not lodged within 7 days after the Day of Sale; or
- the circumstances described in Special Conditions 13.5.1 or 13.5.2 apply as a result of the Purchaser's action or inaction; or
- the Vendor would, for any reason whatsoever, be in breach of the Takeovers Act by entering into this Contract or by effecting Settlement:

then, the Vendor will be entitled to immediately terminate this Contract by notice in writing to the Purchaser. In that event, the Purchaser will not be entitled to a refund of the monies paid by the Purchaser, and such monies will instead be forfeited to the Vendor.

13.8 Provide evidence at Settlement

If this Contract is to proceed to Settlement, the Purchaser must, at or before Settlement, or within 3 days of the Vendor's demand, provide written evidence to the Vendor that FIRB Approval has been granted. If the Purchaser fails to comply with this Special Condition 13.8, the Purchaser is in default under this Contract.

13.9 **Indemnity**

The Purchaser indemnifies the Vendor against any Loss or Claim that the Vendor suffers, incurs or is liable for as a result of any breach of any provision of this Special Condition 13.

14 PURCHASER'S WARRANTIES CONCERNING FUNDS

14.1 Source of funds

The Purchaser represents and warrants that:

- 14.1.1 the Purchaser is not illegally transferring funds from the People's Republic of China ("**PRC**") to pay the Deposit;
- 14.1.2 at Settlement, the Purchaser is not and will not be illegally transferring funds from PRC to pay the balance of the Price; and
- 14.1.3 the Purchaser has access to sufficient funds in a location outside of the PRC to enable the Purchaser to pay the balance of the Price at Settlement.

14.2 Compliance with anti-money laundering sanctions and laws

The Purchaser represents and warrants that by entering into this Contract and the transactions contemplated by this Contract, the Purchaser is not in breach of:

- 14.2.1 any applicable laws in the PRC; and/or
- any other legal prohibitions on money laundering, trade control and sanctions, which are applicable to the performance of this Contract (including by virtue of the place of domicile or operations of the parties to this Contract and/or their respective Related Bodies Corporate).

15 SETTLEMENT AND TRANSFER

15.1 **Settlement**

- 15.1.1 The parties must effect Settlement on or before 3.00pm on the Due Date for Settlement at a time nominated by the Vendor.
- 15.1.2 If Settlement takes place on the Due Date for Settlement but at a time after 3.00pm, Settlement is deemed to have taken place on the next Business Day. The Purchaser is taken to have defaulted in payment

of the Price unless it is solely due to the default of the Vendor that Settlement takes place after 3.00pm on the Due Date for Settlement.

15.2 Transfer

The Purchaser must prepare the Transfer and deliver the Transfer to the Vendor's Lawyers at least 10 Business Days before the Due Date for Settlement. If the Purchaser fails to do so:

- the Vendor may elect not to effect Settlement until 10 Business Days after the date on which the Vendor's Lawyer receives the Transfer; and
- the Purchaser is taken to have defaulted in payment of the Balance of the Price and must, at Settlement, pay Default Interest under this Contract to the Vendor from the Due Date for Settlement until the Settlement Date.

15.3 Failed Settlement

Notwithstanding anything else contained in this Contract, the Purchaser must pay the Vendor's Lawyers (and the Vendor's mortgagee, where applicable) all costs occasioned by the failure to settle at the appointed time where such failure is caused by the Purchaser, or the Purchaser's lawyers or mortgagee, and where a settlement has to be rescheduled and takes place at a different time than that appointed. The Purchaser must pay these costs even though the Purchaser may not be deemed to be in default under this Contract.

16 CONFIDENTIALITY

16.1 No disclosure

The parties must ensure that this Contract and all the information exchanged between the parties in connection with this Contract whether before or after the Day of Sale is kept confidential to them and is not disclosed to any person except:

- 16.1.1 to the party's Lawyers, consultants or other persons if it is necessary to enable the parties to perform their obligations under the Contract; and
- to the extent required in connection with legal proceedings relating to the Contract; and
- 16.1.3 to the extent that the information is available for inspection on a public register other than as a result of a breach of confidence by either party; and
- 16.1.4 to the minimum extent required by Law or regulation of the Australian Stock Exchange Ltd or generally accepted accounting principles and practices; and
- 16.1.5 as provided for in this Contract; or
- 16.1.6 with the prior written consent of the other party.

16.2 Third parties

A party disclosing information under Special Condition 16.1 must use the party's reasonable endeavours to ensure that the person receiving the confidential information does not disclose the information except in the circumstances permitted under Special Condition 16.1.

16.3 Non merger

This Special Condition shall not merge upon Settlement and shall enure for the benefit of the Vendor and the Purchaser.

17 PURCHASER'S WARRANTIES

17.1 Warranties

The Purchaser represents and warrants that from the Day of Sale up to and including the Settlement Date:

- 17.1.1 if the Purchaser is a company, it is a company limited by shares under the Corporations Act;
- 17.1.2 this Contract constitutes binding obligations, enforceable against the Purchaser under its terms;
- 17.1.3 the Purchaser has full legal capacity and power to enter into and perform the Purchaser's obligations under this Contract;
- 17.1.4 all conditions and things required by any applicable Law to be done in order to enable the Purchaser to lawfully to enter into and perform the Purchaser's obligations under this Contract have been done;
- 17.1.5 the entry into and performance of this Contract does not or will not:
 - (a) contravene any applicable Law to which the Purchaser or any of the Purchaser's property is subject;
 - (b) contravene any approval, authorisation, consent or exemption required by any applicable Law;
 - (c) contravene any undertaking or instrument binding on the Purchaser or any of the Purchaser's property; or
 - (d) if the Purchaser is a company, contravene any provisions of the Purchaser's constitution..

17.2 Vendor's investigations

- 17.2.1 The Purchaser's Warranties will not be modified, discharged, extinguished or affected by any investigation made or information acquired by or on behalf of the Vendor.
- 17.2.2 The Purchaser's Warranties are continuing warranties and do not merge on Settlement but remain in full force and effect.

17.3 Reliance

The Purchaser acknowledges that the Vendor entered into this Contract in reliance on the Purchaser's Warranties.

17.4 Prompt disclosure of breach

The Purchaser must immediately disclose to the Vendor anything which may arise or become known to the Purchaser before Settlement that is a breach of or is inconsistent with any of the Purchaser's Warranties.

17.5 **Indemnity**

The Purchaser must indemnify hold harmless and keep indemnified the Vendor against any Loss or Claim that the Vendor suffers, incurs or is liable for as a result of any breach of this Special Condition.

18 **GST**

18.1 Price inclusive of GST

- 18.1.1 The Purchaser does not have to pay the Vendor any GST payable by the Vendor in respect of a taxable supply made under this Contract in addition to the Price unless the Particulars of Sale specify that the Price is "plus GST".
- 18.1.2 The Purchaser must however pay to the Vendor any GST payable by the Vendor solely as a result of any action taken or intended to be taken by the Purchaser after the Day of Sale, including a change of use

18.2 Margin scheme

The parties agree that:

- the Vendor will apply the margin scheme to the supply of the Land under this Contract for the purpose of calculating the Vendor's GST liability on the supply; and
- the Purchaser will not be entitled to claim any input tax credit for GST paid in respect of the Purchaser's acquisition of the Property as a result of the application of the margin scheme.

19 GST WITHHOLDING LEGISLATION

19.1 **GST Withholding**

- 19.1.1 The Purchaser must pay the GST Withholding Amount to the Commissioner from the balance of the price payable to the Vendor on Settlement.
- 19.1.2 The Vendor acknowledges and agrees that the Vendor will not be entitled to delay Settlement or refuse to complete if the Purchaser pays the GST Withholding Amount in accordance with this Special Condition 19.1.
- 19.1.3 The Vendor must give the GST Withholding Notice to the Purchaser at least five business days before Settlement and notify the

Purchaser whether the GST Withholding Amount must be paid by way of:

- (a) bank cheque in accordance with Special Condition 19.1.5;
- (b) immediately available funds in accordance with Special Condition 19.1.6; or
- (c) on-line conveyancing facility in accordance with Special Condition 19.1.7.
- 19.1.4 If Special Condition 19.1.1 applies then at least two business days before Settlement the Purchaser must provide to the Vendor:
 - (a) evidence of having lodged a Purchaser Withholding Notification Form with the Commissioner;
 - (b) the Purchaser's payment reference number; and
 - (c) either:
 - a copy of the GST Settlement Notification Form and evidence of the Commissioner having received the GST Settlement Notification Form; or
 - (2) the GST Settlement Notification Form, in which case the Purchaser:
 - (A) appoints the Vendor to act as the Purchaser's agent to lodge the GST Settlement Notification Form with the Commissioner, on the Purchaser's behalf; and
 - (B) must give to the Vendor all information reasonably requested by the Vendor for the completion of the GST Settlement Notification Form.
- 19.1.5 If the Vendor notifies the Purchaser that the GST Withholding Amount must be paid by bank cheque then:
 - (a) the Purchaser must at Settlement, give the Vendor a bank cheque drawn in favour of the Commissioner for the GST Withholding Amount.
 - (b) the bank cheque given to the Vendor by the Purchaser pursuant to Special Condition 19.1.5(a) must not be post-dated, stale or dishonoured on presentation; and
 - (c) the Vendor undertakes to give the bank cheque to the Commissioner, together with the reference details provided by the Purchaser under Special Condition 19.1.4.
- 19.1.6 If the Vendor notifies the Purchaser that the payment of the GST Withholding Amount must be made by immediately available funds, then on or before Settlement the Purchaser must give evidence to the Vendor of successful transmission of payment of the GST Withholding Amount to the Commissioner.

- 19.1.7 Special Conditions 19.1.5 and 19.1.6 do not apply where Settlement occurs electronically through Property Exchange Australia or other similar online conveyancing facility and the GST Withholding Amount is paid to the Commissioner through that facility.
- 19.1.8 If payment of the GST Withholding Amount does not occur in accordance with any of Special Conditions 19.1.5, 19.1.6 or 19.1.7 then the Vendor may delay settlement until the next business day after the day on which:
 - (a) payment of the GST Withholding Amount has occurred; or
 - (b) the Vendor receives the entire purchase price.

19.2 **Multiple Purchasers**

If the Property is purchased by more than one party, the parties are deemed to purchase the Property as joint tenants unless:

- 19.2.1 the Contract states that the parties purchase the Property as tenants in common and the shares of each of the tenants in common is specified in the Particulars of Sale; or
- 19.2.2 the Purchaser gives a notice to the Vendor in writing, and the notice:
 - (a) states that the Property is being purchased as tenants in common:
 - (b) sets out the shares of each of the tenants in common; and
 - (c) is given to the Vendor at least six Business Days before the Due Date for Settlement.

19.3 Purchaser buying Land in furtherance of enterprise

- 19.3.1 If the Purchaser indicates in the Particulars of Sale that the Purchaser:
 - (a) is "registered" within the meaning of the GST Act; and
 - (b) is acquiring the Property for a "creditable purpose" within the meaning of the GST Act,

then the Purchaser so warrants, and provided these Purchaser's warranties remain correct at Settlement, then Special Condition 19.1 does not apply.

19.3.2 The Vendor relies on the Purchaser's warranty contained in Special Condition 19.3.1 and consequently, notifies the Purchaser that the Purchaser is not required to withhold the GST Withholding Amount from the Price.

19.4 **Indemnity**

19.4.1 The Purchaser indemnifies the Vendor, against all Loss that may be incurred by the Vendor arising from or in connection with a breach by the Purchaser of any part of this Special Condition 19.

20 DUTY INDEMNITY

20.1 **No warranty**

The Vendor and the Representatives of the Vendor make no representation or warranty as to the amount of duty payable on the Contract, the Transfer and any related document including any instrument of nomination or assignment.

20.2 No reliance and payment

The Purchaser relied on its own enquiries about the amount of duty payable on the Contract, the Transfer and any related document including any instrument of nomination or assignment to enter into this Contract and the Purchaser must attend to payment of such duty.

20.3 **Indemnity**

The Purchaser must indemnify hold harmless and keep indemnified the Vendor against any Losses or Claims that the Vendor, the Representatives of the Vendor or the Vendor's Lawyers pay, suffer, incur or are liable for in relation to any duty payable on the Contract, the Transfer and any related document including any instrument of nomination or assignment.

21 VENDOR WARRANTIES

The warranties made by the Vendor in General Conditions 2.3 and 2.4 end at Settlement.

22 ADJUSTMENTS

22.1 Adjustments

- 22.1.1 Unless and until a separate assessment of rates and charges (other than land tax) is issued in respect of all the lots on the Plan, all adjustments between the parties will be made on the basis that each lot is liable to that proportion of any such rates, taxes or outgoings levied or assessed against all the land in the assessment which the area of each lot bears to the total area of all the land contained in the assessment.
- 22.1.2 Regardless of whether the Property is separately assessed for land tax by Settlement, land tax must be adjusted on a multiple holding (proportional tax) basis (whether or not the Development Land is the only land owned by the Vendor).

22.2 **Dates for adjustment**

- 22.2.1 All rates and land tax will be apportioned between the parties as at the date of payment of the Initial Deposit, and will be adjusted as paid at Settlement.
- 22.2.2 Any rent and other income received by the Vendor in respect of the Property must be apportioned between the parties on the Settlement Date and any adjustments paid and received as appropriate.

22.3 No withholding of monies

No monies will be withheld from the Vendor from the purchase monies payable under this Contract on account of any rates or land tax which may be or may after the date of payment of the Initial Deposit become charges on the Land.

22.4 Vendor to pay land tax and rates

The Vendor agrees to pay any rates and land tax which the Vendor is liable to pay when it is assessed and due for payment. The Vendor indemnifies and keeps the Purchaser indemnified in respect of payment of any rates or state land tax. This indemnity is a continuing indemnity and will not merge upon a transfer of the Property.

22.5 **Supplementary assessment**

If a supplementary assessment of any rates, taxes, charges or other outgoings is assessed, levied or charged in respect of the Property after the date of the Plan is registered by the Registrar of Titles, no adjustment will be made and the Purchaser is solely responsible for payment of any such supplementary amount, levy or charge.

22.6 Statement of adjustments

- 22.6.1 The Vendor reserves the right to prepare the statement of adjustments for the purposes of Special Condition 22.1 and 22.2 ("Statement of Adjustments"). If the Vendor does prepare the Statement of Adjustments, the Vendor will forward the Statement of Adjustments to the Purchaser or the Purchaser's lawyers at least 2 Business Days before the Settlement Date.
- 22.6.2 If the Purchaser or the Purchaser's lawyer does not object to the Statement of Adjustments within 24 hours after receipt of the Statement of Adjustments, the Purchaser is deemed to have accepted the Statement of Adjustments and the Purchaser must complete Settlement on the Due Date for Settlement on the Statement of Adjustments.

23 ADDITIONAL LAND TAX LIABILITY

23.1 Failure to settle

The Purchaser acknowledges and agrees that:

- 23.1.1 if the Purchaser is in breach of this Contract by not completing this Contract on the Due Date for Settlement; and
- if as a result of the Purchaser's breach, completion of this Contract takes place on a date that is after 31 December in the year that completion of this Contract is due to take place ("Settlement Year"); then
- 23.1.3 the Purchaser's breach will result in an increase in the amount of the Vendor's land tax assessment for the year following the Settlement Year as a result of the Property continuing to be included in the Vendor's total landholdings in Victoria; and

the additional tax which the Vendor will incur in accordance with this Special Condition ("Extra Land Tax") is a reasonably foreseeable loss incurred by the Vendor as a result of the Purchaser's breach in respect of which the Vendor is entitled to compensation from the Purchaser.

23.2 Payment of Extra Land Tax

- 23.2.1 If Special Condition 23.1 applies, then, the Purchaser must in addition to the balance of the Price payable to the Vendor under this Contract pay to the Vendor on account of the Extra Land Tax, an amount equal to 5% of the Price of the Property ("Amount Paid").
- 23.2.2 The parties agree that if the Extra Land Tax as assessed by the Commissioner of State Revenue is:
 - (a) less than the Amount Paid, the Vendor must refund the difference to the Purchaser; or
 - (b) more than the Amount Paid, the Purchaser must pay the difference to the Vendor within 7 days of being served with a written demand for such payment.

24 NOTICES

24.1 Purchaser's obligations

The Purchaser is responsible for any notice, order, demand or levy imposing liability on the Property that is issued or made on or after the Day of Sale that does not relate to periodic outgoings.

24.2 Compliance with notices

The Purchaser may, with the Vendor's consent, enter the Property to comply with its responsibilities in Special Condition 24.1, where action is required before Settlement.

25 FENCING

25.1 Purchaser's contribution

The Purchaser agrees that if from the Day of Sale to the Settlement Date the Vendor is obligated to contribute towards the cost of constructing any fence on the boundaries of the Property, the Purchaser must on or before the Settlement Date reimburse the Vendor for any such costs.

25.2 Vendor's contribution

While the Vendor is the owner of any land adjoining the Property, the parties agree that the Vendor's contribution towards the cost of constructing any dividing fence shall be \$1.00.

25.3 Further sale by Purchaser

If the Purchaser enters into any contract for the sale of the Land, the Purchaser must include in the contract of sale the following special condition:

"In this condition, 'Landowner' means Frontlink Pty Ltd.

While the Landowner owns any land adjoining the property, the Purchaser agrees that the Landowner's contribution towards the cost of constructing any dividing fence shall be \$1.00."

and the Purchaser agrees to indemnify the Vendor against all costs, losses, charges and expenses incurred by the Vendor as a result of any claim for fencing contribution brought against the Vendor by the second purchaser.

25.4 Vendor's obligation - fences

The Purchaser acknowledges that the Vendor, at the Vendor's own cost will install a feature fence along the west boundary of lot 1401 and the northeast boundary of lot 1433. It is proposed that such fence will be approximately 1.95 metres in height, and the fence will be constructed from such material as is required by the Vendor. The Purchaser must not make any Claim or delay Settlement if such fences are not installed prior to the Settlement Date, nor in relation to fencing materials, and must allow reasonable access to the Vendor or the Vendor's Representative for the purpose of construction of the fences.

25.5 Fence maintenance and substitution

The Purchaser must not remove or in any way damage any part of any fence built or located on or within the Property. The Purchaser must maintain all such fences and must not allow those fences to fall into a state of neglect or disrepair at any time. If any of those fences have to be replaced, the replacement fence must be constructed to the same specifications as the fence being replaced.

25.6 Non merger

This Special Condition shall not merge upon Settlement and shall ensure for the benefit of the Vendor.

26 FILLED LAND

26.1 Fill in Land

The Purchaser acknowledges that:

- 26.1.1 the Purchaser was informed before signing this Contract that fill has been or may be placed on the Land;
- the Purchaser was advised that the fill on or to be placed on the Land (and which is known to the Vendor) is as shown on the Finished Surface Levels Plan. However, the Vendor makes no representation as to the precise nature and extent of the fill; and
- the Vendor makes no representation as to the nature and extent of any fill which may have existed on the Land before the Land was purchased or filled by the Vendor.

26.2 **No Claim by Purchaser**

The Purchaser must not make any Claim because the Land has been filled or because the precise nature and extent of the filling is not substantially in accordance with that disclosed in the Finished Surface Levels Plan, or by reason of any matter arising out of or in connection with any part of this Special Condition.

27 UNREGISTERED PLAN

27.1 Statement to Purchaser under section 10F of the Sale of Land Act 1962 (Vic)

The Purchaser acknowledges that:

- 27.1.1 the Vendor is required to give the Purchaser notice of the proposed rescission of the Contract under this Special Condition;
- 27.1.2 the Purchaser has the right to consent to the proposed rescission of the Contract but is not obliged to consent;
- 27.1.3 the Vendor has the right to apply to the Supreme Court for an order permitting the Vendor to rescind the Contract; and
- 27.1.4 the Supreme Court may make an order permitting the rescission of the Contract if it is satisfied that making the order is just and equitable in all the circumstances.

27.2 Registration of Plan

- 27.2.1 Settlement is conditional upon the Plan being registered by the Registrar of Titles under the provisions of the *Subdivision Act 1988* within 36 months from the Day of Sale.
- 27.2.2 The Vendor will use all reasonable endeavours to cause the Plan to be registered, provided that the Purchaser must at the Purchaser's expense provide all necessary consents of the Purchaser to enable registration of the Plan.
- 27.2.3 The Vendor reserves the right to make whatever alterations to the Plan as may be required to enable certification and registration of the Plan. The Purchaser must not make any objection or requisition or claim any compensation in respect of any excess or deficiency whether in area, boundaries, measurements, occupation or otherwise on the basis that the Plan as registered by the Registrar of Titles does not agree in measurement or otherwise with the copy of the Plan attached to the Vendor's Statement or the land as inspected by the Purchaser.
- 27.2.4 If the Plan is not registered by the Registrar of Titles within 36 months after the Day of Sale, then at any time after the expiration of the period of 36 months but before the Plan is registered:
 - (a) the Purchaser may avoid this Contract by notice in writing to the Vendor; or
 - (b) subject to Special Condition 27.1, the Vendor may give the Purchaser at least 28 days' written notice that it proposes to rescind the Contract on a particular date. The written notice must state:
 - (1) the reason why the Vendor is proposing to rescind the Contract:
 - (2) the reason for the delay in the registration of the Plan; and

(3) that the Purchaser is not obliged to consent to the proposed rescission.

If the Purchaser consents in writing to the proposed rescission, then the Contract is rescinded on the proposed rescission date referred to in the Vendor's notice.

27.2.5 The Deposit must be immediately refunded to the Purchaser if the Contract is ended pursuant to Special Condition 27.2.4, but the Purchaser is not entitled to any compensation from the Vendor in respect of any costs fees or other expenses incurred by the Purchaser in relation to or arising out of this Contract.

27.3 **Deposit**

Notwithstanding Special Condition 7:

- 27.3.1 the Deposit and all other money payable by the Purchaser under this Contract must be paid to the Vendor's Lawyers to be held by them on trust for the Purchaser until registration of the Plan;
- 27.3.2 the Vendor's Lawyers are irrevocably directed by the parties to either (at the option of the Vendor's Lawyers):
 - (a) lodge the Deposit (including any rollovers of the Deposit) with the Bank as an unsecured deposit in the name of the Vendor's Lawyers in a controlled money account authorised by the Legal Profession Uniform Law (Victoria); or
 - (b) lodge the Deposit in the general trust account of the Vendor's Lawyers; and
- 27.3.3 any Interest accruing on the Deposit and other money, if lodged in a controlled money account, must be paid to the party entitled to receive the Deposit and other money under the provisions of this Contract.

27.4 No caveat or priority notice

- 27.4.1 Until the Plan has been registered and volume and folio references allocated for the Property, the Purchaser must not lodge, permit or cause to be lodged in the Office of Titles any caveat or priority notice on behalf of the Purchaser in respect of the Purchaser's interest in the Property. If the Purchaser breaches this Special Condition 27.4.1, the Vendor is deemed to have been appointed the Purchaser's attorney for the purpose of signing all forms necessary to cause a withdrawal of the caveat or priority notice lodged by the Purchaser.
- 27.4.2 The Purchaser agrees to indemnify and keep indemnified the Vendor from and against all loss and damage which the Vendor may suffer or incur in consequence of any breach by the Purchaser of this Special Condition 27.4.

27.5 Final Plan

27.5.1 Section 10(1) of the *Sale of Land Act 1962* does not apply in respect of the final location of any easement shown on the Plan and subject

to the provisions of that Act the Vendor may vary the final location of any easement shown on the Plan.

- 27.5.2 Without limiting the generality of any other provision of this Contract, the Purchaser must accept as identical with the Land described in the Particulars of Sale:
 - (a) the lot bearing the same number on the Plan when registered as the number set out in the Particulars of Sale; or
 - (b) if the lot is at any time before registration renumbered, the lot on the Plan as registered which occupies the same or approximately the same position on the Plan as the lot described in the Particulars of Sale:

and the Purchaser must not make any Claim in respect of any of the matters referred to in this Special Condition 27.5.

27.6 Works affecting surface levels

- 27.6.1 The Purchaser acknowledges that:
 - (a) as at the Day of Sale, any works affecting the natural surface level of the Property or any land abutting the Property ("Surface Works"), and which have been carried out or which are proposed to be carried out by the Vendor are set out in the Finished Surface Levels Plan.
 - (b) if for any reason, the Vendor decides or is required to alter any part of the Surface Works, the Vendor will be entitled to provide the Purchaser with a new plan showing the altered Surface Works ("New Finished Surface Levels Plan").
- 27.6.2 The Purchaser must not make any Claim by reason of anything in the New Finished Surface Levels Plan.

28 PERSONAL INFORMATION

28.1 **Privacy Act**

- 28.1.1 The Purchaser consents to:
 - (a) the collection of personal information;
 - (b) the use and disclosure by the Vendor of Personal Information for the purposes of enabling the Vendor to comply with its obligations under, associated with and arising in connection with this Contract, including any obligations to any third parties, such as the Vendor's financiers;
 - (c) the disclosure to, and use by, third party vendors and service providers engaged by the Vendor of the Personal Information for the purpose of:
 - (1) enabling the Vendor to comply with and fulfil its obligations under or arising under or in connection with this Contract; and

- (2) procuring the provision to the Purchaser of products and services contemplated by this Contract;
- (d) the use and disclosure by the Vendor of Personal Information for the purposes of:
 - (1) enabling the Vendor to enforce its rights under this Contract;
 - (2) the purchase, development and sale of land;
 - (3) the proposed sale of an interest in the Vendor's business including the sale of any part of the Development Land;
 - (4) raising finance;
 - (5) internal reporting;
 - (6) reporting to any related body corporate, financier or adviser of the Vendor; and
 - (7) any use specified in any privacy statement.
- 28.1.2 The Purchaser acknowledges that the Personal Information is held by the Vendor subject to the requirements of the *Privacy Act 1988* (Cth) and accordingly the Purchaser may request access to Personal Information at any time; and
- 28.1.3 The Purchaser acknowledges that the Purchaser may request that Personal Information be corrected and should do so by contacting the privacy officer of the Vendor.

28.2 Purchaser's identity requirements

- 28.2.1 The Purchaser acknowledges that it is required to complete the Identification Requirements of the Particulars of Sale and provide the identification referred to in the Particulars of Sale when the Purchaser signs this Contract.
- 28.2.2 If the Purchaser has not complied with the requirements of Special Condition 28.2.1, then it must do so within 7 days of the Day of Sale. The Vendor need not make any request of the Purchaser for this information.
- 28.2.3 The Purchaser will be in breach of this Contract if the Purchaser fails to comply with Special Condition 28.2.2.

29 PURCHASER AS TRUSTEE

If the Purchaser is buying the Property as trustee under a trust ("**Trust**") then the Purchaser:

- 29.1 must not do anything to prejudice any right of indemnity the Purchaser may have under the Trust;
- 29.2 warrants that the Purchaser has power under the Trust to enter into this Contract;
- 29.3 is personally liable under the Contract;

- 29.4 warrants that the Purchaser has a right of indemnity under the Trust;
- 29.5 must not allow the variation of the Trust or the advance or distribution of capital of the Trust or resettlement of any property belonging to the Trust; and
- 29.6 must deliver the Guarantee in accordance with Special Condition 4.

30 PLANNING CONTROLS

30.1 Purchaser's acknowledgment

The Purchaser buys subject to and agrees to be bound by the conditions of any precinct structure plan in respect of the Development Land and any Planning Permit, and all agreements that are made between the Vendor and relevant authorities, and shall make no Claim in respect of, or act contrary to any matter contained in the precinct structure plan, the Planning Permit and/or such agreements.

30.2 No objection

The Purchaser agrees that the Purchaser shall not make any objection to the relevant authorities or to the Vendor in relation to any application for any planning permit made in respect of the Development Land, whether such application is made before or after the day of sale.

31 SECTION 173 AGREEMENTS

The Purchaser acknowledges and agrees that:

- 31.1 the Council may require the Vendor to enter into one or more Section 173
 Agreement that affect the Property and in relation to each such Section 173
 Agreement, the Purchaser:
 - 31.1.1 irrevocably authorises the Vendor to negotiate the terms of that Section 173 Agreement; and
 - 31.1.2 must not make any Claim in relation to any act, matter or thing contained in or required by such a Section 173 Agreement or require the recording of the Section 173 Agreement to be cancelled from the folio of the Register for the Property; and
 - if any Section 173 Agreement has not been recorded on the folio of the Register which relates to the Property or to the parent title to the Property, must promptly do all things necessary to enable such Section 173 Agreement to be so recorded when requested in writing to do so by the Vendor or the Vendor's Lawyers, including executing any consents, orders or further agreement;
- 31.2 any Section 173 Agreement which has been entered into in accordance with this Special Condition will not constitute a defect in the title to the Property;
- 31.3 for the avoidance of doubt, the Purchaser specifically acknowledges that one of the Section 173 Agreements to be lodged on the title to the Property will require that a community infrastructure levy in an amount to be determined by Council from time to time will be payable by the Purchaser to Council prior to the issue of a building permit for the Property; and

31.4 the Property is subject to Section 173 Agreements with Council, copies of which are attached to the Vendor's Statement and which are lodged in dealing numbers AR380745D and AU144110T at the Titles Office. The Purchaser purchases the Property with full knowledge of the contents of the agreements and shall not make any Claim in respect of the agreements.

32 GAIC

32.1 Parent title and GAIC

The purchaser acknowledges that the parent title to the Land is encumbered by a notice under the GAIC Law.

32.2 Vendor to pay any GAIC

The Vendor confirms that the Vendor:

- 32.2.1 is liable to pay any GAIC applicable to the Land;
- 32.2.2 will pay the GAIC as and when the liability to pay falls due; and
- 32.2.3 will ensure that the notice under the GAIC Law is or can be removed from the Land before or at Settlement.

33 DESIGN AND SITING GUIDELINES

33.1 Compliance

The Purchaser must comply with the Restrictions, and the Design and Siting Guidelines. The Purchaser acknowledges that:

- 33.1.1 under the Design and Siting Guidelines, the Purchaser must submit the Purchaser's building plans to the Vendor for approval and endorsement before the Purchaser commences construction of any building works on the Land:
- the Vendor's approval to the Purchaser's building plans does not constitute a warranty or representation that the requirements of the Design and Siting Guidelines, the Restrictions, or any requirement under any Law have been satisfied.

33.2 Discrepancies

If there are any discrepancies between the Restrictions, these Special Conditions and the Design and Siting Guidelines then they will be ranked in priority as follows:

- 33.2.1 first, the Restrictions;
- 33.2.2 second, these Special Conditions; and
- 33.2.3 third, the Design and Siting Guidelines.

33.3 No Sale by Purchaser

33.3.1 The Purchaser acknowledges that the Property has been sold to the Purchaser for the sole purpose of the Purchaser building a dwelling house on the Property. The Purchaser must not, without the written

consent of the Developer, sell, agree to sell, advertise for sale, offer or transfer the Property until a dwelling house has been erected on the Property. If consent by the Developer is given, the Purchaser must comply with all conditions set by the Developer in relation to the sale or transfer.

33.3.2 The Purchaser acknowledges that the Developer's standard conditions of consent require the Purchaser's contract of sale ("Re-sale Contract") to include special conditions requiring the sub-purchaser to enter into a deed with the Vendor and the Developer ("Re-sale Deed"), the effect of which is to require the sub-purchaser to comply with the provisions of this Contract relating to fencing, construction of the dwelling-house and compliance with the Design and Siting Guidelines, and which contains conditions in the same form as Special Conditions 33.1, 33.2 and 33.3. In addition, the text of the Re-sale Deed must be attached to the Re-sale Contract.

33.4 Vendor's right to rectify

If the Purchaser is in breach of the Purchaser's obligations under this Special Condition, or fails to comply with the Design and Siting Guidelines or the Restrictions, then the Vendor may:

- 33.4.1 enter the Property;
- 33.4.2 complete all works and supply whatever materials as are necessary to complete compliance with the Design and Siting Guidelines or the Restrictions; and
- 33.4.3 recover the cost of the works and materials from the Purchaser or later owner of the Property plus interest at the rate of 15% per annum.

33.5 Charge on Land

The Land will be charged with payment of monies due to the Vendor under this Special Condition and this charge will constitute an equitable interest in the Property in favour of the Vendor which gives the Vendor the right to lodge a caveat on the title to the Land.

33.6 Waiver or amendment by Vendor

The Purchaser acknowledges that the Vendor may, at the Vendor's absolute discretion waive, or vary any part of the Design and Siting Guidelines for any property within the Development Land. The Purchaser must not make any Claim by reason of any such waiver or variation.

34 AMENDMENTS TO RESTRICTIONS

34.1 Restrictions binding

The Purchaser covenants and agrees with the Vendor to be bound by the Restrictions from the Day of Sale.

34.2 Amendments to procure registration of Plan

The Purchaser acknowledges that the Plan may not have been certified and that:

- 34.2.1 the Vendor may at the Vendor's absolute discretion, waive, or vary any part of the Restrictions;
- 34.2.2 in order to procure the Plan to be certified or registered, the Restrictions may be amended or deleted by the Vendor, the Council, the Registrar of Titles, or any referral authority; and
- 34.2.3 restrictions similar to or other than the Restrictions may be created in any manner whatsoever in order to affect the Land.

34.3 **Notification by Vendor**

If Special Condition 34.2 applies, the Vendor must notify the Purchaser of any change to be made to the Plan or Restrictions. The Purchaser confirms that it has not relied upon the Plan or the Restrictions as being in their respective final forms.

34.4 No claim by Purchaser

The Purchaser must not make any Claim by reason of any matter arising out of or in connection with any part of this Special Condition.

35 REPLACEMENT RESTRICTIVE COVENANT

35.1 Restriction converted to Replacement Restrictive Covenant

The Purchaser agrees that if:

- any restriction shown on the Plan is or is to be removed ("**Deleted Restriction**"), and
- 35.1.2 the Vendor notifies the Purchaser in writing that it requires a restrictive covenant containing the same or substantially the same rights and obligations as the Deleted Restriction to be created in the Transfer, a memorandum of common provisions or any other similar procedure permitted by the Office of Titles;

then:

- 35.1.3 the Purchaser is bound by the provisions of the Replacement Restrictive Covenant from the day upon which the Purchaser receives the notice issued by the Vendor in accordance with Special Condition 35.1.2; and
- 35.1.4 if applicable, the Transfer must incorporate the Replacement Restrictive Covenant.

35.2 **Right to modify**

Notwithstanding Special Condition 35.1, the Vendor reserves the right to modify the terms of the Restrictions as are appropriate for the Replacement Restrictive Covenant, and to modify the terms further if such modification is required to cause the Replacement Restrictive Covenant to comply with any decision or requirement of any relevant Government Agency. The Purchaser must comply with the Replacement Restrictive Covenants as modified.

35.3 **No Claim by Purchaser**

The Purchaser must not make any Claim against the Vendor as a result of or in respect of any matters set out in this Special Condition 35.

36 BUILDING PERMIT

When the Purchaser applies for a building permit, the Purchaser must:

- 36.1 notify the building surveyor or Council in writing of the Restrictions and the provisions of the Design and Siting Guidelines; and
- 36.2 ensure that the Restrictions and Design and Siting Guidelines are complied with at all times.

37 MEDIUM DENSITY SITES/MULTI DWELLING LOTS

37.1 Purchaser's acknowledgment

The Purchaser acknowledges that some areas within the Development Land may be developed as medium density sites including attached and detached dwellings, each of which shall not be more than 3 storeys.

37.2 No objection by Purchaser

The Purchaser must:

- 37.2.1 not to make any objection to any authority or person or in any way attempt to hinder or obstruct or delay progress of the developments referred to in Special Condition 37.1; and
- 37.2.2 to ensure that a special condition in the same form or to the same effect as this Special Condition appears in any future contract for the sale of the Land.

38 SIGNAGE

38.1 No signage permitted

Subject to Special Condition 38.2, the Purchaser agrees that they shall not, except with the written consent of the Vendor, erect or permit to be erected on the Land or any part of the Land or any building erected on the Land any advertisement boarding, sign or similar structure or allow the Land or any building erected on the Land to be used for the display of any advertisement sign or notice.

38.2 Exception

Special Condition 38.1 shall not apply to the erection of signage advertising the Land for sale after the expiration of 5 years from the registration of the Plan, or the completion of a dwelling on the Land, whichever occurs first.

39 ENTRY FEATURE

39.1 Construction of Entry Feature

The Purchaser acknowledges that the Vendor may, at its own expense and in its absolute discretion, construct an entry feature, wall, feature fence or other structure ("Entry Feature") on the Development Land, and that such Entry Feature may be removed when development of the Development Land has been completed. The Purchaser agrees to make no objection to any authority or person or in any way attempt to hinder, delay or prevent the construction or removal of any Entry Feature constructed on the Development Land by the Vendor.

39.2 Resale by Purchaser

The Purchaser agrees to ensure that a special condition in the same form as this Special Condition appears in any future contract for the sale of the Land.

39.3 **No Claim by Purchaser**

The Purchaser shall not make any Claim as a result of or in respect of the installation or removal, or the failure to install or remove, the Entry Feature.

40 CONCEPT PLAN

40.1 Concept Plan subject to change

The Purchaser acknowledges that the Purchaser was informed before executing this Contract that the Concept Plan is a preliminary concept plan only and may be subject to change.

40.2 **No representation**

The Vendor does not make any representation that the Development Land will be developed in accordance with the Concept Plan.

40.3 Plan takes precedence

The Purchaser acknowledges that if there is any inconsistency between the Plan and the Concept Plan, the Plan prevails and overrides the Concept Plan to the extent of any inconsistency.

40.4 No Claim by Purchaser

The Purchaser must not make any Claim due to development of the Development Land being in any manner different to any version of the Concept Plan.

41 RECYCLED WATER

41.1 Infrastructure

The Purchaser acknowledges that the Vendor shall install the infrastructure required by South East Water Limited on the Land to ensure that the Land is able to be connected to the Class A recycled water in the event that Class A recycled water is made available to the Land by South East Water Limited in the future.

41.2 Connection

The Purchaser acknowledges that South East Water Limited have advised the Vendor that they may make Class A recycled water available to the Land, and other land within the Development Land on certain conditions, and that if they do so, the Purchaser shall be required to connect such recycled water to the Land. The Purchaser further acknowledges that fees shall be payable to South East Water Limited by the Purchaser for such connection, and that the uses to which the recycled water may be put may be limited.

41.3 **Usage**

The Purchaser also acknowledges that the Purchaser may be required to use the Class A recycled water for certain purposes, such as flushing of toilets, and may be required to install an external recycled water tap at the front and back of a residence built on the Land at the Purchaser's cost.

41.4 No Claim

The Purchaser further acknowledges that the Vendor makes no warranties as to the availability or quality of the Class A recycled water, or any representations regarding the terms under which South East Water Limited may make recycled water available. The Purchaser shall not make any Claim as a result of or in respect of the availability or otherwise of Class A recycled water, or the terms and conditions imposed by South East Water Limited.

42 VENDOR'S RIGHT TO MAINTAIN

The Vendor shall have the right to enter onto the Land at any time after Settlement to attend to maintenance of the yard of the Land in order to maintain a neat and tidy presentation of the Development Land. If the Vendor chooses to do so, the Purchaser must reimburse the Vendor for the reasonable costs of doing so within 7 days of written request.

43 UTILITY SERVICES

43.1 Purchaser's acknowledgement

The Purchaser acknowledges that the Vendor has no control over the siting or location of service pits, service markers, man-holes, telephone or electricity poles, bus stops, or other such infrastructure required for utility services.

43.2 No claim by Purchaser

The Purchaser must not make any Claim in respect of any matter set out in this Special Condition.

43.3 **Connection charges**

If there is any cost or fee to connect services to the Property, that cost or fee must be paid by the Purchaser.

44 ELECTRICAL SUBSTATIONS

The Purchaser acknowledges the location of reserves for the purpose of electrical substations as shown on the Concept Plan, and that the position of such substations may have changed, and may change in the future. The Purchaser shall not make any Claim a result of any such reserve shown on the Concept Plan or the Plan, or the position of any

such reserve within the Development Land despite the fact that such reserves may be in different positions than shown on marketing material and earlier versions of the Plan.

45 FIBRE OPTIC INSTALLATION

The Purchaser acknowledges that the Vendor shall be installing a fibre optic network within all of the Development Land that OptiComm Co. Pty Ltd is the Vendor's fibre optic network provider of choice ("Provider"), and that specific wiring, conduits and other works may be required to take advantage of and use the network on the Land. The Purchaser further acknowledges that such conduits, works and wiring may be required to be constructed early in the construction of any home on the Land and agrees that they shall advise their builder of the fibre optic network and the Provider as soon as possible so that it may be taken into account in the design of the home. The Purchaser shall not make any Claim as a result of or in connection with of the fibre optic network.

46 ACKNOWLEDGEMENT REGARDING STREET NAMES

46.1 Street names subject to change

The Purchaser acknowledges and agrees that the proposed street names shown on the Plan may be changed by the Vendor, and are subject to Council approval.

46.2 **No Claim by Purchaser**

The Purchaser shall not make any Claim in the event that the proposed street names shown on the Plan change prior to the Settlement Date.

47 BUSHFIRE PRONE AREAS

The Purchaser acknowledges, confirms and agrees that:

- 47.1 the Vendor has attached to the Vendor's Statement a Bushfire Prone Area Property Report from the relevant authority, noting whether or not the Property is in a designated bushfire prone area ("**Report**");
- 47.2 regardless of the content of the Report, pursuant to section 192A Building Act 1993, the Minister for Planning ("Minister") may, from time to time, determine that areas which are subject, or which are likely to be subject, to bushfires are bushfire prone areas; and
- 47.3 regardless of the content of the Report, the Minister may, after the date of the Report, make a determination which changes the status of the Property so that the Property is:
 - 47.3.1 included in a designated bushfire prone area;
 - 47.3.2 included in a designated bushfire prone area and included in a Bushfire Development Overlay; or
 - 47.3.3 no longer in a designated bushfire prone area.

The Purchaser must not make any Claim in respect of any matter contained in this Special Condition.

48 INSPECTION

The Purchaser or the Purchaser's authorised representative may inspect the Property at any reasonable time during the 7 days preceding the Due Date for Settlement, by giving the Vendor at least 24 hours prior written notice.

49 TIME

Time is extended to the next Business Day, if the time for performing any action falls on a day other than a Business Day.

50 SALES MATERIAL

50.1 General development concept

The Purchaser acknowledges that any Sales Material provided to the Purchaser indicate a general development concept only, and may be subject to change.

50.2 No representation by Vendor

The Vendor does not make any representation that the Development Land will be developed in accordance with the concept shown in the Sales Material.

50.3 Inconsistency between Plan and Sales Material

The Purchaser acknowledges that in the event of an inconsistency between the Plan and the Sales Material, the Plan prevails and overrides the contents of the Sales Material.

50.4 **No Claim by Purchaser**

The Purchaser must not make any Claim if the development of the Development Land is in any manner different to the concept shown in the Sales Material.

51 ACKNOWLEDGEMENT REGARDING SCHOOL SITE

The Purchaser specifically acknowledges that the Vendor is negotiating with authorities in relation to the development of a secondary school within the Development Land, but makes no representation or warranty that a school will be constructed within the Development Land, or when a school may be constructed. The Purchaser shall not make any Claim if no school is constructed within the Development Land.

52 OPEN SPACE

The Purchaser acknowledges that the Council has advised the Vendor that it agrees to take ownership of the active open space shown on the Concept Plan. The Council will be responsible for development and maintenance of such active open space following the change of ownership and the Purchaser shall not make any Claim in relation to the development, timing of development or maintenance of such active open space.

53 DRAINAGE RESERVES

The Purchaser acknowledges that the Melbourne Water Corporation has advised the Vendor that it will take ownership of the drainage reserves shown on the Concept Plan. Melbourne Water Corporation will be responsible for maintenance of such reserves following such change of ownership and the Purchaser shall not make any Claim in relation to the maintenance of such reserves.

54 DEVELOPER'S OBLIGATIONS

- 54.1 Except in relation to the obligations retained by the Vendor under Special Condition 54.2.3, the Developer agrees to perform all of the obligations of the Vendor under this Contract or it will procure, as necessary, the performance by the Vendor of any obligation which is not within the Developer's direct control.
- 54.2 The Purchaser acknowledges that notwithstanding any other provision of this Contract:
 - the Vendor has not made, and no person on behalf of the Vendor has made, any representation or warranty (except as to title) to the Purchaser as to the subject matter of this Contract or any other matter in connection with this sale:
 - 54.2.2 the Vendor has entered into this Contract at the direction of the Developer;
 - 54.2.3 the Vendor has no obligations under this Contract except to execute the documents necessary to transfer title to the Purchaser;
 - this Contract contains the whole agreement between the Vendor and the Purchaser in connection with the purchase of the Property and any other thing in relation to the Property;
 - 54.2.5 the Vendor is not responsible for the construction or condition of any structure or services on the Property and is released from all obligations and liabilities in connection with the construction or condition of any such structures or services; and
 - 54.2.6 the Price and any adjusted amounts payable to the Vendor under this Contract must be paid as the Developer directs.
- 54.3 If the Developer is the registered proprietor of the Property at the time for Settlement, Special Conditions 54.1 and 54.2 will not apply and all references in this Contract to the Vendor will be taken to be a reference to the Developer to the intent that the Contract between the Vendor and the Purchaser will be deemed novated without the need for any further action by any party.

55 ACKNOWLEDGEMENT REGARDING FOOTPATHS

55.1 Location and construction

The Purchaser acknowledges that the location and construction of the footpaths, shared paths, crossovers and landscaping on public road reserves illustrated in any marketing material, the Plan, Concept Plan, Finished Surface Levels Plan or in any other document with which the Purchaser has been provided by the Vendor, the Developer or any person on their behalf are subject to Council's consent. Therefore, the location and construction of the footpaths, shared paths and crossovers on public road reserves are subject to change.

55.2 **Timing**

The Purchaser also acknowledges that the construction of the footpaths, shared paths, crossovers and landscaping on public road reserves at the Development Land may not commence until after the construction of the dwellings at the Development Land are completed in order to avoid damaging the footpaths,

shared paths, crossovers and landscaping on the public road reserves at the Development Land during the construction and landscaping of the dwellings.

55.3 No objection

The Purchaser agrees to make no objection to Council, any other authority or any person, or in any way attempt to hinder or obstruct or delay progress of any development or use of the Development Land as a result of the matters disclosed in this Special Condition.

55.4 Future contract

The Purchaser must ensure that a special condition in the same form as this Special Condition appears in any future contract for the sale of the Land.

55.5 **No Claim by Purchaser**

The Purchaser shall not make any Claim as a result of anything disclosed in this Special Condition.

56 LANDSCAPING

- The Purchaser must complete the following works on the Land within 6 months of the issue of an occupancy permit for the dwelling constructed on the Land:
 - the landscaping of that part of the Land between the front of the dwelling and the front boundary with lawn, garden beds, shrubs, trees and paving or any combination of them; and
 - the construction of the driveway from the vehicular crossing to the garage or the car accommodation area in accordance with the Design and Siting Guidelines.
- The Purchaser must not make any Claim by reason of any matter arising out of or in connection with any part of this Special Condition.

57 NATURE STRIP

The Purchaser shall be required to keep all nature strips bounding the land tidy at all times. The Purchaser is also responsible for any damage to the street tree in the nature strip fronting the Land that may be caused during the period of the construction of the house.

58 ELECTRONIC CONVEYANCING

58.1 Application of Special Condition

- 58.1.1 This Special Condition applies if:
 - (a) the Particulars of Sale specify that electronic conveyancing in accordance with the ECN Law applies; or
 - (b) the parties subsequently agree in writing, that Settlement and lodgement of the instruments necessary to record the Purchaser as registered proprietor of the Land will be conducted electronically in accordance with the ECN Law.

58.1.2 This Special Condition has priority over any other provision to the extent of any inconsistency.

58.2 Not proceeding

- A party must immediately give written notice if that party reasonably believes that Settlement or lodgement of any document with either Land Use Victoria or the SRO, can no longer be conducted electronically. Other than Special Condition 58.2.2, the balance of Special Condition 58 ceases to apply from when such a notice is given.
- 58.2.2 If, because of Special Condition 58.2.1, Settlement or lodgement is not to be conducted electronically:
 - (a) each party must:
 - (1) bear equally any disbursements or fees; and
 - (2) otherwise bear that party's own costs:

associated with the agreement under Special Condition 58.1; and

(b) if a party has paid all of a disbursement or fee which, by reason of this Special Condition 58.2.2 is to be borne equally by the parties, that amount must be adjusted under Special Condition 22.

58.3 Conduct of parties

- 58.3.1 Each party must:
 - (a) be, or engage a representative who is, a Subscriber:
 - (b) ensure that all other persons for whom that party is responsible and who are associated with this transaction are, or engage, a Subscriber; and
 - (c) conduct the transaction in accordance with the ECN Law.
- 58.3.2 The Vendor must open a shared Workspace as soon as reasonably practicable. The Workspace is an electronic address for the service of notices and for written communications for the purposes of any electronic transactions legislation.

58.4 **Settlement**

- 58.4.1 Unless otherwise agreed in writing, the Vendor nominates 3.00pm on the Due Date for Settlement for locking the Workspace.
- 58.4.2 Settlement occurs when the Workspace records that:
 - (a) the exchange of funds or value between financial institutions in accordance with the instructions of the parties has occurred; or
 - (b) if there is no exchange of funds or value, the documents necessary to enable the Purchaser to become registered

proprietor of the Land have been accepted for electronic lodgement.

- If, through no fault of either party, Settlement in accordance with Special Condition 58.4.2 does not occur by 3.00pm (or such other time as the parties may have agreed upon) on the Due Date for Settlement, the parties must do everything reasonably necessary to effect Settlement:
 - (a) electronically on the next Business Day, or
 - (b) at the option of either party, otherwise than electronically as soon as possible.

58.5 **Mistaken payment**

Each party must do everything reasonably necessary to assist the other party to trace and identify the recipient of any mistaken payment and to recover the mistaken payment.

59 FOREIGN RESIDENT CAPITAL GAINS WITHHOLDING TAX

The Purchaser:

- 59.1 acknowledges that the Vendor is not an entity to which section 14-210(1) of Schedule 1 of the TAA applies ("Foreign Entity");
- 59.2 acknowledges receipt of the Clearance Certificate attached to the Vendor's Statement confirming that the Vendor is not a Foreign Entity;
- 59.3 must not withhold any amount or part of the Price on account of any amount payable under section 14-200(3) of Schedule 1 of the TAA; and
- 59.4 indemnifies and must hold harmless and keep indemnified the Vendor against any Loss or Claim that the Vendor suffers, incurs or is liable for as a result of any breach by the Purchaser of Special Condition 59.

60 DISPUTES

- Notwithstanding anything to the contrary contained in this Contract, any dispute, controversy, difference or Claim arising out of or in connection with this Contract, including the existence, validity, interpretation, performance, breach or termination of it or any dispute regarding non-contractual obligations arising out of or in relation to it ("**Dispute**"), shall, at the sole discretion of the Vendor, be referred to and finally resolved either by:
 - 60.1.1 the courts of Victoria; or
 - arbitration administered by the Hong Kong International Arbitration Centre ("**HKIAC**").

However, if any Dispute is commenced by the Purchaser, the Purchaser must give the Vendor not less than 14 days' notice in writing of its intention to commence proceedings, and the Vendor must exercise its election in writing within 14 days of receiving the Purchaser's notice.

- 60.2 If the Vendor elects to have the Dispute referred to HKIAC:
 - any arbitration commenced at the HKIAC shall be conducted under the HKIAC Administered Arbitration Rules in force at the relevant time when the Vendor submits a notice of arbitration to HKIAC;
 - the substantive law to be applied in the arbitration shall be the law of Victoria, Australia;
 - 60.2.3 the seat of the arbitration shall be Hong Kong;
 - 60.2.4 the number of arbitrators shall be one; and
 - 60.2.5 the arbitration proceedings must be conducted in the English language.
- For the avoidance of doubt, the parties confirm and agree that nothing in this Special Condition 60 is to be deemed a waiver of any Vendor's rights as set out elsewhere in this Contract, particularly those in relation to the Purchaser's default. Where such other Vendor rights exist, those rights may, at the Vendor's option, operate in priority to the rights described in this Special Condition 60.

61 ONLINE DUTIES FORM

- 61.1 The Purchaser acknowledges that in order for the duty on the Transfer to be assessed, the SRO requires the information which must be submitted to the SRO for that purpose, to be completed and signed online by both parties, and submitted to the SRO electronically by means of the Online Duties Form.
- 61.2 To ensure that the Online Duties Form is completed and signed in time for Settlement, the Purchaser must:
 - 61.2.1 populate the Online Duties Form with all the information which a purchaser must provide to the SRO ("**Transferee Information**"); and
 - 61.2.2 accept and/or sign the Online Duties Form,

in each instance, within 2 Business Days of receiving an online invitation to do so. The Purchaser must promptly notify the Vendor that the Purchaser has completed, and/or accepted and/or signed the Online Duties Form immediately after doing so.

- 61.3 If the Purchaser fails to comply with Special Condition 61.2, the Purchaser is in default under this Contract.
- In addition to the Vendor's rights described elsewhere under this Contract, if the Purchaser breaches the Purchaser's obligations under Special Condition 61.2:
 - the Vendor may extend the Due Date for Settlement by the same number of days in which the Purchaser delays populating, or accepting and/or signing the Online Duties Form; and
 - the Purchaser is taken to have defaulted in payment of the Balance of the Price and must, at Settlement, pay Default Interest under this Contract to the Vendor from the Due Date for Settlement until the Settlement Date.

- The Purchaser confirms and agrees that upon the Online Duties Form being populated with the Transferee Information, the Purchaser must not amend any of the Transferee Information without procuring the Vendor's prior written consent to do so.
- The Purchaser acknowledges that the Purchaser is responsible for populating the Online Duties Form with accurate Transferee Information. The Purchaser indemnifies and keeps the Vendor indemnified against any Loss or Claim that the Vendor suffers, incurs or is liable for as a result of the Purchaser providing any incorrect Transferee Information.

62 NEIGHBOURHOOD ACTIVITY CENTRE

62.1 Use of land

The Purchaser acknowledges that it is currently intended that the approximate area marked "A" and "B" on the Concept Plan will be developed as a neighbourhood activity centre ("NAC"). Such NAC will be subject to a separate planning approval process, which may include changes to the size and boundaries of the NAC. Neither the Developer, the Vendor or their respective Representatives make any representation as to the ultimate uses of the NAC, and retain the right to develop or sell the NAC land for any purpose. The Purchaser agrees to make no objection to any authority or person or in any way attempt to hinder or obstruct or delay progress of such development or use.

62.2 Future Contracts requirement

The Purchaser agrees to ensure that a special condition in the same form as this Special Condition appears in any future contract for the sale of the Land.

63 BELLS ROAD

The Purchaser acknowledges that Bells Road (which runs through the Development Land, as shown on the Concept Plan) will be upgraded to a major arterial road. The Purchaser must not make any Claim as a result of such upgrade, including any Claim in respect of increased traffic volumes or noise as a result of such upgrade.

64 ENERGISATION OF ESTATE

The Purchaser acknowledges that the land may not be energised by the Settlement Date, and for a period of up to one month from the Settlement Date ("**Energisation Date**"). The Purchaser must not make any Claim if the Land is not Energised by the Settlement Date or the Energisation Date, and the Purchaser must supply its own generator if a generator is required by the Purchaser.

65 CARE AND REWARDS PROGRAM

65.1 Terms and conditions

If:

- the Property is within a Development which forms part of the Frasers Property Australia's Care and Rewards Program ("Care and Rewards Program"); and
- 65.1.2 the Purchaser is a member of the Care and Rewards Program;

the Purchaser acknowledges and agrees that it:

- has read the terms and conditions of the Care and Rewards Program which are available at: http://www.frasersproperty.com.au/Care-and-Rewards/Terms-and-conditions (as varied from time to time) ("Terms and Conditions"); and
- 65.1.4 must comply with the Terms and Conditions in order to receive a Benefit.

65.2 **General**

Capitalised terms used in this Special Condition which are not defined under this Contract have the meaning given under the Terms and Conditions.

66 ELECTRONIC EXECUTION OF CONTRACT

- 66.1 This Special Condition applies if this Contract has been executed electronically by using an electronic execution service (EES). By signing this Contract, the Purchaser consents to the information in the Vendor's Statement and this Contract being given by way of electronic communication.
- 66.2 The Purchaser must:
 - 66.2.1 comply, and must ensure that its authorised representatives comply with all processes and instructions concerning the use of the EES to execute and to give effect to this Contract; and
 - refrain from engaging in any conduct which may place the Vendor, the Vendor's Estate Agent or the Vendor's Lawyer in breach of their obligations under any agreement with the provider of the EES for the provision of the EES.
- 66.3 The Purchaser acknowledges and agrees that the date, time and location of the electronic execution by or on behalf of the Purchaser of this Contract may be recorded by the provider of the EES and may be used by the Vendor in establishing when and where this Contract was executed by or on behalf of the Purchaser.
- 66.4 The Purchaser must do anything and must ensure that the Purchaser's employees and agents do anything that may be required by the Vendor in order to give effect to this Contract, including signing and delivering to the Vendor hard copies of this Contract.
- Where the Purchaser executes the Contract electronically, the Vendor may also execute the Contract electronically using the EES. If the Vendor executes the Contract electronically, the distribution of executed copies of the Contract will occur via the EES and this Contract will be legally binding upon the parties.
- The Vendor reserves the right to execute the Contract using means other than the EES, and where the Vendor executes the Contract using other means, the parties will exchange physical copies of the executed Contract.
- 66.7 If the Purchaser is a company, then:
 - the signatories for the Purchaser sign this Contract pursuant to sections 126 and 127(4) of the Corporations Act; and
 - 66.7.2 the Purchaser warrants (and the signatories for the Purchaser separately warrant) to the Vendor that the Vendor may rely on the

assumptions in section 129 of the Corporations Act, despite this Contract not being signed pursuant to section 127(1) of that Act.

67 DISPLAY VILLAGE

67.1 Purchaser's acknowledgement

The Purchaser acknowledges that Lots 101 to 104, 127 to 151, 1501 to 1515 and 1530 to 1531 as shown on the Concept Plan (inclusive) may be used as a builder's display village, car park, a sales office, and/or for signage by the Vendor and/or other parties and it is intended that these lots will be used as residential lots in the future. The Purchaser agrees to make no objection to any authority or person or in any way attempt to hinder or obstruct or delay progress of such development or use.

67.2 No Representations

The Vendor and the Developer do not make any representation that a display village will be erected on all or any such Lots, and the Purchaser must not make any Claim if a display village is not erected.

67.3 Further sale by Purchaser

The Purchaser agrees to ensure that a special condition in the same form as this Special Condition appears in any future contract for the sale of the Property.

68 NATIONAL CONSTRUCTION CODE

The Purchaser acknowledges that:

- an amended National Construction Code has been published by the Australian Building Codes Board ("**Amendments**");
- it is anticipated the Amendments will be adopted in Victoria and commence on 1 May 2023, with a transitional period for the new liveable housing requirements, and the new energy efficiency and condensation mitigation requirements, to commence 1 October 2023;
- once commenced, the Amendments will likely substantially increase house construction costs;
- the Plan may not be registered prior to 1 October 2023 (or such other date that the Amendments are adopted and commence, if not 1 October 2023);
- the Purchaser or the Purchaser's builder may not be able to access the Land to commence works, obtain a building permit for its intended works, or substantially progress the design of its intended works, before the Amendments are adopted and commence; and
- 68.1.6 the Vendor and the Developer make no representations or warranties on whether the Amendments, any other construction code, building regulation, or other relevant Law, will apply to the Purchaser, the Purchaser's builder, or the Purchaser's intended works on the Land.

The Purchaser must take into account the Amendments regardless of the date on which it enters into this Contract, or any building contract for any works on the Land, and must not

make any Claim against the Vendor, the Developer or their Representatives in respect of any of the matters referred to in this Special Condition 68.

69 GENERAL

69.1 **Severance**

An interpretation of this Contract that results in all of the provisions being enforceable is preferable to any other construction. Any provision which is illegal or unenforceable is, where possible, to be omitted to the extent necessary to make this Contract enforceable, unless it would materially change the intended effect of this Contract.

69.2 Entire agreement and no reliance

- 69.2.1 This Contract contains the entire agreement between the parties about the subject matter.
- 69.2.2 The Purchaser relied on its own enquiries in entering into this Contract.
- 69.2.3 The Purchaser did not rely on any warranty or representation of any nature about the subject matter of this Contract unless it is contained in the Contract or the Vendor's Statement.

69.3 Variation

This Contract may only be varied in writing, signed by the parties.

69.4 Waiver

A right may only be waived in writing, signed by the party giving the waiver.

69.5 Further acts

Each party must do anything and must ensure that the party's employees and agents do anything that may be reasonably required to give effect to this Contract.

69.6 Governing law

Subject to the provisions of Special Condition 60, this Contract is governed by the laws of Victoria.

69.7 No merger

Any provisions of this Contract that bind the Purchaser and are capable of continued operation after Settlement do not merge on or by virtue of Settlement.

69.8 Time of the essence

Time is of the essence of this Contract.

69.9 **Joint and several liability**

If a party to this Contract is made up of more than one person, an obligation of those persons is joint and several and a right of those persons is held jointly and severally.

69.10 **Counterparts**

This Contract may be executed in counterparts.

GUARANTEE AND INDEMNITY

In this guarantee and indemnity	In	this	guarantee	and	indem	nity:
---------------------------------	----	------	-----------	-----	-------	-------

"Contract" means the annexed Co	ontract of Sale;
"Vendor" means the Vendor under	the Contract;
"Purchaser" means the Purchaser	under the Contract;
"Guarantor" means the following p	person or persons and all of them if more than one:
Name of Guarantor	Name of Guarantor
Address of Guarantor	Address of Guarantor

In consideration of the Vendor at the Guarantor's request agreeing to sell the Property described in the Contract for the Price and on the terms set out in the Contract, the Guarantor agrees with the Vendor that the Guarantor will on demand by the Vendor immediately pay to the Vendor the whole of the Deposit or balance of the Price or interest or other money then payable, if the Purchaser defaults in:

- the payment of the Deposit or balance of the Price or interest or other money payable under the Contract; or
- 2 the performance of any other term of the Contract.

As a separate and independent obligation, the Guarantor must indemnify hold harmless and keep indemnified the Vendor against all losses and expenses incurred by the Vendor by reason of any default or repudiation under the Contract by the Purchaser.

This guarantee and indemnity binds the legal personal representatives of each Guarantor and is a continuing guarantee and indemnity that will not be released by:

- any neglect or forbearance of the Vendor in enforcing the payment of any money payable under the Contract; or
- 2 the performance of any term of the Contract; or
- 3 time being given to the Purchaser for any such payment or performance; or
- 4 the nomination of a substitute or additional Purchaser: or
- any other thing which under the law relating to sureties would otherwise have the effect of releasing the Guarantor or the legal personal representatives of the Guarantor.

If the Guarantor comprises more than one person, this guarantee and indemnity binds all of them jointly and each of them severally, despite the failure of any person to execute or be bound by this guarantee and indemnity.

The Guarantor agrees that the Vendor can enforce this guarantee and indemnity against the Guarantor without the need to first enforce the Contract or otherwise make any claim or demand of or against the Purchaser.

The Guarantor acknowledges and warrants that it has obtained such independent legal or other advice about this guarantee and indemnity, and the Contract, as the Guarantor considers necessary.

EXECUTED as a deed on		
SIGNED SEALED AND DELIVERED by the Guarantor in the presence of:)	
Witness		
SIGNED SEALED AND DELIVERED by the Guarantor in the presence of:)	
Witness		

ANNEXURE 1 – PRIVACY STATEMENT

This privacy statement explains how the Vendor uses and discloses Personal Information which it holds about you (being either the Purchaser or the Guarantor) and the privacy rights you have in relation to that information. A reference in this privacy statement to:

- (a) the Vendor is also a reference to related entities of the Vendor;
- (b) the Contract is a reference to the contract for the sale of land between you, the Vendor and the Guarantor (or, if you are a Guarantor, the contract for sale of land between the Purchaser whose performance you are guaranteeing and the Vendor); and
- (c) the Property is a reference to the property which is the subject of the contract.

1 HOW THE VENDOR USES YOUR PERSONAL INFORMATION

The Vendor may use your personal information:

- 1.1 in connection with the vendor's business including in connection with:
- 1.2 the purchase, development and sale of land;
- 1.3 raising finance in connection with those uses;
- 1.4 internal reporting; and
- 1.5 direct marketing; and
- 1.6 for the management of the Contract.

2 TO WHOM THE VENDOR DISCLOSES YOUR PERSONAL INFORMATION

The Vendor may disclose your Personal Information, if it is necessary to do so, to:

- 2.1 the Vendor's related entities;
- 2.2 persons in connection with a proposed sale of an interest in the Vendor's business:
- 2.3 agents engaged by the Vendor and notified to you;
- contractors and service providers involved in the construction and finishing and, if relevant, the management of the property and the development of which it is part;
- 2.5 the Vendor's professional advisors in connection with the sale of the Vendor's business (including the sale of the property);
- 2.6 the Vendor's financiers: and
- 2.7 the owners corporation and, if relevant, the building management committee for the property,

any of whom may be located outside Australia.

The Vendor may also disclose your personal information to Real Utilities Pty Limited and those of its related entities that are listed at <u>frasersproperty.com.au/Real-Utilities/Home/Entities</u> (together, Real Utilities) for the purpose of enabling one or more of the Real Utilities entities to contact you so that it may promote and offer for sale any

embedded networks (which includes but is not limited to embedded electricity networks, embedded gas networks and domestic hot water from a centralised plant) to you.

3 YOUR RIGHTS

You need not give the Vendor any of the Personal Information it requests. However, all information requested from you is essential for the Vendor to enter into a contract for the sale of the Property.

You may request access at any time to personal information held by the Vendor about you and ask the Vendor to correct it if you believe it is incorrect or out of date.

4 YOUR AUTHORITY TO THE VENDOR

By entering into the contract for sale of the Property, you:

- 4.1 acknowledge having read and understood this privacy statement;
- 4.2 authorise the Vendor to collect, maintain, use and disclose your Personal Information in the manner set out in this privacy statement; and
- 4.3 undertake to provide a copy of this privacy statement to each principal, company officer or partner that you purport to represent.





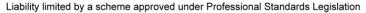
FRONTLINK PTY LTD Vendor

VENDOR'S STATEMENT

Honour Village, Stage 14

Lot on plan of subdivision no. PS900617P, Berwick Waters, Clyde North, Victoria 3978

Russell Kennedy Pty Ltd ACN 126 792 470 ABN 14 940 129 185 Level 12, 469 La Trobe Street, Melbourne VIC 3000 PO BOX 5146AA, Melbourne VIC 3000 DX 494 Melbourne T +61 3 9609 1555 F +61 3 9609 1600 info@rk.com.au





VENDOR'S STATEMENT TO A PURCHASER

PURSUANT TO SECTION 32 OF THE SALE OF LAND ACT 1962

VENDOR: Frontlink Pty Ltd ACN 074 034 496

C/- Level 9, 484 St Kilda Road, Melbourne VIC 3004

PROPERTY: Lot on plan of subdivision no. PS900617P, Berwick Waters,

Clyde North, Victoria 3978

1 TITLE

Attached to this statement are copies of:

- 1.1 register search statements as to certificates of title volume 12393 folios 974 and 975 and volume 12448 folio 793;
- 1.2 plan of subdivision no. PS809748G;
- 1.3 plan of subdivision no. PS812433Q;
- 1.4 proposed plan of subdivision no. PS900708L;
- 1.5 proposed plan of subdivision no. PS900627L; and
- 1.6 proposed plan of subdivision no. PS900617P ("Plan").

2 MATTERS RELATING TO LAND USE

2.1 Easements, covenants or restrictions

- 2.1.1 To the vendor's knowledge, there are no registered or unregistered easements, covenants, or other similar restrictions affecting the property, apart from:
 - (a) all easements and rights created or implied by section 98 of the *Transfer of Land Act 1958* and sections 12 and 24 of the *Subdivision Act 1988* and any other encumbrances shown or entered on the Plan and the Plan when registered;
 - (b) any covenants to be created pursuant to special conditions 34 and 35 of the proposed contract of sale, a copy of which is attached to this statement:
 - (c) the provisions contained in the memorandum of common provisions, a copy of which is attached to this statement;
 - (d) a registered notice no. AH336996N regarding the liability of the vendor to pay a growth areas infrastructure contribution pursuant to section 201UB of the *Planning and Environment Act* 1987;
 - the provisions of the agreements pursuant to section 173 of the Planning and Environment Act 1987 recorded in AR380745D and AU144110T, copies of which are attached to this statement;

- (f) any other agreements entered or to be entered into by the vendor with Casey City Council pursuant to section 173 of the *Planning and Environment Act 1987*;
- (g) any encumbrances in favour of South East Water as detailed in the attached section 158 statement; and
- (h) any other easements, covenants or similar restrictions affecting the property as shown in the annexures to this statement.
- 2.1.2 The vendor is not aware of any existing failure to comply with the terms of any easement, covenant or restriction referred to above.

2.2 Planning

The information known to the vendor concerning planning instruments affecting the property is as follows:

- 2.2.1 name of planning instrument: Casey Planning Scheme;
- 2.2.2 name of responsible authority: Casey City Council;
- zoning of the property and the name of any planning overlay affecting the land is as set out in the attached certificate; and
- 2.2.4 Planning Permit no. PlnA00048/16 issued on 27 April 2017.

2.3 Bushfire-prone areas

- 2.3.1 The property is in a bushfire prone area under section 192A of the *Building Act 1993*.
- 2.3.2 See attached Bushfire Prone Areas Report.

3 BUILDING

- 3.1 Particulars known to the vendor of any building permits under the *Building Act* 1993 with respect to the property within the past seven years are as set out in the attached form issued by Casey City Council.
- 3.2 There is no residence on the property.

4 NON-CONNECTED SERVICES

The following services are **not** connected to the property:

- Electricity supply
- Gas supply
- Water supply
- Sewerage
- Telephone

5 OUTGOINGS

- 5.1 The property has not been separately assessed for any rates, taxes, charges or other similar outgoings ("Outgoings") and certificates are attached for information only.
- When the outgoings are separately assessed the vendor estimates that the total amount of the Outgoings affecting the property and any unpaid interest will not exceed \$7,000.00. However, the amount of land tax shall vary depending on the purchaser's landholdings.
- 5.3 Other Outgoings for which the purchaser may become liable in consequence of the sale are as follows:

A community infrastructure levy in an amount to be determined by the Casey City Council from time to time for each lot on which a dwelling is to be constructed will be payable by the purchaser to the Council prior to the issue of a building permit for the property.

5.4 There are no statutory charges affecting the property, except any in respect of unpaid rates or land tax or otherwise as disclosed in the attachments to this statement.

6 GROWTH AREAS INFRASTRUCTURE CONTRIBUTION

A growth areas infrastructure contribution certificate relating to the land issued under Part 9B of the *Planning and Environment Act 1987* is attached.

A certificate of staged payment approval is attached.

7 NOTICES

To the vendor's knowledge no notices have been made in respect of the land other than as may be disclosed in the attachments to this statement or as follows:

7.1 particulars of any notice, order, declaration, report or recommendation of a public authority or government department or approved proposal directly and currently affecting the land, being a notice, order, declaration, report, recommendation or approved proposal of which the vendor might reasonably be expected to have knowledge –

None:

7.2 any notices, property management plans, reports or orders in respect of the land issued by a government department or public authority in relation to livestock disease or contamination by agricultural chemicals affecting the ongoing use of the land for agricultural purposes –

None; and

7.3 particulars of any notice of intention to acquire served under section 6 of the Land Acquisition and Compensation Act 1986 –

None.

8 INSURANCE

The vendor has no insurance in respect of the property.

9 DESIGN AND SITING GUIDELINES

A copy of the Emerald Bend Design and Siting Guidelines is attached to this statement.

10 DUE DILIGENCE CHECKLIST

A copy of the due diligence checklist as defined in sections 33A and 33B(2) of the Sale of Land Act 1962 is attached to this statement.

DATE OF THIS STATEMENT:	the	27th	day of	July	2023
Signature(s) of vendor(s)		4	,		
	Sarah Bloom Della Bosca attorney of F No. 156 Pty 156 Pty Ltd a	Anth / Pen rontlink Ltd (for and appo	ony Boyd / elope Dabi Pty Ltd's a merly know ointed pursu	Alex Newell / ner, an autho attorney Austral n as Australan uant to power o	by Craig Muse, Jill Lim / Theorised substitute land Residentia ad Industrial No of attorney dated torney dated 26
The purchaser acknowledges being purchaser signed any contract.	ng given a cop	y of this	statement s	signed by the ve	endor before the
DATE OF THIS ACKNOWLEDGM	MENT: the		day of		2023
Signature(s) of purchaser(s)					

Register Search Statement - Volume 12448 Folio 793

Copyright State of Victoria. No part of this publication may be reproduced except as permitted by the Copyright Act 1968 (Cth), to comply with a statutory requirement or pursuant to a written agreement. The information is only valid at the time and in the form obtained from the LANDATA REGD TM System. None of the State of Victoria, its agents or contractors, accepts responsibility for any subsequent publication or reproduction of the information.

The Victorian Government acknowledges the Traditional Owners of Victoria and pays respects to their ongoing connection to their Country, History and Culture. The Victorian Government extends this respect to their Elders, past, present and emerging.

REGISTER SEARCH STATEMENT (Title Search) Transfer of Land Act 1958

VOLUME 12448 FOLIO 793

Security no: 124106705987K Produced 08/06/2023 11:20 AM

LAND DESCRIPTION

Lot G on Plan of Subdivision 812433Q. PARENT TITLE Volume 12396 Folio 682 Created by instrument PS812433Q 16/01/2023

REGISTERED PROPRIETOR

Estate Fee Simple Sole Proprietor

FRONTLINK PTY LTD of 80 CLARENDON STREET SOUTHBANK VIC 3006 PS812433Q 16/01/2023

ENCUMBRANCES, CAVEATS AND NOTICES

Any encumbrances created by Section 98 Transfer of Land Act 1958 or Section 24 Subdivision Act 1988 and any other encumbrances shown or entered on the plan set out under DIAGRAM LOCATION below.

NOTICE Section 201UB Planning and Environment Act 1987 AH336996N 01/07/2010

AGREEMENT Section 173 Planning and Environment Act 1987 AR380745D 23/08/2018

AGREEMENT Section 173 Planning and Environment Act 1987 AU144110T 16/03/2021

DIAGRAM LOCATION

SEE PS812433Q FOR FURTHER DETAILS AND BOUNDARIES

ACTIVITY IN THE LAST 125 DAYS

NTL

-----END OF REGISTER SEARCH STATEMENT-----

Additional information: (not part of the Register Search Statement)

Street Address: 1275S POUND ROAD CLYDE NORTH VIC 3978

ADMINISTRATIVE NOTICES

NIL

eCT Control 17829T RUSSELL KENNEDY Effective from 16/01/2023

DOCUMENT END


The information supplied has been obtained by Dye & Durham Property Pty Ltd who is licensed by the State of Victoria to provide this information

via LANDATA® System. Delivered at 08/06/2023, for Order Number 79815907. Your reference: 307372-00370.

© State of Victoria. This publication is copyright. No part may be reproduced by any process except in accordance with the provisions of the Copyright Act 1968 (Cth) and for the purposes of Section 32 of the Sale of Land Act 1962 or pursuant to a written agreement. The information is only valid at the time and in the form obtained from the LANDATA® System. None of the State of Victoria, LANDATA®, Secure Electronic Registries Victoria Pty Ltd (ABN 86 627 986 396) as trustee for the Secure Electronic Registries Victoria Trust (ABN 83 206 746 897) accept responsibility for any subsequent release, publication or reproduction of the information.

Application by a Responsible Authority for the making of a Recording of an Agreement

Section 181 Planning and Environment Act 1987



Lodged by:

Name:

MADDOCKS

Phone:

03 9258 3555

Address:

Collins Square, Tower Two, Level 25, 727 Collins Street Melbourne VIC 3008

Ref:

KAL:OXO:6838568

Customer Code:

1167E

The Authority having made an agreement referred to in section 181(1) of the **Planning and Environment Act** 1987 requires a recording to be made in the Register for the land.

Land:

Volume.4024 Folio 689

Responsible Authority:

Casey City Council of Magid Drive, Narre Warren, Victoria

Section and Act under which agreement made: Section 173 of the Planning and Environment Act 1987

A copy of the agreement is attached to this application

Signing

AUSTRALIAN LEGAL PRACTITIONER

Representing:

Representing another

Signer Name:

ANN-MAREE DRAKOS

Signer Organisation:

MADDOCKS

Signer Role:

Australian Legal Practitioner

Certifications

AR380745D

23/08/2018 \$96.10 17

- 1. The Certifier has taken reasonable steps to verify the identity of the applicant.
- 2. The Certifier holds a properly completed Client Authorisation for the Conveyancing Transaction including this Registry Instrument or Document.
- 3. The Certifier has retained the evidence supporting this Registry Instrument or Document.
- 4. The Certifier has taken reasonable steps to ensure that this Registry Instrument or Document is correct and compliant with relevant legislation and any Prescribed Requirement.

Executed on behalf of:	Casey City Council
Signer Name:	ANN-MARKE DRAKOS
Signer Organisation:	MADDOCKS
Signer Role:	Australian Legal Practitioner
Signature:	Allraky

23 August 2018

Execution Date:





CASEY CITY COUNCIL

and

FRONTLINK PTY LTD

AGREEMENT MADE PURSUANT TO SECTION 173 OF THE PLANNING AND ENVIRONMENT ACT 1987

Property: Lot 1 on TP392956D, Clyde North, Victoria 3978

Russell Kennedy Pty Ltd ACN 126 792 470 ABN 14 940 129 185 Level 12, 469 La Trobe Street, Melbourne VIC 3000 PO Box 5146, Melbourne VIC 3001 DX 494 Melbourne T +61 3 9609 1555 F + 61 3 9609 1600 info@rk.com.au

Liability limited by a scheme approved under Professional Standards Legislation

rk.com.au

Ref WYB 307372-00004

An international member of





THIS AGREEMENT is made on

5 July

2018

PARTIES

1 CASEY CITY COUNCIL
of Civic Centre, Magid Drive, Narre Warren, Victoria 3805
("Council")

2 FRONTLINK PTY LTD

ACN 074 034 496 of Unit 7, Level 1, 484 Graham Street, Port Melbourne, Victoria 3207 (formerly of 18-22 Leemak Crescent, Berwick, Victoria 3806) ("Owner")

RECITALS

- A The Council is the responsible authority under the Act for the Scheme.
- B The Owner is registered or is entitled to be registered as proprietor of the Land.
- C Condition 37 of the Permit provides as follows:

"Community Infrastructure Levy

37. Before the issue of a Statement of Compliance for any stage of the subdivision the developer must make payment to Council for the provision of Community Infrastructure, unless before the relevant plan of subdivision is certified under the Subdivision Act 1988, the owner enters into an agreement with the Responsible Authority made pursuant to Section 173 of the Planning and Environment Act 1987 ('the Act') and made application to the Registrar of Titles to have the agreement registered on the title to the land under Section 181 of the Act, which provides for the payment of a Community Infrastructure Levy to Council by a future land owner in accordance with the provisions of the Development Contributions Plan applying to the land and Section 46O of the Act.

The owner/applicant must pay the Responsible Authority's costs of the preparation, execution and registration of the Section 173 agreement."

D This Agreement has been entered into in order to:

comply with condition 37 of the Permit;

- prohibit, restrict or regulate the use or development of the Land;
- achieve and advance the objectives of planning in Victoria or the objectives of the Scheme in relation to the Land.
- E This Agreement is made under Division 2 of Part 9 of the Act.

AR380745D 23/08/2018 \$96.10 173

THE PARTIES AGREE THAT:

1 DEFINITIONS

In this Agreement:

- 1.1 "Act" means the Planning and Environment Act 1987.
- 1.2 "Agreement" means this Agreement, including the recitals and any annexures to this Agreement.
- 1.3 "Building Permit" means a building permit under the Building Act 1993.
- 1.4 "Business Day" means Monday to Friday excluding public holidays in Victoria.
- 1.5 "Community Infrastructure Levy" means the community infrastructure levy required to be paid to the collecting agency under the Development Contributions Plan.
- 1.6 "Development Contributions Plan" means the Clyde North Precinct Structure Plan Development Contributions Plan, August 2011 which is incorporated in the Scheme (as amended from time to time).
- 1.7 "GST" means the goods and services tax as defined in the GST Act.
- 1.8 "GST Act" means the A New Tax System (Goods and Services Tax) Act 1999 (Cth) (as amended).
- 1.9 "Input Tax Credit" in relation to a supply, means a credit under the GST Act for the GST payable by the recipient in respect of the supply.
- 1.10 "Land" means the land within the Scheme described as lot 1 on TP392956D being the whole of the land contained in certificate of title volume 4024 folio 689.
- 1.11 "Lot" means any lot created as a result of:
 - 1.11.1 the subdivision of the Land; or
 - 1.11.2 the subdivision of any part of the Land.
- 1.12 "Mortgagee" means the person or persons registered or entitled from time to time to be registered by the Registrar of Titles as mortgagee of the Land or any part of it.
- 1.13 "Permit" means planning permit PlnA00048/16, issued by Council on 27 April 2017, authorising:
 - 1.13.1 multi-lot subdivision in stages (up to 1000 lots);
 - 1.13.2 construction and carry out works including roadworks within an Urban Floodway Zone and Land Subject to Inundation Overlay;
 - 1.13.3 creation of restrictions; and
 - 1.13.4 creation of access to a road in a Road Zone Category 1.
- 1.14 "Scheme" means the Casey Planning Scheme or any other planning scheme which applies to the Land from time to time.

3



1.15 "Tax Invoice" in relation to a supply, means an invoice for the supply required by the GST Act to support a claim by the recipient for an Input Tax Credit for the GST on the supply.

2 COMMENCEMENT

This Agreement comes into force on the date it was made as set out above.

3 TERMINATION OF AGREEMENT

3.1 Termination

This Agreement ends:

- 3.1.1 in respect of any Lot, upon the payment of the Community Infrastructure Levy plus any interest, costs or expenses required to be paid to the Council under this Agreement in respect of that Lot; and
- 3.1.2 otherwise, in accordance with the Act.

3.2 Cancellation of Agreement

As soon as reasonably practicable after this Agreement has ended as to any part of the Land (including any Lot), the Council must, at the request and at the cost of the Owner, apply to the Registrar of Titles under section 183 of the Act to cancel the recording of this Agreement in the Register in respect of that part of the Land.

4 OWNER'S COVENANTS

4.1 Community Infrastructure Levy

The Owner covenants and agrees that:

- 4.1.1 the Community Infrastructure Levy in respect of the development of any Lot must be paid to the Council in accordance with the Development Contributions Plan prior to the issue of any Building Permit in connection with that Lot; and
- 4.1.2 if for any reason a Building Permit is not required for the development of any Lot, the Community Infrastructure Levy in respect of the development of that Lot must be paid to the Council in accordance with the Development Contributions Plan before the commencement of that development.

4.2 Successors in title

Until this Agreement is recorded on the folio of the Register which relates to the Land pursuant to section 181 of the Act, the Owner must ensure that the Owner's successors in title give effect to and do all acts and sign all documents which will require those successors to give effect to this Agreement including requiring the successors in title to execute a deed agreeing to be bound by the terms of this Agreement. Until that deed is executed, the Owner, being a party to this Agreement, remains liable to perform all of the Owner's obligations contained in this Agreement.

4



4.3 Further assurance

The Owner must do all things necessary (including signing any further agreement, acknowledgment or document) to enable the Council to record this Agreement on the folio of the Register which relates to the Land.

4.4 Payment of Council's costs

The Owner agrees to pay on demand to the Council the Council's reasonable costs and expenses (including any legal fees incurred on a solicitor-client basis) of and incidental to the preparation, execution, recording and enforcement of this Agreement.

4.5 Mortgagee to be bound

The Owner covenants to obtain the consent of any Mortgagee to be bound by the covenants in this Agreement if the Mortgagee becomes mortgagee in possession of the Land.

4.6 Indemnity

The Owner covenants to indemnify and keep the Council, its officers, employees, agents, workmen and contractors indemnified from and against all costs, expenses, losses or damages which they or any of them may sustain incur or suffer or be or become liable for or in respect of any suit action proceeding judgement or claim brought by any person arising from or referrable to this Agreement or any non-compliance with this Agreement.

4.7 Non-compliance

If the Owner has not complied with this Agreement within 14 days after the date of service on the Owner by the Council of a notice which specifies the Owner's failure to comply with any provision of this Agreement, the Owner covenants:

- 4.7.1 to allow the Council its officers, employees, contractors or agents to enter the Land and rectify the non-compliance;
- 4.7.2 to pay to the Council on demand, the Council's reasonable costs and expenses ("Costs") incurred as a result of the Owner's non-compliance;
- 4.7.3 to pay interest at the rate of 2% above the rate prescribed under section 2 of the *Penalty Interest Rates Act 1983* on all moneys which are due and payable but remain owing under this Agreement until they are paid in full;
- 4.7.4 if requested to do so by the Council, to promptly execute in favour of the Council a mortgage to secure the Owner's obligations under this Agreement,

and the Owner agrees:

4.7.5 to accept a certificate signed by the Chief Executive Officer of the Council (or any nominee of the Chief Executive Officer) as prima facie proof of the Costs incurred by the Council in rectifying the Owner's non-compliance with this Agreement;

AR380745D

23/08/2018 \$96.10

5

- 4.7.6 that any payments made for the purposes of this Agreement shall be appropriated first in payment of any interest and any unpaid Costs of the Council and then applied in repayment of the principal sum;
- 4.7.7 that all Costs or other monies which are due and payable under this Agreement but which remain owing shall be a charge on the Land until they are paid in full; and
- 4.7.8 if the Owner executes a mortgage as required by clause 4.7.4, any breach of this Agreement is deemed to be a default under that mortgage.

4.8 Covenants run with the Land

The Owner's obligations in this Agreement are intended to take effect as covenants which shall be annexed to and run at law and in equity with the Land and every part of it, and bind the Owner and its successors, assignees and transferees, the registered proprietor or proprietors for the time being of the Land and every part of the Land.

4.9 Owner's warranty

The Owner warrants and covenants that:

- 4.9.1 the Owner is the registered proprietor (or is entitled to become the registered proprietor) of the Land and is also the beneficial owner of the Land;
- 4.9.2 there are no mortgages, liens, charges or other encumbrances or leases or any rights inherent in any person other than the Owner affecting the Land which have not been disclosed by the usual searches of the folio of the Register for the Land or notified to the Council;
- 4.9.3 no part of the Land is subject to any rights obtained by adverse possession or subject to any easements or rights described or referred to in section 42 of the *Transfer of Land Act 1958*; and
- 4.9.4 until this Agreement is recorded on the folio of the Register which relates to the Land, the Owner will not sell, transfer, dispose of, assign, mortgage or otherwise part with possession of the Land or any part of the Land without first disclosing to any intended purchaser, transferee, assignee or mortgagee the existence and nature of this Agreement.

5 GOODS AND SERVICES TAX

5.1 Definitions and expressions

Expressions used in this Agreement that are defined in the GST Act have the same meaning as given to them in the GST Act, unless expressed to the contrary.

5.2 Amounts payable do not include GST

Each amount, of whatever description, specified as payable by one party to the other party under this Agreement is expressed as a GST exclusive amount unless specified to the contrary.

AR380745D

6

23/08/2018 \$96.10 173

5.3 Liability to pay any GST

Subject to clause 5.4, in addition to any amount payable by one party to the other party under this Agreement in respect of a taxable supply, the party liable to pay the amount ("Recipient") must pay to the other party ("Supplier") a sum equivalent to the GST payable, if any, by the Supplier in respect of the taxable supply on the date on which the Supplier makes a taxable supply to the Recipient irrespective of when the Supplier is liable to remit any GST under this Agreement in respect of a taxable supply to any governmental authority.

5.4 Tax Invoice

A party's right to payment under clause 5.3 is subject to a Tax Invoice being delivered to the Recipient.

6 GENERAL

6.1 No fettering of Council's powers

This Agreement does not fetter or restrict the Council's power or discretion in respect of any of the Council's decision making powers including but not limited to an ability to make decisions under the *Local Government Act 1989*, and the Act or to make or impose requirements or conditions in connection with any use or development of the Land or the granting of any planning permit, the approval or certification of any plans of subdivision or consolidation relating to the Land or the issue of a Statement of Compliance in connection with any such plans.

6.2 Time of the essence

Time is of the essence as regards all dates, periods of time and times specified in this Agreement.

6.3 Governing law and jurisdiction

This Agreement is governed by and is to be construed in accordance with the laws of Victoria. Each party irrevocably and unconditionally submits to the non-exclusive jurisdiction of the courts and tribunals of Victoria and waives any right to object to proceedings being brought in those courts or tribunals.

6.4 Enforcement and severability

- 6.4.1 This Agreement shall operate as a deed between the parties and be enforceable as such in a Court of competent jurisdiction regardless of whether, for any reason, this Agreement were held to be unenforceable as an agreement pursuant to Division 2 of Part 9 of the Act.
- 6.4.2 If a Court, arbitrator, tribunal or other competent authority determines that a word, phrase, sentence, paragraph or clause of this Agreement is unenforceable, illegal or void, then it shall be severed and the other provisions of this Agreement shall remain operative.

7 NOTICES

7.1 Service of notice

A notice or other communication required or permitted, under this Agreement, to be served on a person must be in writing and may be served:

7

AR380745D 23/08/2018 \$96.10 173

- 7.1.1 personally on the person;
- 7.1.2 by leaving it at the person's address set out in this Agreement;
- 7.1.3 by posting it by prepaid post addressed to that person at the person's current address for service; or
- 7.1.4 by facsimile to the person's current number notified to the other party.

7.2 Time of service

A notice or other communication is deemed served:

- 7.2.1 if served personally or left at the person's address, upon service;
- 7.2.2 if posted within Australia to an Australian address, two Business Days after posting;
- 7.2.3 if served by facsimile, subject to the next clause, at the time indicated on the transmission report produced by the sender's facsimile machine indicating that the facsimile was sent in its entirety to the addressee's facsimile; and
- 7.2.4 if received after 5.00pm in the place of receipt or on a day which is not a Business Day, at 9.00am on the next Business Day.

8 INTERPRETATION

In this Agreement, unless the contrary intention appears:

- 8.1 the singular includes the plural and vice versa;
- 8.2 a reference to a document or instrument, including this Agreement, includes a reference to that document or instrument as novated, altered or replaced from time to time:
- a reference to an individual or person includes a partnership, body corporate, government authority or agency and vice versa;
- a reference to a party includes that party's executors, administrators, successors, substitutes and permitted assigns;
- 8.5 words importing one gender include other genders;
- 8.6 other grammatical forms of defined words or expressions have corresponding meanings;
- 8.7 a covenant, undertaking, representation, warranty, indemnity or agreement made or given by:
 - 8.7.1 two or more parties; or
 - 8.7.2 a party comprised of two or more persons,

is made or given and binds those parties or persons jointly and severally:

AR380745D

23/08/2018 \$96.10 173

8

- 8.8 a reference to a statute, code or other law includes regulations and other instruments made under it and includes consolidations, amendments, re-enactments or replacements of any of them;
- 8.9 a recital, schedule, annexure or description of the parties forms part of this Agreement;
- 8.10 if an act must be done on a specified day that is not a Business Day, the act must be done instead on the next Business Day;
- 8.11 if an act required to be done under this Agreement on a specified day is done after 5.00pm on that day in the time zone in which the act is performed, it is taken to be done on the following day;
- 8.12 a party that is a trustee is bound both personally and in its capacity as trustee;
- 8.13 a reference to an authority, institution, association or body ("original entity") that has ceased to exist or been reconstituted, renamed or replaced or whose powers or functions have been transferred to another entity, is a reference to the entity that most closely serves the purposes or objects of the original entity;
- 8.14 headings and the provision of a table of contents are for convenience only and do not affect the interpretation of this Agreement.

9

AR380745D

EXECUTED as an agreement under Division 2 of Part 9 of the Act.

SIGNED SEALED AND DELIVERED by the Manager Statutory Planning and Building Services on behalf of CASEY CITY COUNCIL pursuant to the power delegated to that person by an Instrument of Delegation in the presence of:

Witness

Elle Dewacht

Print Name

EXECUTED by **FRONTLINK PTY LTD ACN 074 034 496** by its duly appointed attorney who is an authorised substitute attorney of Frontlink Pty Ltd's attorney Australand Residential No. 156 Pty Ltd (formerly known as Australand Industrial No. 156 Pty Ltd and appointed pursuant to power of attorney dated 14 September 2007) pursuant to power of attorney dated 27 February 2017 and at the date of execution he/she has received no notice of revocation of the power of attorney in the presence of:

Witness

TODD HYLAND

Witness name

Signature of attorney

Jice cim

Name of Attorney

Delivered by LANDATA®, timestamp 08/06/2023 11:23 Page 13 of

AR380745D

23/08/2018 \$96.10 173

Delivered by LANDATA®, timestamp 08/06/2023 11:23 Page 1 of 3 © State of Victoria. This publication is copyright. No part may be reproduced by any process except in accordance with the provisions of the Copyright Act 1968 (Cth) and for the purposes of Section 32 of the Sale of Land Act 1962 or pursuant to a written agreement. The information is only valid at the time and in the form obtained from the LANDATA® System. None of the State of Victoria, LANDATA®, Secure Electronic Registries Victoria Pty Ltd (ABN 86 627 986 396) as trustee for the Secure Electronic Registries Victoria Trust (ABN 83 206 746 897) accept responsibility for any subsequent release, publication or reproduction of the information.

pplication to Record Notification

Section 201UB Planning and Environment Act 1987 Use to notify the Registrar of land subject to GAIC

Privacy Collection Statement: The information from this form is collected by the Registrar of Titles and is used for the purpose of maintaining publicly searchable registers and indexes.



Read this before you start

- Fill page 1 online
- Print form single sided
- Sign with a blue or black pen

Purpose

The Growth Areas Authority applies to the Registrar of Titles to record a notification on the folio(s) of the Register described at item 1 that a growth areas infrastructure contribution may be payable.

What land is subject to GAIC? 1.

Land Title 1

Volume	Falio
Land Title 2	•
Volume	Folio
Other Land Titles	
soo alloo	d listing

Does the lodging party have a customer code?

No Go to question 5

What is the customer code?

Reference

14273H

0/10/5935

Lodging party details

Lodging party

Yes

5.

Given Name(s)

Family Name/

CAA

Phone 03 9651 9600

No. Level 29 street 35 Collins St

suburb Melbourne Postcode 300.0

2. Signature/s

Growth Area Authority

& PETER SEAMER

Name of Signatory

3. Date (dd/mm/yyyy)

28/06/2010

You may lodge this form in two ways:

1. In person

Level 9, 570 Bourke Street Melbourne 3000

2. By mail

P.O. Box 500 East Melbourne 3002

AH336996N

01/07/2010 \$0

Val/Eal	Vol/Fol	Val/Eal	Vol/Fol	VollEd	Vol/Col	\/al/[a]
Vol/Fol 2653/464		Vol/Fol 8926/757		Vol/Fol	Vol/Fol	Vol/Fol
	8460/840		9400/606	9573/296	9768/698	10287/865
2739/613	8499/602	8958/110	9400/607	9573/297	9769/001	10310/687
3351/178	8499/603.	9019/664	9400/608	9573/298	9769/550	10335/090
3431/066	8499/604	9041/695	9400/609	9573/299	9769/551	10346/417
3451/097	8499/605	9041/696	9409/902	9573/300	9769/552	10346/420
3494/753	8510/612	9047/508	9412/866	9573/301	9769/553	10353/885
3498/413	8510/613	9047/509	9418/330	9584/888	9769/554	10354/868
3529/743	8525/626	9068/407	9434/235	9584/889	9769/555	10354/869
3659/736	8525/627	9068/408	9441/095	9584/890	9769/556	10364/835
4024/689	8535/846	9068/410	9441/096	9584/891	9769/558	10387/819
4120/995	8559/003	9068/411	9441/097	9584/892	9769/559	10392/883
4144/695	8570/377	9068/412	9441/098	9584/894	9792/811	10392/884
4317/220	8574/170	9068/413	9441/099	9589/589	9797/850	10467/987
		9091/159	9445/613	9603/847	9818/407	10487/907
4643/431	8574/171					
5244/653	8589/156	9091/160	9459/267	9603/848	9818/408	10515/166
5378/559	8590/053	9091/161	9464/464	9603/849	9818/409	10515/167
5419/739	8618/945	9091/162	9464/465	9603/850	9818/410	10529/857
5623/570	8618/946	9091/163	9464/466	9613/003	9818/411	10529/858
5861/083	8618/947	9091/164	9464/467	9613/004	9818/413	10529/859
5879/798	8618/948	9091/167	9464/468	9613/006	9818/414	10529/860
5897/243	8618/949	9091/168	9464/469	9613/007	9818/415	10529/861
6153/539	8618/950	9091/169	9464/470	9622/089	9818/416	10533/550
6268/567	8645/296	9091/170	9464/472	9622/479	9818/417	10548/571
6313/505	8645/297	9091/171	9464/477	9630/985	9823/781	10555/205
6588/458	8645/298	9091/172	9464/478	9630/988	9828/775	10558/952
6828/581	8645/299	9156/474	9464/479	9637/198	9829/168	10559/138
6850/889	8645/300	9162/231	9472/647	9637/199	9829/169	10559/139
7016/149	8645/301	9162/233	9505/016	9637/200	9829/170	10578/614
7241/131	8645/302	9162/235	9506/354	9645/118	9829/171	10591/667
7297/320	8645/303	9162/236	9506/355	9645/119	9829/172	10591/669
7649/106	8645/304	9162/239	9506/356	9646/711	9829/173	10631/394
7721/063	8693/465	9164/126	9506/357	9653/943	9847/761	10631/395
8060/150	8693/466	9212/048	9506/358	9670/430	9850/172	10631/396
8105/076	8693/467	9281/403	9506/359	9670/431	9850/173	10643/019
8139/039	8693/468	9281/404	9506/360	9679/020	9891/057	10643/020
8139/040	8693/469	9281/405	9506/361	9679/022	9904/374	10662/609
8139/041	8693/470	9302/167	9511/336	9679/031	9911/058	10662/610
8139/041	8695/978	9307/840	9512/652	9690/926	9943/887	10668/112
8139/043	8716/634	9310/362	9512/655	9690/928	9943/888	10684/297
8139/044	8716/635	9317/264	9530/273	9690/929	9947/688	10684/298
8158/838	8716/636	9317/265	9531/535	9690/930	9947/689	10699/832
8164/741	8716/637	9317/266	9536/875	9692/053	9951/963	10699/833
8167/220	8733/753	9317/267	9536/876	9702/195	9961/562	10703/758
8182/120	8756/899	9317/269	9538/957	9706/679	9968/697	10703/759
8223/415	8776/891	9320/510	9546/805	9717/080		10710/963
8255/346	8776/892	9320/987	9546/806	9717/081		10710/964
8268/078	8795/871	9327/702	9546/807	9717/082		10728/731
8294/528	8810/831	9327/703	9546/808	9723/056		10728/732
8319/753	8817/127	9327/704	9546/809	9764/061		10731/092
8322/627	8831/247	9327/706	9547/026	9764/062		10743/778
8322/628	8833/446	9329/578	9547/027	9764/063		10803/208
8413/375	8844/913	9332/136	9547/028	9764/064		10817/497
8413/376	8889/375	9379/582	9547/030	9764/065		10817/498
8426/111	8900/410	9394/598	9550/779	9764/066		10817/864
8451/208	8901/079	9400/604	9573/295	9768/697	10276/986	10820/364

AH336996N

01/07/2010 \$0 201UB

```
Vol/Fol
         Vol/Fol
                    Vol/Fol
10821/506 11134/054 11198/849
10821/507 11134/056 11198/850
10822/764 11141/164 11198/851
10822/765 11144/531 11198/852
10825/741 11157/739 11198/853
10844/147 11166/738 11198/854
10844/148 11183/432 11198/855
10850/362 11183/433 11198/856
10850/363 11183/434 11198/857
10858/584 11184/928 11198/858
10858/585 11188/439 11198/859
10879/860 11188/800 11198/860
10891/490 11188/801 11198/861
10891/491 11188/802 11198/862
10893/012 11188/815 11198/863
10893/013 11189/027 11198/864
10893/908 11189/028 11198/865
10893/909 11189/076 11198/866
10898/975 11191/050 11198/867
10898/976 11191/089
10919/796 11192/901
10928/419 11192/902
10928/421 11192/903
10931/283 11192/904
10931/286 11192/949
10936/546 11192/950
10938/477 11196/320
10939/559 11196/321
10947/739 11196/322
10947/835 11196/323
10961/299 11196/324
10978/465 11196/325
10983/580 11196/326
10995/818 11196/327
11018/870 11196/328
11018/871 11196/329
11036/793 11196/330
11036/794 11196/331
11041/313 11196/332
11049/193 11196/333
11049/194 11196/334
11054/791 11196/335
11062/880 11196/336
11067/255 11196/337
11068/855 11196/338
11072/660 11196/339
11085/720 11196/340
11100/896 11196/341
11105/203 11196/342
11105/204 11196/343
11117/311 11196/344
11117/312 11196/345
11127/035 11198/846
```

11134/051 11198/847 11134/053 11198/848



Department of Environment, Land, Water & Planning

Electronic Instrument Statement

Copyright State of Victoria. No part of this publication may be reproduced except as permitted by the Copyright Act 1968 (Cth), to comply with a statutory requirement or pursuant to a written agreement. The information is only valid at the time and in the form obtained from the LANDATA REGD TM System. None of the State of Victoria, its agents or contractors, accepts responsibility for any subsequent publication or reproduction of the information.

The Victorian Government acknowledges the Traditional Owners of Victoria and pays respects to their ongoing connection to their Country, History and Culture. The Victorian Government extends this respect to their Elders, past, present and emerging.

Produced 08/06/2023 11:22:31 AM

Status Registered Dealing Number AU144110T

Date and Time Lodged 16/03/2021 06:32:50 PM

Lodger Details

Lodger Code 17223H Name MADDOCKS

Address Lodger Box Phone Email

Reference

TGM:7983105.001 - S1

APPLICATION TO RECORD AN INSTRUMENT

Jurisdiction VICTORIA

Privacy Collection Statement

The information in this form is collected under statutory authority and used for the purpose of maintaining publicly searchable registers and indexes.

Estate and/or Interest

FEE SIMPLE

Land Title Reference

4024/689

Instrument and/or legislation

RECORD - AGREEMENT - SECTION 173 Planning & Environment Act - section 173

Applicant(s)

Name CASEY CITY COUNCIL

Address

Street Number 0

Street Name PATRICK NORTHEAST

Street Type DRIVE

Locality NARRE WARREN

State VIC Postcode 3805

Additional Details





Department of Environment, Land, Water & Planning

Electronic Instrument Statement

Refer Image Instrument

The applicant requests the recording of this Instrument in the Register.

Execution

- 1. The Certifier has taken reasonable steps to verify the identity of the applicant or his, her or its administrator or attorney.
- 2. The Certifier holds a properly completed Client Authorisation for the Conveyancing Transaction including this Registry Instrument or Document.
- 3. The Certifier has retained the evidence supporting this Registry Instrument or Document.
- 4. The Certifier has taken reasonable steps to ensure that this Registry Instrument or Document is correct and compliant with relevant legislation and any Prescribed Requirement.

Executed on behalf of CASEY CITY COUNCIL
Signer Name KRISTIN RICHARDSON
Signer Organisation PARTNERS OF MADDOCKS

Signer Role AUSTRALIAN LEGAL PRACTITIONER

Execution Date 16 MARCH 2021

File Notes:

NIL

This is a representation of the digitally signed Electronic Instrument or Document certified by Land Use Victoria.

Statement End.



Imaged Document Cover Sheet

The document following this cover sheet is an imaged document supplied by LANDATA®, Secure Electronic Registries Victoria.

Document Type	Instrument
Document Identification	AU144110T
Number of Pages	32
(excluding this cover sheet)	
Document Assembled	

Copyright and disclaimer notice:

© State of Victoria. This publication is copyright. No part may be reproduced by any process except in accordance with the provisions of the Copyright Act 1968 (Cth) and for the purposes of Section 32 of the Sale of Land Act 1962 or pursuant to a written agreement. The information is only valid at the time and in the form obtained from the LANDATA® System. None of the State of Victoria, LANDATA®, Secure Electronic Registries Victoria Pty Ltd (ABN 86 627 986 396) as trustee for the Secure Electronic Registries Victoria Trust (ABN 83 206 746 897) accept responsibility for any subsequent release, publication or reproduction of the information.

The document is invalid if this cover sheet is removed or altered.

© State of Victoria. This publication is copyright. No part may be reproduced by any process except in accordance with the provisions of the Copyright Act 1968 (Cth) and for the purposes of Section 32 of the Sale of Land Act 1962 or pursuant to a written agreement. The information is only valid at the time and in the form obtained from the LANDATA® System. None of the State of Victoria, LANDATA®, Secure Electronic Registries Victoria Pty Ltd (ABN 86 627 986 396) as trustee for the Secure Electronic Registries Victoria Trust (ABN 83 206 746 897) accept responsibility for any subsequent release, publication or reproduction of the information.

CASEY.VIC.GOV.AU



Agreement under Section 173 of the Planning and Environment Act 1987



Date # 193 /2021

Subject Land: 1/1275 Pound Road, Clyde North "Honour Village Estate"

Purpose of Agreement: WIK for Infrastructure Projects, Land Projects and P.O.S.

Casey City Council

and

Frontlink Pty Ltd



Contents

1.	Definitions	4
2.	Interpretation	7
3.	Purposes of and reasons for this Agreement	8
4.	Agreement required	8
5	-Payment-of-Development-Infrastructure Levy	<u>8</u>
6.	Works In Kind – Infrastructure Projects	9
7	-Land Projects and Open-Space Land	12
8.	Specific obligations	14
9.	Parties' acknowledgments	15
10.	Acknowledgement by the Parties	15
11.	Owner's further obligations	15
12.	Agreement under Section 173 of the Act	17
13.	Owner's Warranties	17
14.	Successors in title	17
15.	General matters	17
16.	GST	18
17.	Dispute Resolution	18
18.	GAIC	19
19.	Commencement of Agreement	
21.	Ending of Agreement	19
Schedul	e 1	21
	e 2	
	e 3	
	e 4	
Schedul	e 5	28
Schedul	e 6	29
Schedul	e 7	30



Agreement under Section 173 of the Planning and Environment Act 1987



Dated = 1 = 3 / 2021

Parties

Name	Casey City Council
Address	Municipal Offices, Bunjil 2 Patrick Northeast Drive, Narre Warren Victoria
Short name	Council
Name	Frontlink Pty Ltd ACN 074 034 496
Address	80 Clarendon Street, Southbank, Victoria
Short name	Owner

Background

- A. Council is the responsible authority for the Planning Scheme. Council is also the Collecting Agency and the Development Agency under the Development Contributions Plan.
- B. Council enters into this Agreement in its capacity as the responsible authority and in so far as it is able to do so, as the Collecting Agency and the Development Agency under both the Clyde North DCP and the Clyde DCP.
- C. The Owner is or is entitled to be the registered proprietors of the Subject Land. Frontlink Pty Ltd owns the Subject Land and enters into this Agreement as Trustee for Natalie Mondous Family Trust ABN 25 154 256 300
- D. The Clyde North DCP applies to the Subject Land. It specifies the development contributions required to be paid by those developing land within the area covered by the Development Contributions Plan. Certain of the Infrastructure Projects are also funded by the Clyde DCP.
- E. The Owner has asked Council for permission to carry out the Infrastructure Projects, and Council has agreed, in return for a credit against the Owner's obligation to pay the Development Infrastructure Levy.
- F. Council has offered, and the Owner has accepted, for the Land Projects to vest or transfer to Council in return for a cash reimbursement having regard to the availability of funds in the Clyde North DCP. For the avoidance of doubt, Council has already acknowledged that there are sufficient funds in the Clyde North DCP for the Immediate Land Projects to be subject to a cash reimbursement.



- G. Council has agreed to allow the Owner to transfer or vest the Open Space Land in Council in return for a Credit against the Owner's obligation under clause 53.01 of the Planning Scheme to make the Public Open Space Contribution.
- H. The terms and conditions for the matters set out in Background E, F and G are set out in this Agreement.
- I. The Owner enters into this Agreement in satisfaction of Condition 9 of Planning Permit
 PInA00048/16-issued-on-27-April-2017.

The Parties agree:

1. Definitions

In this Agreement unless the context admits otherwise:

Act means the Planning and Environment Act 1987.

Actual Cost of Construction means the actual price of a contract in respect of the delivery of the Infrastructure Project including all project design and investigation and project and program management fees as detailed in the relevant Preliminary Estimate of Development Costs contained in the relevant Development Contributions Plan.

Agreed Land Value means the Agreed Land Value specified in Schedule 3.

Agreed Project Value means the amount specified in Schedule 2 (plus Indexation) or the Actual Costs of Construction, whichever is the lesser or any other amount which has been specifically agreed to in writing by Council.

Agreement means this Deed as amended from time to time.

Approved Plans means the plans and specifications of the Infrastructure Projects approved by Council under clause 6.4 of this Agreement.

Certificate of Practical Completion means a certificate in writing prepared by Council (or VicRoads where applicable) stating that an Infrastructure Project has been completed to the satisfaction of Council and VicRoads (where applicable).

Collecting Agency and Development Agency have the same meaning as in the Clyde North DCP and the Clyde DCP.

Consent Fee means a fee payable by the Owner to Council for deciding whether to give consent for anything this Agreement provides must not be done without Council's consent, and which is payable at the rate of:

- (a) \$325.80 if paid within 12 months from the date that this Agreement commences; or
- (b) \$325.80 plus Indexation if paid at any time after 12 months from the date that this Agreement commences.

Construction Procedures means the procedures set out in Schedule 1 of this Agreement.

Credit means a credit in the amount of, or part of, the Agreed Project Value for the relevant Infrastructure Project or the Indexed value of the Other Land Project, as the case may be, against the amount of the Development Contribution Levy that the Owner is obliged to pay



for the Subject Land under this Agreement and the Clyde North Development Contributions Plan.

Current Address means:

- (a) for Council, the address shown on page one of this Agreement, or any other address listed on Council's website; and
- (b) for the Owner, the address shown on page one of this Agreement or any other address provided by the Owner to Council for any purpose relating to the Subject Land.

Current Email means:

- (a) for Council, caseycc@casey.vic.gov.au, or any other email address listed on Council's website: and
- (b) for the Owner, any email address provided by the Owner to Council for the express purpose of electronic communication regarding this Agreement.

Defects Liability Period means the period of 12 months from the issue of a Certificate of Practical Completion for an Infrastructure Project.

Designs means detailed design and engineering plans and specifications of an Infrastructure Project.

Development Infrastructure Levy has the same meaning as in the Clyde North Development Contributions Plan. In this Agreement subject to clause 5.4, it means the levy payable per developable hectare at the rate specified in the Clyde North Development Contributions Plan for the Subject Land.

Development Contributions Plan (or DCP) means either the Clyde North Development Contributions Plan dated August 2011, as amended from time to time, being an incorporated document in the Planning Scheme or the Clyde Development Contributions Plan dated October 2014, as amended from time to time, also being an incorporated document in the Planning Scheme, as appropriate.

EMLevy means the Melbourne Strategic Assessment Environmental Mitigation Levy under the *Melbourne Strategic Assessment (Environment Mitigation Levy) Act 2020.*

Endorsed Plan means the plan endorsed with the stamp of Council from time to time as the plan forming part of the Planning Permit.

Equalisation Payment means the amount calculated in accordance with Schedule 4 described as the equalisation payment required to be paid by the Owner or Council as the case may be. This amount is calculated by reference to the percentage difference between:

- (a) the area of Open Space Land that the Owner is required to transfer to or vest in Council under this Agreement, the Clyde North Development Contributions Plan or the PSP as relevant, or a condition on a planning permit in respect of the Subject Land; and
- (b) the public open space contribution that the Owner is required to make under clause 53.01 of the Planning Scheme.

GAIC means the Growth Areas Infrastructure Contribution under the Act.



Immediate Land Project means a Land Project specified in Schedule 3.

Indexation (or **Index** or **Indexed**) means periodic adjustment of an amount carried out in accordance with the method and on the date which are specified in the Clyde North Development Contributions Plan and the Clyde Development Contributions Plan as appropriate.

Infrastructure Project means the projects specified in Schedule 2 of this Agreement.

Inherent GAIC Liability means the current or future liability of the Subject Land for GAIC upon the happening of a GAIC event as defined and described in the Act.

Land Project means a land project applicable to the Subject Land under the Clyde North DCP other than Open Space Land.

Landscape Components means the soft and hard landscaping components of an Infrastructure Project or Open Space Land and includes all tree and shrub planting, grass seeding or turf, paving, bollards, watering systems and the like.

Landscape Maintenance Period means the maintenance of the Landscape Components for the period of 24 months from the issue of a Certificate of Practical Completion for an Infrastructure Project or Open Space Land.

Localised Infrastructure means works, services or facilities necessitated by the subdivision or development of land including but not limited to provision of utility services such as water supply, stormwater drainage, sewerage, gas and electricity services, telecommunications infrastructure and local roads, bridges, culverts and other water crossings, any required associated traffic control measures and devices. For the purposes of this Agreement, Localised infrastructure does not include the infrastructure that is included in a Development Contributions Plan or other infrastructure that is in the nature of regional or state infrastructure.

Lot means a lot on the Endorsed Plan.

Open Space Land means the land for passive open space as set out in Schedule 4.

Other Land Project means a Land Project other than an Immediate Land Project.

Owner means the persons or a person registered or entitled from time to time to be registered by the Registrar of Titles as proprietor or proprietors of an estate in fee simple of the Subject Land or any part of it and includes a Mortgagee-in-possession.

Owner's obligations includes the Owner's specific obligations and the Owner's further obligations.

Party or parties means the parties to this Agreement but does not include a person who has transferred or otherwise disposed of all of their interests in the Subject Land.

Planning Permit means the planning permit(s) specified in Schedule 7 authorising the use and / or development of the Subject Land in accordance with the Endorsed Plan.

Planning Scheme means the Casey Planning Scheme and any other planning scheme that applies to the Subject Land.

PSP means the Clyde North Precinct Structure Plan.



Provision Trigger means the provision trigger or milestone specified in Schedule 2 or Schedule 3 or Schedule 4 as the case may be.

Public Infrastructure Plan means a plan labelled 'Public Infrastructure Plan' approved from time to time by Council under the Planning Permit.

Registrar has the same meaning as the Transfer of Land Act 1958.

Residential Lot-means-a lot-created as a result-of-the subdivision of the Subject Land which in the opinion of Council acting reasonably is of a size and dimension such that it is intended to be developed as a housing lot without further subdivision.

Road 42 means Road 42 identified on the Public Infrastructure Plan and being the local east west road shown immediately to the north of Immediate Land Project designated OS-02 in Schedule 3 and the school designated State Secondary School 7 – 12 in Plan 2 of the Clyde North DCP.

Satisfaction Fee means a fee payable by the Owner to Council for determining whether any one of the Owners obligations has been undertaken to Council's satisfaction, or for deciding whether to give consent for anything this Agreement provides must not be done without Council's consent, and which is payable at the rate of:

- (a) if paid within 12 months of the date this Agreement commences, \$325.80; or
- (b) if paid at any time after 12 months of the date this Agreement commences, \$325.80 plus Indexation.

Schedule means a schedule to this Agreement.

Stage means a specified stage of the development of the Subject Land as identified in any staging plan forming part of plans endorsed under the Planning Permit.

Statement of Compliance means a Statement of Compliance under the Subdivision Act 1988.

Subject Land means the land listed in Schedule 5 of this Agreement and any reference to the Subject Land includes any lot created by the subdivision of any lot comprising the Subject Land or any part of it.

Total Agreed Land Value means the total amount of the Agreed Land Value of all Immediate Land Projects as specified in Schedule 3.

Wetlands Reserve means the waterway / drainage reserve / wetlands on the Subject Land generally in accordance with the PSP and Public Infrastructure Plan.

2. Interpretation

In this Agreement unless the context admits otherwise:

- 2.1 the singular includes the plural and vice versa;
- 2.2 a reference to a gender includes all genders;



- a reference to a person includes a reference to a firm, corporation or other corporate body and that person's successors in law;
- 2.4 any agreement, representation, warranty or indemnity by 2 or more persons (including where 2 or more persons are included in the same defined term) binds them jointly and severally;
- 2.5 a term used has its ordinary meaning unless that term is defined in this Agreement. If a term is not defined in this Agreement and it is defined in the Act, it has the meaning as defined in the Act;
- a reference to an Act, regulation or the Planning Scheme (including any incorporated document)-includes any Act, regulation or amendment amending, consolidating or replacing the Act, regulation or Planning Scheme (including any incorporated document);
- 2.7 the Background forms part of this Agreement;
- 2.8 the Owner's obligations take effect as separate and several covenants which are annexed to and run at law and equity with the Subject Land; and
- any reference to a clause, page, condition, attachment or term is a reference to a clause, page, condition, attachment or term of this Agreement.

3. Purposes of and reasons for this Agreement

The Parties acknowledge and agree that the purposes of and reasons for this Agreement are to:

- 3.1 record the terms and conditions on which the Owner will undertake the Infrastructure Projects
- 3.2 record the terms and conditions on which the Owner will transfer to or vest in Council the Land Projects
- 3.3 record the terms and conditions on which the Owner will transfer to or vest in Council the Open Space Land; and
- 3.4 achieve and advance the objectives of planning in Victoria and the objectives of the Planning Scheme in respect of the Subject Land.

4. Agreement required

Subject to clause 21, the Parties agree that this Agreement will continue to be required until the Owner has complied with all of the Owner's obligations.

5. Payment of Development Infrastructure Levy

The Parties agree that:

- 5.1 subject to clause 5.3 the Owner is required to pay the Development Infrastructure Levy in cash on a stage-by-stage basis subject to -
 - 5.1.1 the Owner's entitlement to a Credit and



5.1.2 the provisions of this Agreement;

- 5.2 any component of the Development Infrastructure Levy in respect of the Subject Land which is not offset by an entitlement to a Credit must be paid to Council prior to the issue of the Statement of Compliance for the next stage of the subdivision of the Subject Land.
- the Development Infrastructure Levy payable by the Owner in respect of those Stages of development under the Planning Permit for which it seeks a Statement of Compliance under the Subdivision Act_1988 prior to 1 July_2021 is to be adjusted so that, instead of the amount required to be paid in accordance with the Clyde North DCP, the Development Infrastructure Levy is to be recalculated so as to incorporate and take into account the Agreed Land—Values as the values for the Immediate Land Projects comprised in the Clyde North DCP.
- for the Stages of development of the Subject Land referenced in the Planning Permit in respect of which a Statement of Compliance is issued after 1 July 2021, the Development Infrastructure Levy payable is to be in accordance with clause 5.5.
- for the purpose of the subsequent periodic re-calculation of the Development Infrastructure Levy at least in respect of the Subject Land under the Clyde North Development Contributions Plan, Council:
 - 5.5.1 will fix the land values for all completed land projects (other than the Immediate Land Projects) in the Clyde North Development Contributions Plan as at the land value used to calculate the levy as at 1 July 2020;
 - 5.5.2 will fix the land values of the Immediate Land Projects at the Agreed Land Value;
 - 5.5.3 may continue to Index any Infrastructure Project in accordance with the Development Contributions Plan; but
 - 5.5.4 will fix the cost of each Infrastructure Project at the Agreed Project Value upon the issued of a Certificate of Practical Completion of that Infrastructure Project in accordance with this Agreement.
- for the purpose of clause 5.5, a land project is *completed* when the land project has either vested in Council or the relevant owner of that land project has agreed to vest the land project in Council for a fixed land value.

6. Works In Kind – Infrastructure Projects

6.1 Owner to carry out Infrastructure Project

The Owner covenants and agrees that, subject to clause 6.2 unless the Owner has been notified in writing by Council that an Infrastructure Project is to be delivered by a third party or Council, the Owner must:

- (a) carry out and construct each Infrastructure Project specified in Schedule 2 in accordance with the Approved Plans;
- (b) prior to the Provision Trigger identified in Schedule 2; and
- (c) for the Agreed Project Value.



6.2 Access for Infrastructure Project

Where the land related to an Infrastructure Project has been vested in or transferred to Council prior to the Provision Trigger for that Infrastructure Project, the Owner and Council must use their best endeavours to enter into an agreement on reasonable terms to provide for access to that land to allow the undertaking of the Infrastructure Project.

6.3 Payment of Agreed Project Value

The Owner acknowledges and agrees that where an Infrastructure Project is provided by the Owner, the Agreed Project Value will be paid -

- (a) first as a Credit against the Owner's liability to pay the Development Infrastructure Levy -
 - (i) in any manner described in and set out in Schedule 2;and
 - (ii) at the time set out in Schedule 2
 - and then upon the exhaustion of any Credit -
- (b) as a cash payment to the Owner (where the Agreed Project Value is greater than the Owner's total liability to pay the Development Infrastructure Levy).

6.4 Design and construction of Infrastructure Projects

The Owner agrees that, except with the prior written consent of Council:

- 6.4.1 the Owner will, at its cost, prepare the plans and specifications of each Infrastructure Project and submit those plans and specifications to Council for approval;
- 6.4.2 the plans and specifications must:
 - (a) be to the satisfaction of Council and the Development Agency:
 - (b) comply with any relevant standard in the relevant Development Contributions Plan; and
 - (c) comply with any conditions or requirements of any relevant planning permit or the Planning Scheme;
- 6.4.3 approval of the Designs by Council and the Development Agency will be reflected in a set of plans and specifications endorsed by Council as the Approved Plans;
- 6.4.4 the Owner will obtain all necessary permits and approvals for the Infrastructure Projects;
- 6.4.5 prior to entering into any contract for the Infrastructure Projects, the Owner will submit to Council for approval:
 - (a) information as requested by Council which is sufficient for Council to satisfy itself that the price of the contract is a competitive price;
 - (b) a copy of the detailed cost schedules including quantities, unit rates and identification of any provisional items; and



- (c) a copy of the proposed construction program;
- 6.4.6 in carrying out the Infrastructure Projects, the Owner must provide for the protection of people and property in accordance with appropriate occupational health and safety plans and practices; and
- 6.4.7 the Owner will:
 - (a) construct-the-Infrastructure Projects in accordance with the Approved Plans
 to the satisfaction of Council unless Council has approved in writing a
 variation from the Approved Plans; and
 - (b) comply with the Construction Procedures.

6.5 Certificate of Practical Completion

The Owner covenants and agrees that:

- 6.5.1 the issue of a Certificate of Practical Completion by Council in its capacity as Development Agency is subject to compliance with this Agreement and the Construction Procedures; and
- 6.5.2 following the issue of a Certificate of Practical Completion, the Owner:
 - (a) must provide Council with a copy of any maintenance information, operational manual or other material which is reasonably required for the ongoing operation and maintenance of the Infrastructure Project;
 - (b) must provide a copy of any certificate, consent or approval required by any authority for the carrying out, use or occupation of the Infrastructure Project;
 - is responsible for the maintenance of the Landscape Components in good order, condition and repair to the satisfaction of Council for the Landscape Maintenance Period; and
 - (d) is responsible for the repair of any defects during the Defects Liability Period.

6.6 Credit

The Parties agree that:

- upon the issue of a Certificate of Practical Completion in respect of any particular Infrastructure Project, the Owner will be entitled to a Credit for that Infrastructure Project in the amount of the Agreed Project Value as described in Schedule 2;
- 6.6.2 upon the provision of a Credit and or payment to the Owner in respect of an Infrastructure Project, Council's obligations to the Owner in respect of that Infrastructure Project are complete but the Owner's obligations for maintenance and repair of defects under this Agreement remain;.
- 6.6.3 where pursuant to clause 6.6.1 a Credit is due to the Owner in respect of one or more Infrastructure Projects, the Owner shall not be required to pay the Development Infrastructure Levy payable in accordance with the Clyde North Development Contributions Plan and this Agreement to the extent of the Credit that is due to the Owner; and



6.6.4 At the time of the issue of a Statement of Compliance for the final Stage of the development of the Subject Land, Council must pay the Owner a cash amount to the extent that the Agreed Project Value is greater than the Owner's total liability to pay the Development Infrastructure Levy for the Subject Land.

7. Land Projects and Open Space Land

7.1 Immediate Land Projects

- 7.1.1 Council and the Owner acknowledge and agree that each Immediate Land Project is to be provided to Council by way of vesting each Immediate Land Project in Council by the creation of reserves for the relevant purposes as identified by Council pursuant to the process set out in section 35 of the Subdivision Act 1988 as soon as reasonably practicable.
- 7.1.2 The Owner must at its cost (including SPEAR lodgement costs) prepare the plan(s) of subdivision under section 35 of the *Subdivision Act 1988* on behalf of Council and Council must subject to the usual requirements as relevant expeditiously certify that or those plan(s) of subdivision once submitted on the process known as "SPEAR".
- 7.1.3 The parties must co-operate with each other to enable prompt lodgement of the plan(s) of subdivision prepared under this clause 7.1 including but not limited to signing all documents and doing all things reasonably necessary to facilitate lodgement.
- 7.1.4 Council must pay the Owner in cash the Total Agreed Land Value within 90 days of Council receiving the notification by the Registrar of Titles of the vesting of the last of the parcels comprising the Immediate Land Projects in Council.
- 7.1.5 Council and the Owner acknowledge and agree that any works or servicing which would normally be undertaken prior the vesting of any of the Immediate Land Projects in Council will be undertaken by the Owner after the vesting of the Immediate Land Project in Council in accordance with the requirements of the relevant Stage. The parties agree that purpose of this clause 7.1.5 is to enable prompt vesting of the Immediate Land Projects.
- 7.1.6 For the avoidance of doubt, the parties agree that the Owner may prepare one or more than one plan to vest the Immediate Land Projects in Council and in any order as long as it is consistent with this Agreement.
- 7.1.7 Nothing in this clause 7.1 shall operate to prevent the Owner from applying to Council to amend the order of the staging of the plans (including any re-certification of plans) for the Immediate Land Projects relative to the development of the Subject Land. Council must expeditiously consider any application to amend the order (including re-certification) to enable the Immediate Land Projects to precede any Stage of the development of the Subject Land and prompt vesting of the Immediate Land Projects.
- 7.1.8 The parties agree that any GAIC and EMLevy which is or may become payable in respect of an Immediate Land Project upon its provision to Council is to be paid by Council. For the avoidance of doubt, the Owner is responsible for all and any GAIC and EMLevy on any of its own land not being provided to Council.



7.2 Other Land Projects and Open Space Land

Council and the Owner covenant and agree that:

- 7.2.1 Subject to this Agreement, the Owner will transfer to or vest in Council any Other Land Project prior to or concurrent with the Stage in accordance with the Public Infrastructure Plan.
- 7.2.2 Subject to clause 7.2.3, Council-must pay the Owner in cash the Indexed value for the Other Land Project in accordance with the Clyde North DCP as at the day of the transfer or vesting. Payment must be made within 30 days of Council receiving notification by the Registrar of Titles of the vesting or transfer of the Other Land Project in Council.
- 7.2.3 Where there are insufficient funds available in the Clyde North DCP for the cash payment under clause 7.2.2, Council must give the Owner written notice at the time of the issue of a Statement of Compliance for the relevant Stage notifying the Owner that there are insufficient funds in the Clyde North DCP for the cash payment.
- 7.2.4 Upon receipt of written notice under clause 7.2.3, payment to the Owner for the Indexed value of the Other Land Project will be made:
 - (a) first as a Credit against the Owner's liability to pay the Development Infrastructure Levy for the Stage; and then
 - (b) as a cash payment to the Owner in accordance with clause 7.2.2 where there are sufficient funds available in the Clyde North DCP at the time of the issue of a Statement of Compliance for any subsequent Stage or otherwise as a Credit against the Owner's liability to pay the Development Infrastructure Levy for the subsequent Stage; and then
 - (c) immediately following the final Stage of the development of the Subject Land, as a cash payment to the Owner within 30 days of Council receiving notification by the Registrar of Titles of the vesting or transfer of the Other Land Project in Council where the Agreed Project Value is greater than the Owner's total liability to pay the Development Infrastructure Levy for the relevant Stage.

7.3 Landscaping of Open Space Land

- 7.3.1 The Owner covenants and agrees that all Open Space Land to be transferred to or vested in Council must be landscaped at the Owner's cost in accordance with any landscape masterplan and any subsequent detailed landscape construction plan approved under the Planning Permit in relation to the Subject Land to the satisfaction of Council prior to the land being vested in Council and the Landscape Components must then be maintained in good order and repair for the Landscape Maintenance Period.
- 7.3.2 The Parties agree that after the expiry of the Landscape Maintenance Period and the Defects Liability Period, maintenance of the works and repair of any defects in respect of the Open Space Land, as the case may be becomes the responsibility of Council.



8. Specific obligations

8.1 Public Infrastructure Plan

The Owner covenants and agrees that subject to this Agreement, the Owner will comply with and implement any Public Infrastructure Plan.

8.2 Provision of Road 42

The Owner must at its cost in each and every respect complete construction of Road 42 as a local access road by 30_June 2023 or such other date as is agreed with Council.

8.3 Open Space Land and Equalisation Payment

Council and the Owner covenant and agree that subject to this Agreement:

- 8.3.1 the Owner will vest in Council the Open Space Land specified in Schedule 4 prior to the Provision Trigger identified in Schedule 4;
- 8.3.2 Council will pay to the Owner the Equalisation Payment specified in Schedule 4 prior to the Provision Trigger identified in Schedule 4; and
- 8.3.3 upon complying with clause 8.3.1, the Owner has fulfilled its obligation in relation to the Subject Land under the Planning Scheme in relation to the Open Space Land.

8.4 Condition 48 of Planning Permit

Despite any provision in this Agreement that may be to the contrary, Council acknowledges and agrees that the Owner is not required to undertake the servicing or works referred to in condition 48 of Planning Permit PlnA00048/16 issued on 27 April 2017 in relation to the Immediate Land Project designated OS02 in the Clyde North DCP and is relieved of all obligations under that condition for that Immediate Land Project.

8.5 Co-Operation

Council and the Owner must co-operate to make any necessary changes to the Planning Permit, Public Infrastructure Plan, Endorsed Plans or staging of any plans including plans of subdivision (including but not limited to allowing for immediate vesting of the Immediate Land Projects and Wetlands Reserve, if applicable) as may be reasonably necessary to give effect to this Agreement or to make those documents consistent with this Agreement.

8.6 Wetlands Reserve

- 8.6.1 The parties acknowledge that Council has provided its in-principal support for the rezoning of the Wetlands Reserve to Urban Floodway Zone. For the avoidance of doubt, this does not imply or require that Council will act as Planning Authority for the purposes of any such rezoning.
- 8.6.2 Council must produce to the Owner within 7 days of being requested to do so, written confirmation to the satisfaction of the Owner as to its support under clause 8.6.1.
- 8.6.3 Subject to the execution of this Agreement and the completion of all other normal requirements prerequisite to the certification of plans, Council must expeditiously process the certification of any plan(s) of subdivision for seeking to subdivide the Subject Land to create a lot, reserve or otherwise for the Wetlands Reserve (subject to the consent of Melbourne Water) pursuant to the process set out in s 35 of the Subdivision Act 1988.



9. Parties' acknowledgments

9.1 Agreed Land Value

The Parties agree that:

- 9.1.1 the Agreed Land Value replaces the market value and any other method of calculating compensation payable to a person under the Land Acquisition and Compensation Act 1986 and the Act in respect of Land Project; and
- 9.1.2 upon payment being made in accordance with this Agreement whether as a monetary amount or by a Credit in respect of the Agreed Land Value or any other amount agreed to be paid under this Agreement in respect of any land, no other compensation is payable for the effect of severance or for solatium as those terms or concepts are understood in the context of the Land Acquisition and Compensation Act 1986 or for any other category of or form of loss or compensation in respect of Land Project.

9.2 Agreed Land Value composition

The Owner and Council agree that the Agreed Land Value includes all transfer costs, costs of plans of subdivision, registration fees and the like or any other amount which has been specifically agreed to in writing by Council.

9.3 Environmental Assessment

The Owner agrees that that prior to vesting Open Space Land in Council, the Owner must provide Council with an environmental assessment prepared by a properly qualified environmental consultant that clearly and unequivocally states that the Open Space Land is suitable to be used and developed for purpose for which it is intended.

10. Acknowledgement by the Parties

The Parties acknowledge and agree that:

- 10.1.1 this Agreement relates only to infrastructure that is commonly funded by a development contributions plan and not Localised Infrastructure; and
- 10.1.2 compliance with the obligations of this Agreement does not relieve the Owner of any obligation imposed by Council or a Tribunal to provide Localised Infrastructure which obligation may be imposed as a requirement in a planning permit for the subdivision or development of the Subject Land.

11. Owner's further obligations

11.1 Notice and registration

The Owner must bring this Agreement to the attention of all prospective occupiers, purchasers, lessees, licensees, mortgagees, chargees, transferees and assigns.

11.2 Further actions

The Owner:



- 11.2.1 must do all things necessary to give effect to this Agreement;
- 11.2.2 consents to Council applying to the Registrar of Titles to record this Agreement on the certificate of title of the Subject Land in accordance with section 181 of the Act; and
- 11.2.3 agrees to do all things necessary to enable Council to do so, including:
 - (a) sign-any-further-agreement, acknowledgment or document; and
 - (b) obtain all necessary consents to enable the recording to be made.

11.3 Fees

Within 14 days of a written request for payment, the Owner must pay to Council any Satisfaction Fee reasonably owing in accordance with this Agreement.

11.4 Council's costs to be paid

Unless otherwise specified in this Agreement, each party must bear its own costs and expenses (including reasonable legal expenses) relating to this Agreement, including:

- 11.4.1 drafting, finalising, signing and recording this Agreement;
- 11.4.2 drafting, finalising and recording any amendment to this Agreement;
- 11.4.3 determining whether any of the Owner's obligations have been undertaken to Council's satisfaction; and
- 11.4.4 preparing, drafting, finalising and recording any document to give effect to the ending of this Agreement.

11.5 Time for giving consent

If Council makes a request for payment of:

- 11.5.1 a fee under clause 11.3; or
- 11.5.2 any costs or expenses under clause 11.4

the Parties agree that Council will not decide whether the Owners' obligation have been undertaken to Council's satisfaction, or whether to grant the consent sought, until payment has been made to Council in accordance with the request.

11.6 Interest for overdue moneys

- 11.6.1 The Owner must pay to Council interest at the same rate applied under section 172 of the *Local Government Act* 1989 and any amount due under this Agreement that is not paid by the due date.
- 11.6.2 If interest is owning, Council will apply any payment made to interest and any balance of the payment to the principal amount.

11.7 Notification of compliance with Owner's obligations

The Owner must notify Council of its compliance with all of the Owner's obligations.



12. Agreement under Section 173 of the Act

Without limiting or restricting the respective powers to enter into this Agreement and, insofar as it can be so treated, this Agreement is made as a deed in accordance with section 173 of the Act.

13. Owner's Warranties

- The Owner warrants that apart from the Owner and any other person who has consented in writing to this Agreement, it is not aware of any other person that has any interest, either legal or equitable, in the Subject Land which may be affected by this Agreement.
- The Owner warrants that the Open Space Land is in an environmental condition such as to be suitable to be used and developed for the purpose for which it is intended to be put.

14. Successors in title

Until such time as a memorandum of this Agreement is recorded on the certificate of title of the Subject Land, the Owner must require successors in title to:

- 14.1.1 give effect to this Agreement; and
- 14.1.2 enter into a deed agreeing to be bound by the terms of this Agreement.

15. General matters

15.1 Notices

A notice or other communication required or permitted to be served by a Party on another Party must be in writing and may be served:

- 15.1.1 personally on the other Party;
- 15.1.2 by leaving it at the other Party's Current Address;
- 15.1.3 by posting it by prepaid post addressed to the other Party at the other Party's Current Address;
- 15.1.4 by email to the other Party's Current Email.

15.2 No waiver

Any time or other indulgence granted by Council to the Owner or any variation of this Agreement or any judgment or order obtained by Council against the Owners does not amount to a waiver of any of Council's rights or remedies under this Agreement.

15.3 Severability

If a court, arbitrator, tribunal or other competent authority determines that any part of this Agreement is unenforceable, illegal or void then that part is severed with the other provisions of this Agreement remaining operative.



15.4 No fettering of Council's powers

This Agreement does not fetter or restrict Council's power or discretion to make any decision or impose any requirements or conditions in connection with the granting of any planning approval or certifying any plan which subdivides the Subject Land or relating to any use or development of the Subject Land.

15.5 Inspection of documents

A copy of any planning permit, document or plan referred to in this Agreement is available for inspection at Council offices during normal business hours upon giving the Council reasonable notice.

15.6 Governing law

This Agreement is governed by and is to be construed in accordance with the laws of Victoria.

15.7 Time of the Essence

Unless specified otherwise, the time for a Party complying with its obligations under this Agreement is of the essence.

16. GST

- In this clause words that are defined in *A New Tax System (Goods and Services Tax) Act* 1999 have the same meaning as their definition in that Act.
- 16.2 Except as otherwise provided by this clause, all consideration payable under this Agreement in relation to any supply is exclusive of GST.
- 16.3 If GST is payable in respect of any supply made by a supplier under this Agreement, subject to clause 16.4 the recipient will pay to the supplier an amount equal to the GST payable on the supply at the same time and in the same manner as the consideration for the supply is to be provided under this Agreement.
- The supplier must provide a tax invoice to the recipient before the supplier will be entitled to payment of the GST payable under clause 16.3.

17. Dispute Resolution

- 17.1 Except as otherwise specified in this Agreement, if any dispute arises then, subject to clause 17.5 either party may at its election:
 - 17.1.1 refer the dispute to the Tribunal for resolution to the extent permitted by the Act; or
 - 17.1.2 refer the dispute to arbitration by an arbitrator agreed upon in writing by the parties or, in the absence of such agreement the chairman of the Victorian Chapter of the Institute of Arbitrators, Australia or his nominee.
- 17.2 A party may not commence any of the processes referred to in clause 17.1 until it has complied with clauses 17.3 and 17.4.



- 17.3 If a dispute arises, then either party will send a notice of dispute in writing adequately identifying and providing details of the dispute.
- 17.4 Within 14 days after service of a notice of dispute, the parties shall confer at least once, to attempt to resolve the dispute and failing resolution of the dispute to explore and, if possible, agree on methods of resolving the dispute by other means. At any such conference each party must be represented by a person having authority to agree to a resolution of the dispute.
- 17.5 If the dispute cannot be resolved or if at any time either party considers that the other party is not making reasonable efforts to resolve the dispute, either party may by notice to the other party refer such dispute to the Tribunal (to the extent permitted by the Act) or if the Tribunal is unable to determine the matter for lack of jurisdiction then to arbitration.

18. GAIC

- 18.1 Subject to clause 7.1.8 the Owner acknowledges and agrees that apart from the land specified in Schedule 6 and Immediate Land Projects, all land transferred to or vested in Council must have any Inherent GAIC Liability discharged prior to it being transferred to or vested in Council and to the extent it is not, the Owner shall remain liable to Council for any GAIC liability incurred by Council.
- 18.2 The Parties agree that clause 18.1 survives the termination of this Agreement
- 18.3 The Owner agrees that the Owner must provide a certificate of release under section 201SY of the Act confirming the release of the applicable land referred to in clause 18.1 from its Inherent GAIC Liability.

19. Commencement of Agreement

This Agreement commences on the date specified on page one or if no date is specified on page one, the date Council executes this Agreement.

20. Amendment of Agreement

- 20.1 This Agreement may be amended in accordance with the Act.
- 20.2 If notice of a proposal to amend this Agreement is required pursuant to section 178C of the Act, the parties agree that only Council and the Owner of the Subject Land or that part of the Subject Land that is the subject of the proposal to amend this Agreement are required to be notified of the proposal.

21. Ending of Agreement

- 21.1 This Agreement ends in relation to the Subject Land or part thereof:
 - 21.1.1 when the Owner has complied with all of the Owner's obligations for that part of the Subject Land under this Agreement; or



- 21.1.2 otherwise by agreement between the Parties in accordance with section 177 of the
- 21.2 Notwithstanding anything in this Agreement to the contrary, this Agreement may be amended or ended at any time by agreement between the parties.
- 21.3 Upon the issue of a Statement of Compliance for a plan of subdivision for Residential Lots created over the Subject Land or earlier by agreement with Council, the Agreement ends in respect-of-that-part-of-the-Subject-Land-in-the-plan of subdivision in accordance with section 177 of the Act provided that at all times, the Agreement must remain registered on the balance of the Subject Land.
- 21.4 If notice of a proposal to end this Agreement is required pursuant to section 178C of the Act, the parties agree that only Council and the Owner of the Subject Land or that part of the Subject Land that is the subject of the proposal to end this Agreement are required to be notified of the proposal.
- 21.5 Once this Agreement ends as to part of the Subject Land, Council will, within a reasonable time following a request from the Owner and at the cost of the Owner, execute all documents necessary to make application to the Registrar of Titles under section 183(2) of the Act to cancel the recording of this Agreement on the register as to that part of the Subject Land.
- On completion of all the Owner's obligations under this Agreement, Council must as soon as practicable following the ending of this Agreement and at the Owner's request and at the Owner's cost, execute all documents necessary to make application to the Registrar of Titles under section 183(2) of the Act to cancel the recording of this Agreement on the register.



Construction Procedures

Procedure for issue of Certificate of Practical Completion

- Upon the completion of the Infrastructure Project the Owner must notify Council or any other relevant authority.
- Within 14 days of receiving notice of the completion of an Infrastructure Project from the Owner, Council or any other relevant authority must inspect the Infrastructure Project and determine whether to issue the Certificate of Practical Completion.
- 3. If Council is not satisfied with the Infrastructure Project, Council may refuse to issue a Certificate of Practical Completion provided Council:
 - a. identifies in what manner or respect the Infrastructure Project is not satisfactorily completed; and
 - b. what must be done to satisfactorily complete the Infrastructure Project.
- 4. Council may, notwithstanding the detection of a minor non-compliance determine to issue a Certificate of Practical Completion if Council is satisfied that the proper completion of the outstanding matter can be secured by the payment of a financial amount to Council or the provision of some other security for the proper completion of that outstanding matter.

Access

- 5. Before accessing land owned by Council or a third party for the purpose of constructing any Infrastructure Project or undertaking any maintenance or repair of defects in respect of any Infrastructure Project in accordance with this Agreement, the Owner must satisfy Council or if requested by a third party that person, that the Owner has:
 - a. consent of the owner of land to access such land;
 - b. it has satisfied any condition of such consent.
- 6. The Owner must put in place all proper occupational health and safety plans as may be required under any law of the State of Victoria.
- Subject to the Owner satisfying any conditions of consent to access land owned by Council,
 Council will provide all reasonable access as may be required to its land in order to enable an
 Infrastructure Project to be completed, maintained or repaired in accordance with the Approved
 Plans.

Quality of work

- 8. Apart from any other requirement contained in the Agreement, all work must:
 - a. Accord with Council's Engineering Standard Drawings and Specifications unless otherwise approved;
 - use good quality materials, not involving asbestos and which are suitable for the purpose for which they are required;
 - c. be carried out in a good and workmanlike manner;
 - d. be fit and structurally sound, fit for purpose and suitable for its intended use;
 - e. not encroach on land other than the land shown in any plans or specifications approved by Council;
 - f. comprise best industry practice;
 - g. unless otherwise authorised comply with any relevant current Australian Standard; and
 - accord with a construction management plan to be prepared to the satisfaction of Council

INFRASTRUCTURE PROJECTS

	numejvererenen Refinivorsement Payment
2 C COLUM	- F
_	ନ୍ତୁର ବିଶ
Second Second	
ALC: NO.	
A significant contracts	
A	annav
	7(O) E
To the Control of the	වැස්වෙ
	fullestone for the completion of the completion of the the fullestone fundament. Find set the full set the fu
act. a disease	ģ
A SECTION	Torra I
	xtent
W 427.2545	
Contraction Co.	100e 300 ²
And the Table	ાત કરામાં પ્ર ગુંદાલર્શિ કર્જ્યાગ્રી
The Section of	<u><u> </u></u>
And the second second	offect ference fimber
	POKZ

1 Infrastructure Project is a defined phrase in this Agreement.

² Always use the same description/language as set out in the approved Development Contributions Plan
³ The description entered for the Extent of Project should be clear and unambiguous to a 3rd party reader of this document.

4 Agreed Project Value is a defined phrase in this Agreement
 5 The Funding Source will either be the DCP by way of Credits / Cash or the Developer.
 6 The description entered for the Timing for Payment/Credit should be clear and unambiguous to a 3rd party read of this document.

Upon issue of a satisfactory claim by the Owner for the Agreed Project Value and the issue of a Certificate of Practical Completion for the Infrastructure Project.	Upon issue of a satisfactory claim by the Owner for the Agreed Project Value and the issue of a Certificate of Practical Completion for the Infrastructure Project.
Clyde DCP Credits or Cash reimbursement in accordance with this Agreement	Clyde DCP Credits or Cash reimbursement in accordance with this Agreement
The Agreed Project Value is the difference between the Project Amount and the amount credited or reimbursed by Council under the project to Property 53-05 (St Germain) acting reasonably with consideration to the Infrastructure Project Description and Extent of Project. The Project Amount is the amount specified in, and Indexed in accordance with, the Development Contributions Plan at the time the claim for costs is lodged. OR whichever is the lesser amount.	The Agreed Project Value is the difference between the Project Amount and the amount credited or reimbursed by Council under the project to Property 53-05 (St Germain) acting reasonably with consideration to the Infrastructure Project Description and Extent of Project. The Project Amount is the amount specified in, and Indexed in accordance with, the Development Contributions Plan at the time the claim for costs is lodged OR
Prior to issue of SOC for Stage 9 of Subdivision unless otherwise approved by Council.	Prior to issue of SOC for Stage 13 of Subdivision unless otherwise approved by Council.
As depicted in the Interim road design and described in the Preliminary Estimate of Development Costs in the appendix to the Clyde DCP.	As depicted in the Interim road design and described in the Preliminary Estimate of Development Costs in the appendix to the Clyde DCP.
The construction of the balance of the intersection of North South Connector Road /Thompson Road	The construction of the balance of the intersection of Bells Road/Thompson Road
N53-03	IN53-04

23

24

Upon issue of a satisfactory claim by the Owner for the Agreed Project Value and the issue of a Certificate of Practical Completion for the Infrastructure Project.	Upon issue of a satisfactory claim by the Owner for the Agreed Project Value and the issue of a Certificate of Practical Completion for the Infrastructure Project.
Clyde North DCP Credits or Cash reimbursement in accordance with this Agreement	Clyde North DCP Credits or Cash reimbursement in accordance with this Agreement
Prior to issue of The amount specified in, and Indexed in SOC for Stage accordance with, the Development 13 of Contributions Plan at the time the claim for costs is lodged or the Actual Cost of Construction whichever is the lesser approved by Council.	The amount specified in, and Indexed in accordance with, the Development Contributions Plan at the time the claim for costs is lodged or the Actual Cost of Construction whichever is the lesser amount.
Prior to issue of SOC for Stage 13 of Subdivision unless otherwise approved by Council.	Prior to issue of SOC for Stage 13 of Subdivision unless otherwise approved by Council.
As depicted in the Interim road design and described in the Preliminary Estimate of Development Costs in the appendix to the Clyde North DCP.	As depicted in the Interim road design and described in the Preliminary Estimate of Development Costs in the appendix to the Clyde North DCP.
Soldiers Road: Construction of the extension of Soldiers Road from immediately south of the intersection between Viewbright Road and Soldiers Road through to Thompsons Road as an interim standard 2 lanes constructed to an urban standard.	Construction of signalised Intersection at Soldiers Road (North-South Arterial Road)/Local Road at Town Centre.
RD04	RD10



IMMEDIATE LAND PROJECTS

ं पीर्त्योग्रह कि म्हिर्फल्ला इ.स. १५ व्या	Not later than 90 days of notification by the Registrar of the vesting of the last of the parcels or	reserves comprising the Immediate Land Projects in Council.			
Functing	Cash from Clyde North DCP	Cash from Clyde North DCP	Cash from Clyde North DCP	Cash from Clyde North DCP	
Agræedllend Veltre ^{so}	\$6,317,500	\$350,000	\$350,000	\$26,203,400	\$33,220,900
Milestons-for transfer or vesting of the Land Project	Immediately, upon execution of this Deed	Immediately, upon execution of this Deed	Immediately, upon execution of this Deed	Immediately, upon execution of this Deed	Total Agreed Land Value:
Area of the Lend Project	3.610ha	.200ha	.200ha	9,309ha	Tota
Tutle or plain reference ⁹	Concept Ultimate Land Take Areas as depicted in the appendix to the Clyde North DCP.	Concept Ultimate Intersection Land Take Areas as depicted in the appendix to the Clyde North DCP.	Concept Ultimate Intersection Land Take Areas as depicted in the appendix to the Clyde North DCP.	As depicted in the appendix to the Clyde North DCP.	
<u>Lenot-rojeas</u> Desenjotion ⁷	Land for Soldiers Road- North-south Arterial within PSP Property ID 19.	Land for intersection flaring	Land for intersection flaring	Land for Active Playing Fields 2	
ber Project Referen Re Re	RD01	RD20	RD21	0802	

⁷ The description of the *Land Project* should be clear and unambiguous.

⁸ Insert a title if the land is the whole of the land in the title. Otherwise insert a plan of survey or plan of subdivision reference number.

⁹ Insert area in square metres.

¹⁰ The Agreed Land Value is a defined phrase in this Agreement. Under this Agreement, once agreed, the Agreed Land Value does not change. In determining the Agreed Land Value, Council will have used the method described in the DCP.

25

fras0032_171537_308.docx

P Casey

Schedule 4 OPEN SPACE LAND

	vuuningver Equellisetton Peyment																				,					
	Source	Owner					Owner			_			_	Owner						Owner				_		_
	equalisadon reguendor Open Space Lend ^{io}	1 1 1 1 1 1 1 1 1 1 1 1 1 1 1 1 1 1 1																								
	nillescone vor vesung orme Open Space Land	As part of or prior to the	the Stage including this Open	Space Land.			As part of or prior to the	Statement of Compliance for	the Stage including this Open	Space Land.				As part of or prior to the	Statement of Compliance for	the Stage including this Open	Space Land.			As part of or prior to the	Statement of Compliance for	the Stage including this Open	Space Land.			
W. C. L. C.	Averloruna Open Spree Lend	.194 Ha					1.361 Ha							2.0282 Ha						0.3558 Ha						
	egestipiten ^M	NP2- The part of the land	"Unencumbered Public	Open Space A" on the	plan prepared by Reeds	Consulting titled "22344P" Version H	NP4- The part of the land	shown marked	"Unencumbered Public	Open Space B" on the	plan prepared by Reeds	Consulting titled	22344F Version ri	NP6- The part of the land	shown marked	"Unencumbered Public	Open Space C" on the	plan prepared by Reeds	Consulting titled "22344P" Version H	NP7- The part of the land	shown marked	"Unencumbered Public	Open Space D" on the	plan prepared by Reeds	Consulting titled	
	Copen Copen Lend	1					2							ဗ						4						_

¹¹ A clear description of the Open Space Land is required.
¹² This is a calculated amount determined by Council in consultation with Owner.

Equalisati	Equalisati Public Open Space		-	The equivalent of the value Council	Council	Within 30 days of the
on .	Equalisation Payment for			of 0.7790 ha of the Subject		issue of a Statement
transacti	provision under the			Land valued on the dollar		of Compliance that
on	3.54% requirement in			per hectare rate assessed		transfers the last of
	clause 53.01 of the			on a pro rata basis by		the reserve land
	Casey Planning Scheme			reference to the englobo		listed in this table
				value of the parent land	-	
				parcel, as defined in the		
				permit plans and being		
				135,225 Ha in area and		
	7	4		assuming that the parent		-
				parcel has services and		
				infrastructure available to		
				it, but not yet constructed.		
	•					

fras0032_171537_308.docx



TITLE PARTICULARS FOR PURPOSES OF DEFINITION OF SUBJECT LAND

Certificate of Title Volume 04024 Folio 689



Land Specified for the purposes of clause 18.1

Project No. RD01 RD20	Land Description Land for Soldiers Road- North- south Arterial Land for intersection flaring	Area 3.610ha .200ha
RD21	Land for intersection flaring	.200ha
0802	Land for Active Playing Fields 2	9.309ha



Planning Permit Details

PInA00048/16 issued on 27 April 2017

Any planning permit that has not lapsed or been cancelled, issued by Council relating to the provision of an Other Land Project.



Maddocks

Signing Page

Signed, sealed and delivered as a Deed by the Parties

SIGNED SEALED AND DELIVERED by the Chief Executive Officer on behalf of Casey City Council pursuant to the power delegated to that person by an Instrument of Delegation in the presence of:

Witness

Chief Executive Officer

	-	1		1				1		1	1	1	1	
N		Λ	۲.	1.	امدا	1-								

Maddocks

Executed by Frontlink Pty Ltd ACN 074 034 496

in accordance with s 127 of the Corporations Act 2001:

M. Mondou S
Signature of Sole Director and Company Secretary

NATALIE MONDOUS
Print full name

BO CLARENDON ST, SOUTHBANK Print address

Delivered by LANDATA®, timestamp 08/06/2023 11:23 Page 1 of 10 © State of Victoria. This publication is copyright. No part may be reproduced by any process except in accordance with the provisions of the Copyright Act 1968 (Cth) and for the purposes of Section 32 of the Sale of Land Act 1962 or pursuant to a written agreement. The information is only valid at the time and in the form obtained from the LANDATA® System. None of the State of Victoria, LANDATA®, Secure Electronic Registries Victoria Pty Ltd (ABN 86 627 986 396) as trustee for the Secure Electronic Registries Victoria Trust (ABN 83 206 746 897) accept responsibility for any subsequent release, publication or reproduction of the information.

SUBDIVISION ACT 1988 PLAN NUMBER PLAN OF SUBDIVISION **EDITION 1 PS 812433Q LOCATION OF LAND** Council Name: Casey City Council PARISH: CRANBOURNE Council Reference Number: SubA00325/17 Planning Permit Reference: PlnA00048/16 TOWNSHIP: SPEAR Reference Number: S109995P SECTION: **CROWN ALLOTMENT:** This plan is certified under section 11 (7) of the Subdivision Act 1988 Date of original certification under section 6 of the Subdivision Act 1988: 03/12/2021 CROWN PORTION: 59 (PART) TITLE REFERENCES: VOL. 12396 FOL. 682 A requirement for public open space under section 18 or 18A of the Subdivision Act 1988 has been made and the requirement has been satisfied for: lots excluding Lot G LAST PLAN REFERENCE: LOT F PS809750V Digitally signed by: Michele Scarlett for Casey City Council on 29/11/2022 POSTAL ADDRESS: 1275 POUND ROAD **CLYDE NORTH 3978** (at time of subdivision) Statement of Compliance issued: 11/01/2023 **ZONE: 55** MGA CO-ORDINATES: Ε 355 870 (of approximate centre of Ν 5 783 200 GDA 94 land in plan) **VESTING OF ROADS OR RESERVES HONOUR VILLAGE - RELEASE 5** IDENTIFIER COUNCIL / BODY / PERSON NUMBER OF LOTS IN THIS PLAN: 49 + 1 BALANCE LOT TOTAL AREA OF LAND IN THIS PLAN: 55.48ha (INCLUDING CITY OF CASEY ROADS, R-1 BALANCE LOT 52.27ha) **DEPTH LIMITATION: DOES NOT APPLY NOTATIONS** OTHER PURPOSES OF THIS PLAN: LOTS 1-500 (BOTH INCLUSIVE) HAVE BEEN OMITTED FROM THIS PLAN **CREATION OF RESTRICTIONS:** LAND DENOTED N.I.S. IS NOT IN SUBDIVISION. THE REGISTERED PROPRIETORS OF THE BURDENED LAND COVENANT WITH THE REGISTERED PROPRIETORS OF THE BENEFITED LAND AS SET OUT IN THIS RESTRICTION WITH THE INTENT THAT THE BURDEN OF THE RESTRICTION RUNS WITH AND BINDS THE BURDENED LAND AND THE BENEFIT OF THE RESTRICTION IS ANNEXED TO AND RUNS WITH THE BENEFITED LAND ANY EASEMENTS SHOWN ON PREVIOUS PLANS AS IT AFFECTS ROADS R-1 ON THIS PLAN ARE REMOVED VIDE SCHEDULE 5, CLAUSE 14 OF THE BURDENED LAND: LOTS 501 - 549 (BOTH INCLUSIVE) ON THIS PLAN ROAD MANAGEMENT ACT 2004. BENEFITED LAND: LOTS 501 - 549 (BOTH INCLUSIVE) ON THIS PLAN RESTRICTION: UNLESS WITH THE PRIOR APPROVAL OF THE RESPONSIBLE AUTHORITY, THE BURDENED LAND CANNOT BE USED EXCEPT IN ACCORDANCE WITH THE PROVISIONS RECORDED IN THE **MCP AA8579** WARNING: The restrictive covenant(s)/restriction(s) in this plan may have been varied or removed. For current information, please refer to the relevant folio(s) of the Register, EXPIRY DATE: 30th JUNE 2030. noting section 88(3) of the Transfer of Land Act 1958 **EASEMENT INFORMATION** A - APPURTENANT EASEMENT E - ENCUMBERING EASEMENT R - ENCUMBERING EASEMENT (ROAD) LEGEND: THIS IS NOT A STAGED SUBDIVISION **EASEMENT** WIDTH PLANNING PERMIT **PURPOSE** ORIGIN LAND BENEFITED /IN FAVOUR OF REFERENCE (METRES) No. PLNA 00048/16 SURVEY: THIS PLAN IS BASED ON SURVEY THIS SURVEY HAS BEEN CONNECTED TO PERMANENT SEE SHEET 2 FOR EASEMENT DETAILS MARKS No(s). IN PROCLAIMED SURVEY AREA No. 45 VERSION: DATE: 04/11/22 ORIGINAL SHEET SIZE A3 SHEET 1 OF 10 SHEETS 22344/5 22344-5-PS-J.DGN PLAN REGISTERED Digitally signed by: Thomas Andrew Millar, Licensed Surveyor TIME: 2:31 PM DATE: 16/01/2023 p (03) 8660 3000 www.reedsconsulting.com.au survey@reedsconsulting.com.au Surveyor's Plan Version (J), 09/11/2022, SPEAR Ref: S109995P Assistant Registrar of Titles

PLAN NUMBER PS 812433Q

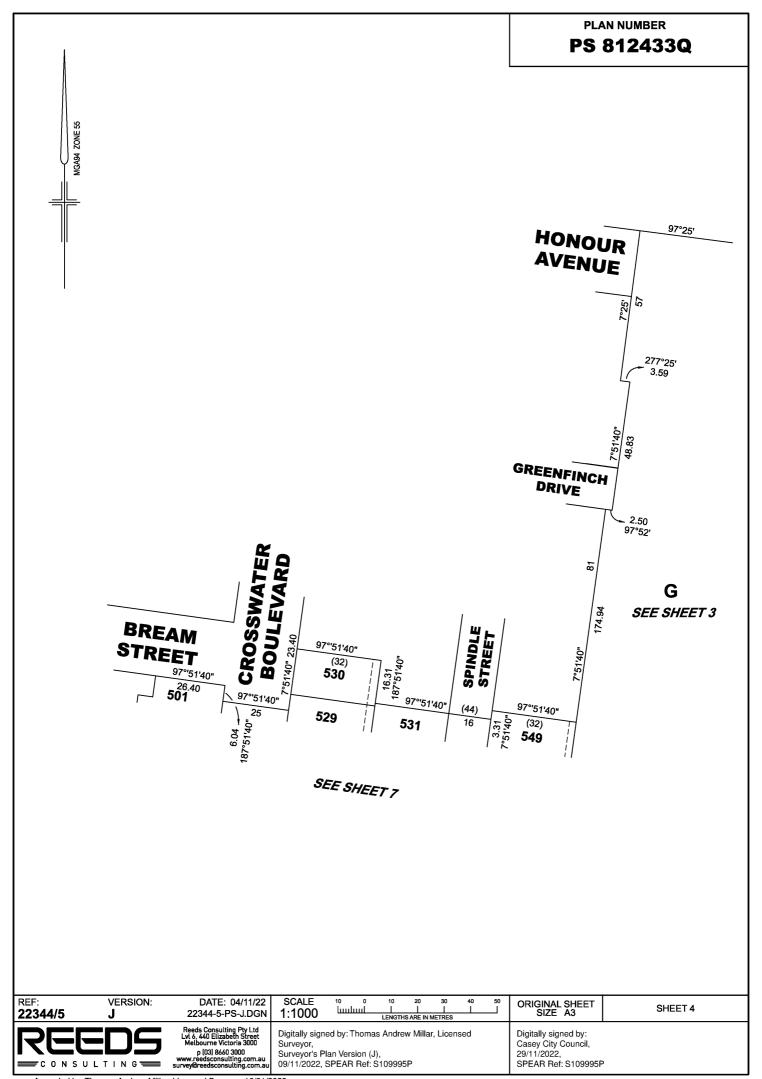
EASEMENT INFORMATION

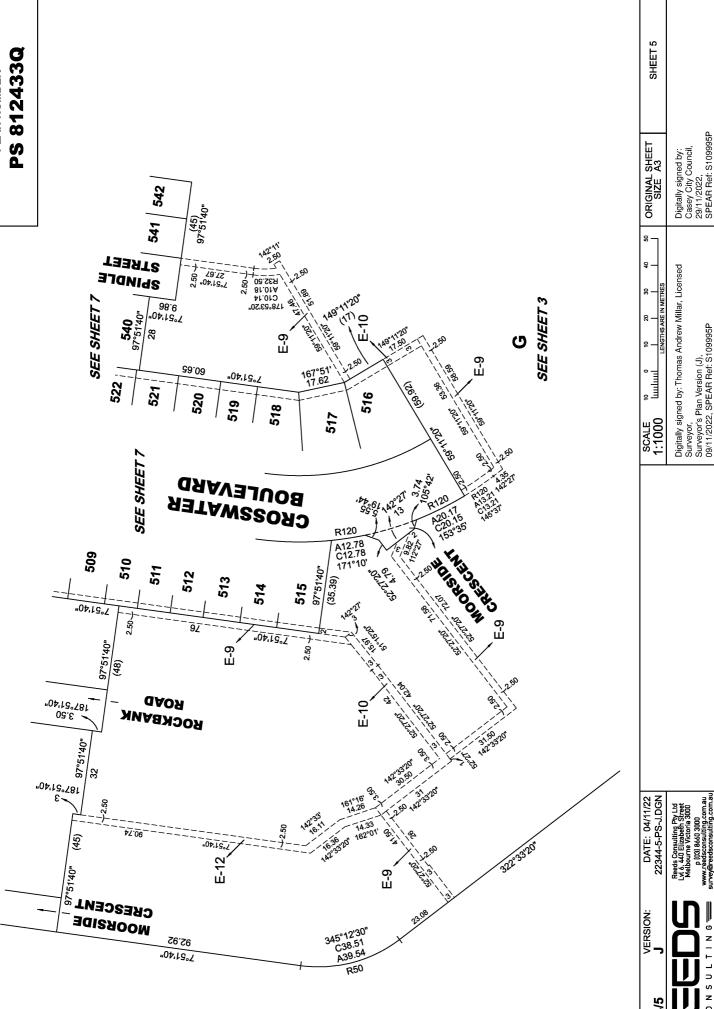
		EASE	MENT INFORMATION		
LEGEND:	A - APPURTENANT EASEMENT E - EN	CUMBERING EAS	EMENT R - ENCUMBERING EASEMENT	(ROAD)	
		-			
EASEMENT REFERENCE	PURPOSE	WIDTH (METRES)	ORIGIN	LAND BEN	EFITED /IN FAVOUR OF
E-2	CARRIAGEWAY	SEE DIAG.	PS807038B	LOT	F ON PS807038B
E-3, E-5	SEWERAGE	SEE DIAG.	PS804776D	SOUTH EAS	WATER CORPORATION
E-4, E-5	CARRIAGEWAY	SEE DIAG.	PS807036F	LOT	E ON PS807036F
E-10	DRAINAGE	SEE DIAG.	PS809749E	СІ	TY OF CASEY
E-9, E-10	SEWERAGE	SEE DIAG.	PS809749E	SOUTH EAS	WATER CORPORATION
E-11	DRAINAGE	SEE DIAG.	THIS PLAN	CI	TY OF CASEY
E-12	SEWERAGE	SEE DIAG.	PS809750V	SOUTH EAS	WATER CORPORATION
DEE:	VEDCION: DATE: 04/44	122		opionii sii	
REF: 22344/5	VERSION: DATE: 04/11. J 22344-5-PS-J.D	GN		ORIGINAL SHEET SIZE A3	SHEET 2
RE	Reeds Consulting Pty L Lvt 6, 440 Elizabeth Stre Melbourne Victoria 300 p [03] 8660, 3000	Digitally signed Surveyor, Surveyor's Place	d by: Thomas Andrew Millar, Licensed	Digitally signed by: Casey City Council, 29/11/2022,	
	P [03] 8660 3000 U L T I N G www.reedsconsulting.com survey@reedsconsulting.com		PEAR Ref: S109995P	SPEAR Ref: S109995F)

WCY94 SONE 22

Amended by: Thomas Andrew Millar, Licensed Surveyor 16/01/2023

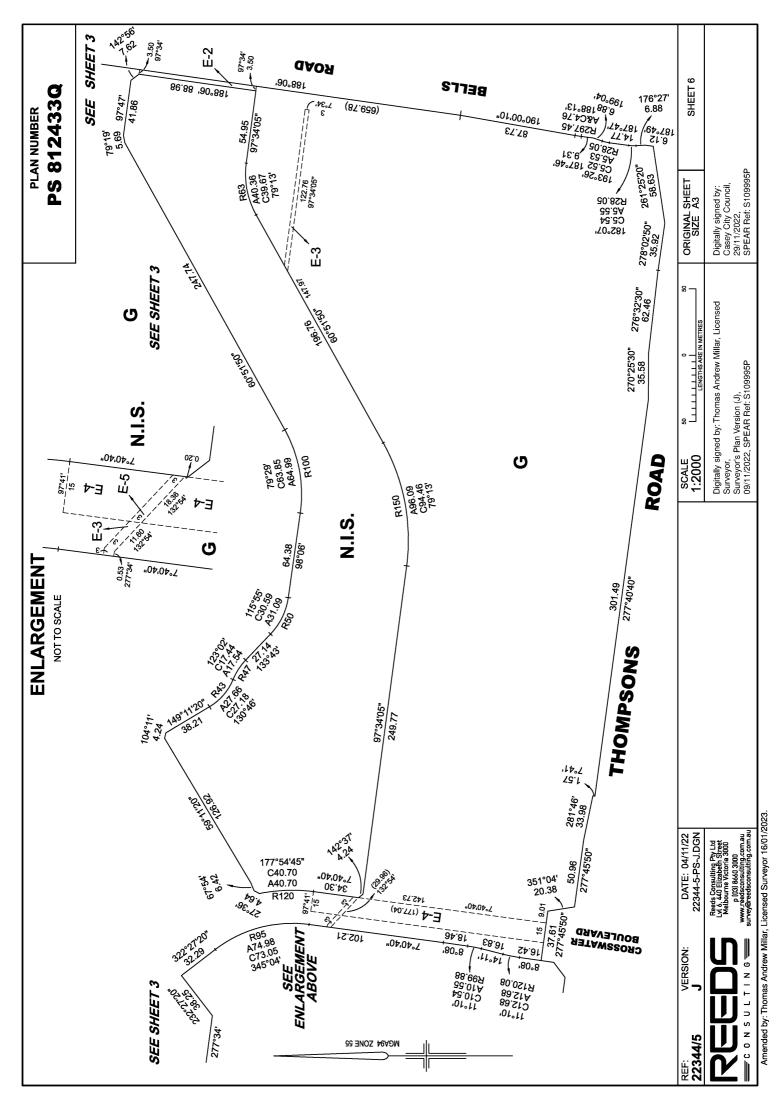
REF: 22344/5

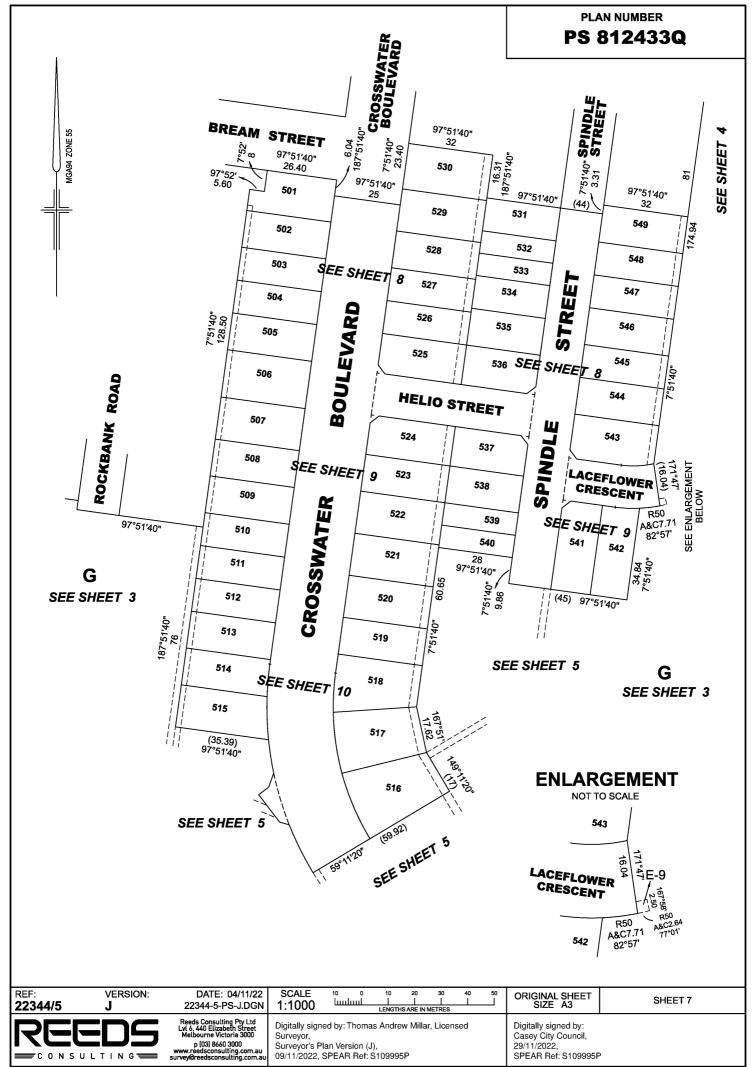




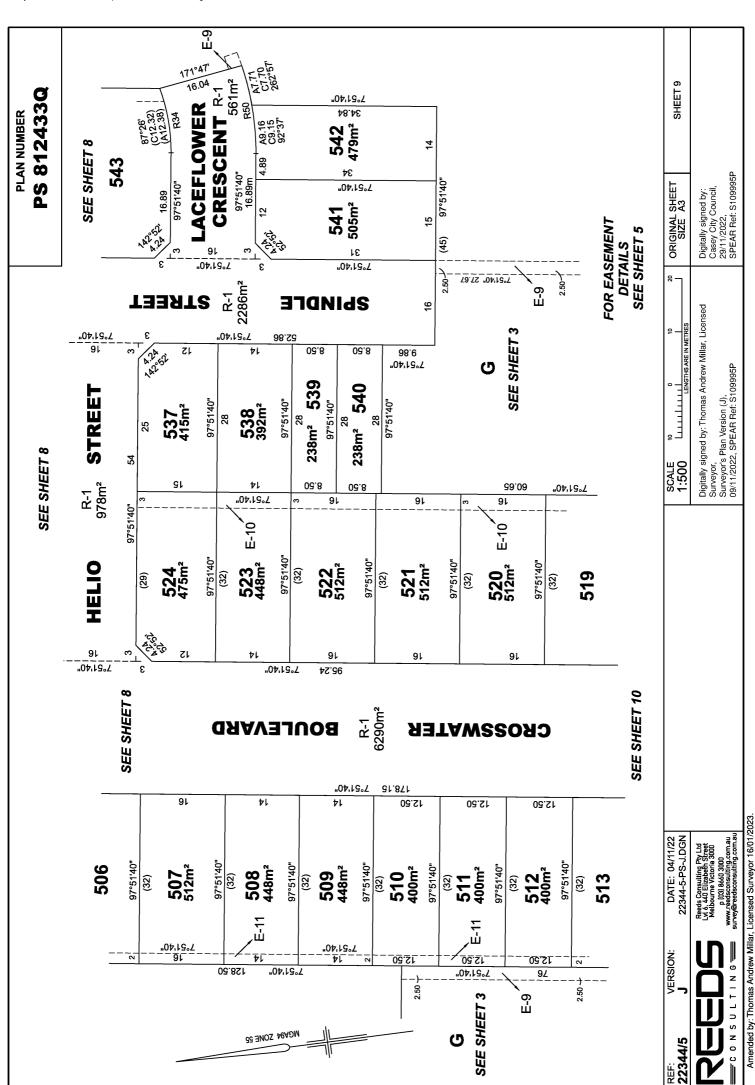
Amended by: Thomas Andrew Millar, Licensed Surveyor 16/01/2023

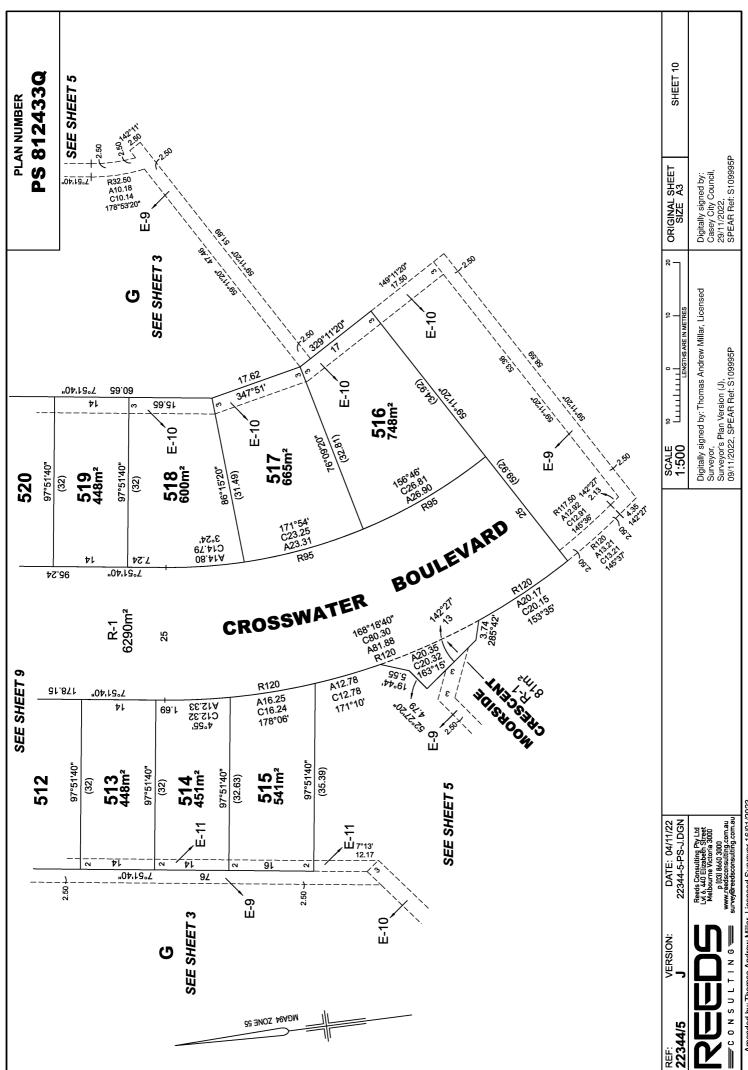
p (03) 8660 3000 reedsconsulting.com.au Adreedsconsulting.com.au





Amended by: Thomas Andrew Millar, Licensed Surveyor 16/01/2023





Amended by: Thomas Andrew Millar, Licensed Surveyor 16/01/2023.

Register Search Statement - Volume 12393 Folio 974

Copyright State of Victoria. No part of this publication may be reproduced except as permitted by the Copyright Act 1968 (Cth), to comply with a statutory requirement or pursuant to a written agreement. The information is only valid at the time and in the form obtained from the LANDATA REGD TM System. None of the State of Victoria, its agents or contractors, accepts responsibility for any subsequent publication or reproduction of the information.

The Victorian Government acknowledges the Traditional Owners of Victoria and pays respects to their ongoing connection to their Country, History and Culture. The Victorian Government extends this respect to their Elders, past, present and emerging.

REGISTER SEARCH STATEMENT (Title Search) Transfer of Land Act 1958

VOLUME 12393 FOLIO 974

Security no : 124106758198J Produced 09/06/2023 02:40 PM

LAND DESCRIPTION

Lot B on Plan of Subdivision 809748G. PARENT TITLE Volume 12393 Folio 970 Created by instrument PS809748G 09/08/2022

REGISTERED PROPRIETOR

Estate Fee Simple Sole Proprietor

> FRONTLINK PTY LTD of 18-22 LEEMAK CR BERWICK 3806 PS809748G 09/08/2022

ENCUMBRANCES, CAVEATS AND NOTICES

Any encumbrances created by Section 98 Transfer of Land Act 1958 or Section 24 Subdivision Act 1988 and any other encumbrances shown or entered on the plan set out under DIAGRAM LOCATION below.

NOTICE Section 201UB Planning and Environment Act 1987 AH336996N 01/07/2010

AGREEMENT Section 173 Planning and Environment Act 1987 AR380745D 23/08/2018

AGREEMENT Section 173 Planning and Environment Act 1987 AU144110T 16/03/2021

DIAGRAM LOCATION

SEE PS809748G FOR FURTHER DETAILS AND BOUNDARIES

ACTIVITY IN THE LAST 125 DAYS

NTL

-----END OF REGISTER SEARCH STATEMENT------

Additional information: (not part of the Register Search Statement)

ADMINISTRATIVE NOTICES

NIL

eCT Control 17829T RUSSELL KENNEDY Effective from 09/08/2022

DOCUMENT END

The information supplied has been obtained by Dye & Durham Property Pty Ltd who is licensed by the State of Victoria to provide this information

via LANDATA® System. Delivered at 09/06/2023, for Order Number 79843721. Your reference: 307372-00370.

Register Search Statement - Volume 12393 Folio 975

Copyright State of Victoria. No part of this publication may be reproduced except as permitted by the Copyright Act 1968 (Cth), to comply with a statutory requirement or pursuant to a written agreement. The information is only valid at the time and in the form obtained from the LANDATA REGD TM System. None of the State of Victoria, its agents or contractors, accepts responsibility for any subsequent publication or reproduction of the information.

The Victorian Government acknowledges the Traditional Owners of Victoria and pays respects to their ongoing connection to their Country, History and Culture. The Victorian Government extends this respect to their Elders, past, present and emerging.

REGISTER SEARCH STATEMENT (Title Search) Transfer of Land Act 1958

VOLUME 12393 FOLIO 975

Security no: 124106758216P Produced 09/06/2023 02:41 PM

LAND DESCRIPTION

Lot C on Plan of Subdivision 809748G.
PARENT TITLE Volume 12393 Folio 970
Created by instrument PS809748G 09/08/2022

REGISTERED PROPRIETOR

Estate Fee Simple Sole Proprietor

FRONTLINK PTY LTD of 18-22 LEEMAK CR BERWICK 3806 PS809748G 09/08/2022

ENCUMBRANCES, CAVEATS AND NOTICES

Any encumbrances created by Section 98 Transfer of Land Act 1958 or Section 24 Subdivision Act 1988 and any other encumbrances shown or entered on the plan set out under DIAGRAM LOCATION below.

NOTICE Section 201UB Planning and Environment Act 1987 AH336996N 01/07/2010

AGREEMENT Section 173 Planning and Environment Act 1987 AR380745D 23/08/2018

AGREEMENT Section 173 Planning and Environment Act 1987 AU144110T 16/03/2021

DIAGRAM LOCATION

SEE PS809748G FOR FURTHER DETAILS AND BOUNDARIES

ACTIVITY IN THE LAST 125 DAYS

NTT

-----END OF REGISTER SEARCH STATEMENT------

Additional information: (not part of the Register Search Statement)

Street Address: 2001S THOMPSONS ROAD CLYDE NORTH VIC 3978

ADMINISTRATIVE NOTICES

NIL

eCT Control 17829T RUSSELL KENNEDY Effective from 09/08/2022

DOCUMENT END


The information supplied has been obtained by Dye & Durham Property Pty Ltd who is licensed by the State of Victoria to provide this information

via LANDATA® System. Delivered at 09/06/2023, for Order Number 79843721. Your reference: 307372-00370.

© State of Victoria. This publication is copyright. No part may be reproduced by any process except in accordance with the provisions of the Copyright Act 1968 (Cth) and for the purposes of Section 32 of the Sale of Land Act 1962 or pursuant to a written agreement. The information is only valid at the time and in the form obtained from the LANDATA® System. None of the State of Victoria, LANDATA®, Secure Electronic Registries Victoria Pty Ltd (ABN 86 627 986 396) as trustee for the Secure Electronic Registries Victoria Trust (ABN 83 206 746 897) accept responsibility for any subsequent release, publication or reproduction of the information.

Application by a Responsible Authority for the making of a Recording of an Agreement

Section 181 Planning and Environment Act 1987



Lodged by:

Name:

MADDOCKS

Phone:

03 9258 3555

Address:

Collins Square, Tower Two, Level 25, 727 Collins Street Melbourne VIC 3008

Ref:

KAL:OXO:6838568

Customer Code:

1167E

The Authority having made an agreement referred to in section 181(1) of the **Planning and Environment Act** 1987 requires a recording to be made in the Register for the land.

Land:

Volume.4024 Folio 689

Responsible Authority:

Casey City Council of Magid Drive, Narre Warren, Victoria

Section and Act under which agreement made: Section 173 of the Planning and Environment Act 1987

A copy of the agreement is attached to this application

Signing

AUSTRALIAN LEGAL PRACTITIONER

Representing:

Representing another

Signer Name:

ANN-MAREE DRAKOS

Signer Organisation:

MADDOCKS

Signer Role:

Australian Legal Practitioner

Certifications

AR380745D

23/08/2018 \$96.10 173

- 1. The Certifier has taken reasonable steps to verify the identity of the applicant.
- 2. The Certifier holds a properly completed Client Authorisation for the Conveyancing Transaction including this Registry Instrument or Document.
- 3. The Certifier has retained the evidence supporting this Registry Instrument or Document.
- 4. The Certifier has taken reasonable steps to ensure that this Registry Instrument or Document is correct and compliant with relevant legislation and any Prescribed Requirement.

Executed on behalf of:	Casey City Council
Signer Name:	ANN-MAREE DRAKOS
Signer Organisation:	MADDOCKS
Signer Role:	Australian Legal Practitioner
Signature:	Allraky

23 August 2018

Execution Date:

Delivered by LANDATA®, timestamp 09/06/2023 14:42 Page 3 of 13





CASEY CITY COUNCIL

and

FRONTLINK PTY LTD

AGREEMENT MADE PURSUANT TO SECTION 173 OF THE PLANNING AND ENVIRONMENT ACT 1987

Property: Lot 1 on TP392956D, Clyde North, Victoria 3978

Russell Kennedy Pty Ltd ACN 126 792 470 ABN 14 940 129 185 Level 12, 469 La Trobe Street, Melbourne VIC 3000 PO Box 5146, Melbourne VIC 3001 DX 494 Melbourne T +61 3 9609 1555 F + 61 3 9609 1600 info@rk.com.au

Liability limited by a scheme approved under Professional Standards Legislation

rk.com.au

Ref WYB 307372-00004

An international member of



AR380745D 23/08/2018 \$96.10 173

THIS AGREEMENT is made on

5 July

2018

PARTIES

1 CASEY CITY COUNCIL
of Civic Centre, Magid Drive, Narre Warren, Victoria 3805
("Council")

2 FRONTLINK PTY LTD

ACN 074 034 496 of Unit 7, Level 1, 484 Graham Street, Port Melbourne, Victoria 3207 (formerly of 18-22 Leemak Crescent, Berwick, Victoria 3806) ("Owner")

RECITALS

- A The Council is the responsible authority under the Act for the Scheme.
- B The Owner is registered or is entitled to be registered as proprietor of the Land.
- C Condition 37 of the Permit provides as follows:

"Community Infrastructure Levy

37. Before the issue of a Statement of Compliance for any stage of the subdivision the developer must make payment to Council for the provision of Community Infrastructure, unless before the relevant plan of subdivision is certified under the Subdivision Act 1988, the owner enters into an agreement with the Responsible Authority made pursuant to Section 173 of the Planning and Environment Act 1987 ('the Act') and made application to the Registrar of Titles to have the agreement registered on the title to the land under Section 181 of the Act, which provides for the payment of a Community Infrastructure Levy to Council by a future land owner in accordance with the provisions of the Development Contributions Plan applying to the land and Section 460 of the Act.

The owner/applicant must pay the Responsible Authority's costs of the preparation, execution and registration of the Section 173 agreement."

D This Agreement has been entered into in order to:

comply with condition 37 of the Permit;

- prohibit, restrict or regulate the use or development of the Land;
- achieve and advance the objectives of planning in Victoria or the objectives of the Scheme in relation to the Land.
- E This Agreement is made under Division 2 of Part 9 of the Act.

AR380745D 23/08/2018 \$96.10 173

THE PARTIES AGREE THAT:

1 DEFINITIONS

In this Agreement:

- 1.1 "Act" means the Planning and Environment Act 1987.
- 1.2 "Agreement" means this Agreement, including the recitals and any annexures to this Agreement.
- 1.3 "Building Permit" means a building permit under the Building Act 1993.
- 1.4 "Business Day" means Monday to Friday excluding public holidays in Victoria.
- 1.5 "Community Infrastructure Levy" means the community infrastructure levy required to be paid to the collecting agency under the Development Contributions Plan.
- 1.6 "Development Contributions Plan" means the Clyde North Precinct Structure Plan Development Contributions Plan, August 2011 which is incorporated in the Scheme (as amended from time to time).
- 1.7 "GST" means the goods and services tax as defined in the GST Act.
- 1.8 "GST Act" means the A New Tax System (Goods and Services Tax) Act 1999 (Cth) (as amended).
- 1.9 "Input Tax Credit" in relation to a supply, means a credit under the GST Act for the GST payable by the recipient in respect of the supply.
- 1.10 "Land" means the land within the Scheme described as lot 1 on TP392956D being the whole of the land contained in certificate of title volume 4024 folio 689.
- 1.11 "Lot" means any lot created as a result of:
 - 1.11.1 the subdivision of the Land; or
 - 1.11.2 the subdivision of any part of the Land.
- 1.12 "Mortgagee" means the person or persons registered or entitled from time to time to be registered by the Registrar of Titles as mortgagee of the Land or any part of it.
- 1.13 "Permit" means planning permit PlnA00048/16, issued by Council on 27 April 2017, authorising:
 - 1.13.1 multi-lot subdivision in stages (up to 1000 lots);
 - 1.13.2 construction and carry out works including roadworks within an Urban Floodway Zone and Land Subject to Inundation Overlay;
 - 1.13.3 creation of restrictions; and
 - 1.13.4 creation of access to a road in a Road Zone Category 1.
- 1.14 "Scheme" means the Casey Planning Scheme or any other planning scheme which applies to the Land from time to time.



1.15 "Tax Invoice" in relation to a supply, means an invoice for the supply required by the GST Act to support a claim by the recipient for an Input Tax Credit for the GST on the supply.

2 COMMENCEMENT

This Agreement comes into force on the date it was made as set out above.

3 TERMINATION OF AGREEMENT

3.1 Termination

This Agreement ends:

- 3.1.1 in respect of any Lot, upon the payment of the Community Infrastructure Levy plus any interest, costs or expenses required to be paid to the Council under this Agreement in respect of that Lot; and
- 3.1.2 otherwise, in accordance with the Act.

3.2 Cancellation of Agreement

As soon as reasonably practicable after this Agreement has ended as to any part of the Land (including any Lot), the Council must, at the request and at the cost of the Owner, apply to the Registrar of Titles under section 183 of the Act to cancel the recording of this Agreement in the Register in respect of that part of the Land.

4 OWNER'S COVENANTS

4.1 Community Infrastructure Levy

The Owner covenants and agrees that:

- 4.1.1 the Community Infrastructure Levy in respect of the development of any Lot must be paid to the Council in accordance with the Development Contributions Plan prior to the issue of any Building Permit in connection with that Lot; and
- 4.1.2 if for any reason a Building Permit is not required for the development of any Lot, the Community Infrastructure Levy in respect of the development of that Lot must be paid to the Council in accordance with the Development Contributions Plan before the commencement of that development.

4.2 Successors in title

Until this Agreement is recorded on the folio of the Register which relates to the Land pursuant to section 181 of the Act, the Owner must ensure that the Owner's successors in title give effect to and do all acts and sign all documents which will require those successors to give effect to this Agreement including requiring the successors in title to execute a deed agreeing to be bound by the terms of this Agreement. Until that deed is executed, the Owner, being a party to this Agreement, remains liable to perform all of the Owner's obligations contained in this Agreement.



4.3 Further assurance

The Owner must do all things necessary (including signing any further agreement, acknowledgment or document) to enable the Council to record this Agreement on the folio of the Register which relates to the Land.

4.4 Payment of Council's costs

The Owner agrees to pay on demand to the Council the Council's reasonable costs and expenses (including any legal fees incurred on a solicitor-client basis) of and incidental to the preparation, execution, recording and enforcement of this Agreement.

4.5 Mortgagee to be bound

The Owner covenants to obtain the consent of any Mortgagee to be bound by the covenants in this Agreement if the Mortgagee becomes mortgagee in possession of the Land.

4.6 Indemnity

The Owner covenants to indemnify and keep the Council, its officers, employees, agents, workmen and contractors indemnified from and against all costs, expenses, losses or damages which they or any of them may sustain incur or suffer or be or become liable for or in respect of any suit action proceeding judgement or claim brought by any person arising from or referrable to this Agreement or any non-compliance with this Agreement.

4.7 Non-compliance

If the Owner has not complied with this Agreement within 14 days after the date of service on the Owner by the Council of a notice which specifies the Owner's failure to comply with any provision of this Agreement, the Owner covenants:

- 4.7.1 to allow the Council its officers, employees, contractors or agents to enter the Land and rectify the non-compliance;
- 4.7.2 to pay to the Council on demand, the Council's reasonable costs and expenses ("Costs") incurred as a result of the Owner's non-compliance;
- 4.7.3 to pay interest at the rate of 2% above the rate prescribed under section 2 of the *Penalty Interest Rates Act 1983* on all moneys which are due and payable but remain owing under this Agreement until they are paid in full;
- 4.7.4 if requested to do so by the Council, to promptly execute in favour of the Council a mortgage to secure the Owner's obligations under this Agreement,

and the Owner agrees:

4.7.5 to accept a certificate signed by the Chief Executive Officer of the Council (or any nominee of the Chief Executive Officer) as prima facie proof of the Costs incurred by the Council in rectifying the Owner's non-compliance with this Agreement;



- 4.7.6 that any payments made for the purposes of this Agreement shall be appropriated first in payment of any interest and any unpaid Costs of the Council and then applied in repayment of the principal sum;
- 4.7.7 that all Costs or other monies which are due and payable under this Agreement but which remain owing shall be a charge on the Land until they are paid in full; and
- 4.7.8 if the Owner executes a mortgage as required by clause 4.7.4, any breach of this Agreement is deemed to be a default under that mortgage.

4.8 Covenants run with the Land

The Owner's obligations in this Agreement are intended to take effect as covenants which shall be annexed to and run at law and in equity with the Land and every part of it, and bind the Owner and its successors, assignees and transferees, the registered proprietor or proprietors for the time being of the Land and every part of the Land.

4.9 Owner's warranty

The Owner warrants and covenants that:

- 4.9.1 the Owner is the registered proprietor (or is entitled to become the registered proprietor) of the Land and is also the beneficial owner of the Land;
- 4.9.2 there are no mortgages, liens, charges or other encumbrances or leases or any rights inherent in any person other than the Owner affecting the Land which have not been disclosed by the usual searches of the folio of the Register for the Land or notified to the Council;
- 4.9.3 no part of the Land is subject to any rights obtained by adverse possession or subject to any easements or rights described or referred to in section 42 of the *Transfer of Land Act 1958*; and
- 4.9.4 until this Agreement is recorded on the folio of the Register which relates to the Land, the Owner will not sell, transfer, dispose of, assign, mortgage or otherwise part with possession of the Land or any part of the Land without first disclosing to any intended purchaser, transferee, assignee or mortgagee the existence and nature of this Agreement.

5 GOODS AND SERVICES TAX

5.1 Definitions and expressions

Expressions used in this Agreement that are defined in the GST Act have the same meaning as given to them in the GST Act, unless expressed to the contrary.

5.2 Amounts payable do not include GST

Each amount, of whatever description, specified as payable by one party to the other party under this Agreement is expressed as a GST exclusive amount unless specified to the contrary.

AR380745D

23/08/2018 \$96.10 1

6

5.3 Liability to pay any GST

Subject to clause 5.4, in addition to any amount payable by one party to the other party under this Agreement in respect of a taxable supply, the party liable to pay the amount ("Recipient") must pay to the other party ("Supplier") a sum equivalent to the GST payable, if any, by the Supplier in respect of the taxable supply on the date on which the Supplier makes a taxable supply to the Recipient irrespective of when the Supplier is liable to remit any GST under this Agreement in respect of a taxable supply to any governmental authority.

5.4 Tax Invoice

A party's right to payment under clause 5.3 is subject to a Tax Invoice being delivered to the Recipient.

6 GENERAL

6.1 No fettering of Council's powers

This Agreement does not fetter or restrict the Council's power or discretion in respect of any of the Council's decision making powers including but not limited to an ability to make decisions under the *Local Government Act 1989*, and the Act or to make or impose requirements or conditions in connection with any use or development of the Land or the granting of any planning permit, the approval or certification of any plans of subdivision or consolidation relating to the Land or the issue of a Statement of Compliance in connection with any such plans.

6.2 Time of the essence

Time is of the essence as regards all dates, periods of time and times specified in this Agreement.

6.3 Governing law and jurisdiction

This Agreement is governed by and is to be construed in accordance with the laws of Victoria. Each party irrevocably and unconditionally submits to the non-exclusive jurisdiction of the courts and tribunals of Victoria and waives any right to object to proceedings being brought in those courts or tribunals.

6.4 Enforcement and severability

- 6.4.1 This Agreement shall operate as a deed between the parties and be enforceable as such in a Court of competent jurisdiction regardless of whether, for any reason, this Agreement were held to be unenforceable as an agreement pursuant to Division 2 of Part 9 of the Act.
- 6.4.2 If a Court, arbitrator, tribunal or other competent authority determines that a word, phrase, sentence, paragraph or clause of this Agreement is unenforceable, illegal or void, then it shall be severed and the other provisions of this Agreement shall remain operative.

7 NOTICES

7.1 Service of notice

A notice or other communication required or permitted, under this Agreement, to be served on a person must be in writing and may be served:

AR380745D 23/08/2018 \$96.10 173

- 7.1.1 personally on the person;
- 7.1.2 by leaving it at the person's address set out in this Agreement;
- 7.1.3 by posting it by prepaid post addressed to that person at the person's current address for service; or
- 7.1.4 by facsimile to the person's current number notified to the other party.

7.2 Time of service

A notice or other communication is deemed served:

- 7.2.1 if served personally or left at the person's address, upon service;
- 7.2.2 if posted within Australia to an Australian address, two Business Days after posting;
- 7.2.3 if served by facsimile, subject to the next clause, at the time indicated on the transmission report produced by the sender's facsimile machine indicating that the facsimile was sent in its entirety to the addressee's facsimile; and
- 7.2.4 if received after 5.00pm in the place of receipt or on a day which is not a Business Day, at 9.00am on the next Business Day.

8 INTERPRETATION

In this Agreement, unless the contrary intention appears:

- 8.1 the singular includes the plural and vice versa;
- 8.2 a reference to a document or instrument, including this Agreement, includes a reference to that document or instrument as novated, altered or replaced from time to time:
- a reference to an individual or person includes a partnership, body corporate, government authority or agency and vice versa;
- a reference to a party includes that party's executors, administrators, successors, substitutes and permitted assigns;
- 8.5 words importing one gender include other genders;
- 8.6 other grammatical forms of defined words or expressions have corresponding meanings;
- 8.7 a covenant, undertaking, representation, warranty, indemnity or agreement made or given by:
 - 8.7.1 two or more parties; or
 - 8.7.2 a party comprised of two or more persons,

is made or given and binds those parties or persons jointly and severally:



- 8.8 a reference to a statute, code or other law includes regulations and other instruments made under it and includes consolidations, amendments, re-enactments or replacements of any of them;
- 8.9 a recital, schedule, annexure or description of the parties forms part of this Agreement;
- 8.10 if an act must be done on a specified day that is not a Business Day, the act must be done instead on the next Business Day;
- 8.11 if an act required to be done under this Agreement on a specified day is done after 5.00pm on that day in the time zone in which the act is performed, it is taken to be done on the following day;
- 8.12 a party that is a trustee is bound both personally and in its capacity as trustee;
- 8.13 a reference to an authority, institution, association or body ("original entity") that has ceased to exist or been reconstituted, renamed or replaced or whose powers or functions have been transferred to another entity, is a reference to the entity that most closely serves the purposes or objects of the original entity;
- 8.14 headings and the provision of a table of contents are for convenience only and do not affect the interpretation of this Agreement.

AR380745D

EXECUTED as an agreement under Division 2 of Part 9 of the Act.

SIGNED SEALED AND DELIVERED by the Manager Statutory Planning and Building Services on behalf of CASEY CITY COUNCIL pursuant to the power delegated to that person by an Instrument of Delegation in the presence of:

Witness

Elle Dewacht

Print Name

EXECUTED by **FRONTLINK PTY LTD ACN 074 034 496** by its duly appointed attorney who is an authorised substitute attorney of Frontlink Pty Ltd's attorney Australand Residential No. 156 Pty Ltd (formerly known as Australand Industrial No. 156 Pty Ltd and appointed pursuant to power of attorney dated 14 September 2007) pursuant to power of attorney dated 27 February 2017 and at the date of execution he/she has received no notice of revocation of the power of attorney in the presence of:

Witness

TODD HYLKND

Witness name

Signature of attorney

JILL LIM

Name of Attorney

AR380745D

23/08/2018 \$96.10 173

Delivered by LANDATA®, timestamp 09/06/2023 14:43 Page 1 of 3 © State of Victoria. This publication is copyright. No part may be reproduced by any process except in accordance with the provisions of the Copyright Act 1968 (Cth) and for the purposes of Section 32 of the Sale of Land Act 1962 or pursuant to a written agreement. The information is only valid at the time and in the form obtained from the LANDATA® System. None of the State of Victoria, LANDATA®, Secure Electronic Registries Victoria Pty Ltd (ABN 86 627 986 396) as trustee for the Secure Electronic Registries Victoria Trust (ABN 83 206 746 897) accept responsibility for any subsequent release, publication or reproduction of the information.

Application to Record Notification

Section 201UB Planning and Environment Act 1987 Use to notify the Registrar of land subject to GAIC

Privacy Collection Statement: The information from this form is collected by the Registrar of Titles and is used for the purpose of maintaining publicly searchable registers and indexes.



Read this before you start

- Fill page 1 online
- Print form single sided
- Sign with a blue or black pen

Purpose

The Growth Areas Authority applies to the Registrar of Titles to record a notification on the folio(s) of the Register described at item 1 that a growth areas infrastructure contribution may be payable.

What land is subject to GAIC? 1.

Land Title 1

Volume	Falio
Land Title 2	
Volume	Folio
Other Land Titles	
see attached	listing

Does the lodging party have a customer code?

No Go to question 5

What is the customer code?

Reference

14273H

0/10/5935

Lodging party details

Lodging party

Yes

5.

Given Name(s)

Family Name/

CAA

Phone 03 9651 9600

No. Level 29 street 35 Collins St

suburb Melbourne Postcode 300.0

2. Signature/s

Growth Area Authority

& PETER SEAMER

Name of Signatory

3. Date (dd/mm/yyyy)

28/06/2010

You may lodge this form in two ways:

1. In person

Level 9, 570 Bourke Street Melbourne 3000

2. By mail

P.O. Box 500 East Melbourne 3002

AH336996N

01/07/2010 \$0 201UB

Vol/Fol	Vol/Fol	Vol/Fol	Vol/Fol	Vol/Fol	Vol/Fol	Vol/Fol
2653/464	8460/840	8926/757	9400/606	9573/296	9768/698	10287/865
2739/613	8499/602	8958/110	9400/607	9573/297	9769/001	10310/687
3351/178	8499/603.	9019/664	9400/608	9573/298	9769/550	10335/090
3431/066	8499/604	9041/695	9400/609	9573/299	9769/551	10346/417
3451/097	8499/605	9041/696	9409/902	9573/300	9769/552	10346/420
3494/753	8510/612	9047/508	9412/866	9573/301	9769/553	10353/885
3498/413	8510/613	9047/509	9418/330	9584/888	9769/554	10354/868
3529/743	8525/626	9068/407	9434/235	9584/889	9769/555	10354/869
3659/736	8525/627	9068/408	9441/095	9584/890	9769/556	10364/835
		9068/410	9441/096	9584/891	9769/558	10387/819
4024/689	8535/846					
4120/995	8559/003	9068/411	9441/097	9584/892	9769/559	10392/883
4144/695	8570/377	9068/412	9441/098	9584/894	9792/811	10392/884
4317/220	8574/170	9068/413	9441/099	9589/589	9797/850	10467/987
4643/431	8574/171	9091/159	9445/613	9603/847	9818/407	10488/902
5244/653	8589/156	9091/160	9459/267	9603/848	9818/408	10515/166
5378/559	8590/053	9091/161	9464/464	9603/849	9818/409	10515/167
5419/739	8618/945	9091/162	9464/465	9603/850	9818/410	10529/857
5623/570	8618/946	9091/163	9464/466	9613/003	9818/411	10529/858
5861/083	8618/947	9091/164	9464/467	9613/004	9818/413	10529/859
5879/798	8618/948	9091/167	9464/468	9613/006	9818/414	10529/860
5897/243	8618/949	9091/168	9464/469	9613/007	9818/415	10529/861
6153/539	8618/950	9091/169	9464/470	9622/089	9818/416	10533/550
6268/567	8645/296	9091/170	9464/472	9622/479	9818/417	10548/571
6313/505	8645/297	9091/171	9464/477	9630/985	9823/781	10555/205
6588/458	8645/298	9091/172	9464/478	9630/988	9828/775	10558/952
			•			
6828/581	8645/299	9156/474	9464/479	9637/198	9829/168	10559/138
6850/889	8645/300	9162/231	9472/647	9637/199	9829/169	10559/139
7016/149	8645/301	9162/233	9505/016	9637/200	9829/170	10578/614
7241/131	8645/302	9162/235	9506/354	9645/118	9829/171	10591/667
7297/320	8645/303	9162/236	9506/355	9645/119	9829/172	10591/669
7649/106	8645/304	9162/239	9506/356	9646/711	9829/173	10631/394
7721/063	8693/465	9164/126	9506/357	9653/943	9847/761	10631/395
8060/150	8693/466	9212/048	9506/358	9670/430	9850/172	10631/396
8105/076	8693/467	9281/403	9506/359	9670/431	9850/173	10643/019
8139/039	8693/468	9281/404	9506/360	9679/020	9891/057	10643/020
8139/040	8693/469	9281/405	9506/361	9679/022	9904/374	10662/609
8139/041	8693/470	9302/167	9511/336	9679/031	9911/058	10662/610
8139/042	8695/978	9307/840	9512/652	9690/926	9943/887	10668/112
8139/043	8716/634	9310/362	9512/655	9690/928	9943/888	10684/297
8139/044	8716/635	9317/264	9530/273	9690/929	9947/688	10684/298
8158/838	8716/636	9317/265	9531/535	9690/930	9947/689	10699/832
8164/741	8716/637	9317/266	9536/875	9692/053	9951/963	10699/833
8167/220	8733/753	9317/267	9536/876	9702/195	9961/562	10703/758
8182/120	8756/899	9317/269	9538/957	9706/679	9968/697	10703/759
8223/415	8776/891	9320/510	9546/805	9717/080		10710/963
8255/346	8776/892	9320/987	9546/806	9717/081		10710/964
8268/078	8795/871	9327/702	9546/807	9717/082		10718/731
8294/528	8810/831	9327/703	9546/808	9723/056		10728/732
	8817/127	9327/704	9546/809	9764/061		10720/732
8319/753						
8322/627	8831/247	9327/706	9547/026	9764/062		10743/778
8322/628	8833/446	9329/578	9547/027	9764/063		10803/208
8413/375	8844/913	9332/136	9547/028	9764/064		10817/497
8413/376	8889/375	9379/582	9547/030	9764/065		10817/498
8426/111	8900/410	9394/598	9550/779	9764/066		10817/864
8451/208	8901/079	9400/604	9573/295	9768/697	10276/986	10820/364

AH336996N

01/07/2010 \$0 201UB

```
Vol/Fol
         Vol/Fol
                    Vol/Fol
10821/506 11134/054 11198/849
10821/507 11134/056 11198/850
10822/764 11141/164 11198/851
10822/765 11144/531 11198/852
10825/741 11157/739 11198/853
10844/147 11166/738 11198/854
10844/148 11183/432 11198/855
10850/362 11183/433 11198/856
10850/363 11183/434 11198/857
10858/584 11184/928 11198/858
10858/585 11188/439 11198/859
10879/860 11188/800 11198/860
10891/490 11188/801 11198/861
10891/491 11188/802 11198/862
10893/012 11188/815 11198/863
10893/013 11189/027 11198/864
10893/908 11189/028 11198/865
10893/909 11189/076 11198/866
10898/975 11191/050 11198/867
10898/976 11191/089
10919/796 11192/901
10928/419 11192/902
10928/421 11192/903
10931/283 11192/904
10931/286 11192/949
10936/546 11192/950
10938/477 11196/320
10939/559 11196/321
10947/739 11196/322
10947/835 11196/323
10961/299 11196/324
10978/465 11196/325
10983/580 11196/326
10995/818 11196/327
11018/870 11196/328
11018/871 11196/329
11036/793 11196/330
11036/794 11196/331
11041/313 11196/332
11049/193 11196/333
11049/194 11196/334
11054/791 11196/335
11062/880 11196/336
11067/255 11196/337
11068/855 11196/338
11072/660 11196/339
11085/720 11196/340
11100/896 11196/341
11105/203 11196/342
11105/204 11196/343
11117/311 11196/344
11117/312 11196/345
11127/035 11198/846
```

11134/051 11198/847 11134/053 11198/848



Department of Environment, Land, Water & Planning

Electronic Instrument Statement

Copyright State of Victoria. No part of this publication may be reproduced except as permitted by the Copyright Act 1968 (Cth), to comply with a statutory requirement or pursuant to a written agreement. The information is only valid at the time and in the form obtained from the LANDATA REGD TM System. None of the State of Victoria, its agents or contractors, accepts responsibility for any subsequent publication or reproduction of the information.

The Victorian Government acknowledges the Traditional Owners of Victoria and pays respects to their ongoing connection to their Country, History and Culture. The Victorian Government extends this respect to their Elders, past, present and emerging.

Produced 09/06/2023 02:42:15 PM

Status Registered Dealing Number AU144110T

Date and Time Lodged 16/03/2021 06:32:50 PM

Lodger Details

Lodger Code 17223H Name MADDOCKS

Address Lodger Box Phone Email

Reference

TGM:7983105.001 - S1

APPLICATION TO RECORD AN INSTRUMENT

Jurisdiction VICTORIA

Privacy Collection Statement

The information in this form is collected under statutory authority and used for the purpose of maintaining publicly searchable registers and indexes.

Estate and/or Interest

FEE SIMPLE

Land Title Reference

4024/689

Instrument and/or legislation

RECORD - AGREEMENT - SECTION 173 Planning & Environment Act - section 173

Applicant(s)

Name CASEY CITY COUNCIL

Address

Street Number 0

Street Name PATRICK NORTHEAST

Street Type DRIVE

Locality NARRE WARREN

State VIC Postcode 3805

Additional Details





Department of Environment, Land, Water & Planning

Electronic Instrument Statement

Refer Image Instrument

The applicant requests the recording of this Instrument in the Register.

Execution

- 1. The Certifier has taken reasonable steps to verify the identity of the applicant or his, her or its administrator or attorney.
- 2. The Certifier holds a properly completed Client Authorisation for the Conveyancing Transaction including this Registry Instrument or Document.
- 3. The Certifier has retained the evidence supporting this Registry Instrument or Document.
- 4. The Certifier has taken reasonable steps to ensure that this Registry Instrument or Document is correct and compliant with relevant legislation and any Prescribed Requirement.

Executed on behalf of CASEY CITY COUNCIL
Signer Name KRISTIN RICHARDSON
Signer Organisation PARTNERS OF MADDOCKS

Signer Role AUSTRALIAN LEGAL PRACTITIONER

Execution Date 16 MARCH 2021

File Notes:

NIL

This is a representation of the digitally signed Electronic Instrument or Document certified by Land Use Victoria.

Statement End.



Imaged Document Cover Sheet

The document following this cover sheet is an imaged document supplied by LANDATA®, Secure Electronic Registries Victoria.

Document Type	Instrument
Document Identification	AU144110T
Number of Pages	32
(excluding this cover sheet)	
Document Assembled	

Copyright and disclaimer notice:

© State of Victoria. This publication is copyright. No part may be reproduced by any process except in accordance with the provisions of the Copyright Act 1968 (Cth) and for the purposes of Section 32 of the Sale of Land Act 1962 or pursuant to a written agreement. The information is only valid at the time and in the form obtained from the LANDATA® System. None of the State of Victoria, LANDATA®, Secure Electronic Registries Victoria Pty Ltd (ABN 86 627 986 396) as trustee for the Secure Electronic Registries Victoria Trust (ABN 83 206 746 897) accept responsibility for any subsequent release, publication or reproduction of the information.

The document is invalid if this cover sheet is removed or altered.

© State of Victoria. This publication is copyright. No part may be reproduced by any process except in accordance with the provisions of the Copyright Act 1968 (Cth) and for the purposes of Section 32 of the Sale of Land Act 1962 or pursuant to a written agreement. The information is only valid at the time and in the form obtained from the LANDATA® System. None of the State of Victoria, LANDATA®, Secure Electronic Registries Victoria Pty Ltd (ABN 86 627 986 396) as trustee for the Secure Electronic Registries Victoria Trust (ABN 83 206 746 897) accept responsibility for any subsequent release, publication or reproduction of the information.

CASEY.VIC.GOV.AU



Agreement under Section 173 of the Planning and Environment Act 1987



Date # 103 /2021

Subject Land: 1/1275 Pound Road, Clyde North "Honour Village Estate"

Purpose of Agreement: WIK for Infrastructure Projects, Land Projects and P.O.S.

Casey City Council

and

Frontlink Pty Ltd



Contents

1.	Definitions	4
2.	Interpretation	7
3.	Purposes of and reasons for this Agreement	8
4.	Agreement required	8
5	-Payment-of-Development-Infrastructure Levy	<u>8</u>
6.	Works In Kind – Infrastructure Projects	9
7	-Land Projects and Open Space Land	12
8.	Specific obligations	14
9.	Parties' acknowledgments	15
10.	Acknowledgement by the Parties	15
11.	Owner's further obligations	15
12.	Agreement under Section 173 of the Act	17
13.	Owner's Warranties	17
14.	Successors in title	17
15.	General matters	17
16.	GST	18
17.	Dispute Resolution	
18.	GAIC	19
19.	Commencement of Agreement	
21.	Ending of Agreement	19
Schedul	e 1	21
Schedul	e 2	22
	e 3	
Schedul	e 4	26
Schedul	e 5	28
Schedul	e 6	29
Schedul	e 7	30



Agreement under Section 173 of the Planning and Environment Act 1987



Dated = 1 = 3 / 2021

Parties

Name	Casey City Council
Address	Municipal Offices, Bunjil 2 Patrick Northeast Drive, Narre Warren Victoria
Short name	Council
30 - A.	
Name	Frontlink Pty Ltd ACN 074 034 496
Address	80 Clarendon Street, Southbank, Victoria
Short	Owner
name	

Background

- A. Council is the responsible authority for the Planning Scheme. Council is also the Collecting Agency and the Development Agency under the Development Contributions Plan.
- B. Council enters into this Agreement in its capacity as the responsible authority and in so far as it is able to do so, as the Collecting Agency and the Development Agency under both the Clyde North DCP and the Clyde DCP.
- C. The Owner is or is entitled to be the registered proprietors of the Subject Land. Frontlink Pty Ltd owns the Subject Land and enters into this Agreement as Trustee for Natalie Mondous Family Trust ABN 25 154 256 300
- D. The Clyde North DCP applies to the Subject Land. It specifies the development contributions required to be paid by those developing land within the area covered by the Development Contributions Plan. Certain of the Infrastructure Projects are also funded by the Clyde DCP.
- E. The Owner has asked Council for permission to carry out the Infrastructure Projects, and Council has agreed, in return for a credit against the Owner's obligation to pay the Development Infrastructure Levy.
- F. Council has offered, and the Owner has accepted, for the Land Projects to vest or transfer to Council in return for a cash reimbursement having regard to the availability of funds in the Clyde North DCP. For the avoidance of doubt, Council has already acknowledged that there are sufficient funds in the Clyde North DCP for the Immediate Land Projects to be subject to a cash reimbursement.



- G. Council has agreed to allow the Owner to transfer or vest the Open Space Land in Council in return for a Credit against the Owner's obligation under clause 53.01 of the Planning Scheme to make the Public Open Space Contribution.
- H. The terms and conditions for the matters set out in Background E, F and G are set out in this Agreement.
- I. The Owner enters into this Agreement in satisfaction of Condition 9 of Planning Permit

 PInA00048/16-issued-on-27-April-2017.

The Parties agree:

1. Definitions

In this Agreement unless the context admits otherwise:

Act means the Planning and Environment Act 1987.

Actual Cost of Construction means the actual price of a contract in respect of the delivery of the Infrastructure Project including all project design and investigation and project and program management fees as detailed in the relevant Preliminary Estimate of Development Costs contained in the relevant Development Contributions Plan.

Agreed Land Value means the Agreed Land Value specified in Schedule 3.

Agreed Project Value means the amount specified in Schedule 2 (plus Indexation) or the Actual Costs of Construction, whichever is the lesser or any other amount which has been specifically agreed to in writing by Council.

Agreement means this Deed as amended from time to time.

Approved Plans means the plans and specifications of the Infrastructure Projects approved by Council under clause 6.4 of this Agreement.

Certificate of Practical Completion means a certificate in writing prepared by Council (or VicRoads where applicable) stating that an Infrastructure Project has been completed to the satisfaction of Council and VicRoads (where applicable).

Collecting Agency and Development Agency have the same meaning as in the Clyde North DCP and the Clyde DCP.

Consent Fee means a fee payable by the Owner to Council for deciding whether to give consent for anything this Agreement provides must not be done without Council's consent, and which is payable at the rate of:

- (a) \$325.80 if paid within 12 months from the date that this Agreement commences; or
- (b) \$325.80 plus Indexation if paid at any time after 12 months from the date that this Agreement commences.

Construction Procedures means the procedures set out in Schedule 1 of this Agreement.

Credit means a credit in the amount of, or part of, the Agreed Project Value for the relevant Infrastructure Project or the Indexed value of the Other Land Project, as the case may be, against the amount of the Development Contribution Levy that the Owner is obliged to pay



for the Subject Land under this Agreement and the Clyde North Development Contributions Plan.

Current Address means:

- for Council, the address shown on page one of this Agreement, or any other address listed on Council's website; and
- (b) for the Owner, the address shown on page one of this Agreement or any other address provided by the Owner to Council for any purpose relating to the Subject Land.

Current Email means:

- (a) for Council, caseycc@casey.vic.gov.au, or any other email address listed on Council's website: and
- (b) for the Owner, any email address provided by the Owner to Council for the express purpose of electronic communication regarding this Agreement.

Defects Liability Period means the period of 12 months from the issue of a Certificate of Practical Completion for an Infrastructure Project.

Designs means detailed design and engineering plans and specifications of an Infrastructure Project.

Development Infrastructure Levy has the same meaning as in the Clyde North Development Contributions Plan. In this Agreement subject to clause 5.4, it means the levy payable per developable hectare at the rate specified in the Clyde North Development Contributions Plan for the Subject Land.

Development Contributions Plan (or DCP) means either the Clyde North Development Contributions Plan dated August 2011, as amended from time to time, being an incorporated document in the Planning Scheme or the Clyde Development Contributions Plan dated October 2014, as amended from time to time, also being an incorporated document in the Planning Scheme, as appropriate.

EMLevy means the Melbourne Strategic Assessment Environmental Mitigation Levy under the *Melbourne Strategic Assessment (Environment Mitigation Levy) Act 2020.*

Endorsed Plan means the plan endorsed with the stamp of Council from time to time as the plan forming part of the Planning Permit.

Equalisation Payment means the amount calculated in accordance with Schedule 4 described as the equalisation payment required to be paid by the Owner or Council as the case may be. This amount is calculated by reference to the percentage difference between:

- (a) the area of Open Space Land that the Owner is required to transfer to or vest in Council under this Agreement, the Clyde North Development Contributions Plan or the PSP as relevant, or a condition on a planning permit in respect of the Subject Land; and
- (b) the public open space contribution that the Owner is required to make under clause 53.01 of the Planning Scheme.

GAIC means the Growth Areas Infrastructure Contribution under the Act.



Immediate Land Project means a Land Project specified in Schedule 3.

Indexation (or **Index** or **Indexed**) means periodic adjustment of an amount carried out in accordance with the method and on the date which are specified in the Clyde North Development Contributions Plan and the Clyde Development Contributions Plan as appropriate.

Infrastructure Project means the projects specified in Schedule 2 of this Agreement.

Inherent GAIC Liability means the current or future liability of the Subject Land for GAIC upon the happening of a GAIC event as defined and described in the Act.

Land Project means a land project applicable to the Subject Land under the Clyde North DCP other than Open Space Land.

Landscape Components means the soft and hard landscaping components of an Infrastructure Project or Open Space Land and includes all tree and shrub planting, grass seeding or turf, paving, bollards, watering systems and the like.

Landscape Maintenance Period means the maintenance of the Landscape Components for the period of 24 months from the issue of a Certificate of Practical Completion for an Infrastructure Project or Open Space Land.

Localised Infrastructure means works, services or facilities necessitated by the subdivision or development of land including but not limited to provision of utility services such as water supply, stormwater drainage, sewerage, gas and electricity services, telecommunications infrastructure and local roads, bridges, culverts and other water crossings, any required associated traffic control measures and devices. For the purposes of this Agreement, Localised infrastructure does not include the infrastructure that is included in a Development Contributions Plan or other infrastructure that is in the nature of regional or state infrastructure.

Lot means a lot on the Endorsed Plan.

Open Space Land means the land for passive open space as set out in Schedule 4.

Other Land Project means a Land Project other than an Immediate Land Project.

Owner means the persons or a person registered or entitled from time to time to be registered by the Registrar of Titles as proprietor or proprietors of an estate in fee simple of the Subject Land or any part of it and includes a Mortgagee-in-possession.

Owner's obligations includes the Owner's specific obligations and the Owner's further obligations.

Party or parties means the parties to this Agreement but does not include a person who has transferred or otherwise disposed of all of their interests in the Subject Land.

Planning Permit means the planning permit(s) specified in Schedule 7 authorising the use and / or development of the Subject Land in accordance with the Endorsed Plan.

Planning Scheme means the Casey Planning Scheme and any other planning scheme that applies to the Subject Land.

PSP means the Clyde North Precinct Structure Plan.



Provision Trigger means the provision trigger or milestone specified in Schedule 2 or Schedule 3 or Schedule 4 as the case may be.

Public Infrastructure Plan means a plan labelled 'Public Infrastructure Plan' approved from time to time by Council under the Planning Permit.

Registrar has the same meaning as the Transfer of Land Act 1958.

Residential Lot-means-a lot-created as a result-of-the subdivision of the Subject Land which in the opinion of Council acting reasonably is of a size and dimension such that it is intended to be developed as a housing lot without further subdivision.

Road 42 means Road 42 identified on the Public Infrastructure Plan and being the local east west road shown immediately to the north of Immediate Land Project designated OS-02 in Schedule 3 and the school designated State Secondary School 7 – 12 in Plan 2 of the Clyde North DCP.

Satisfaction Fee means a fee payable by the Owner to Council for determining whether any one of the Owners obligations has been undertaken to Council's satisfaction, or for deciding whether to give consent for anything this Agreement provides must not be done without Council's consent, and which is payable at the rate of:

- (a) if paid within 12 months of the date this Agreement commences, \$325.80; or
- (b) if paid at any time after 12 months of the date this Agreement commences, \$325.80 plus Indexation.

Schedule means a schedule to this Agreement.

Stage means a specified stage of the development of the Subject Land as identified in any staging plan forming part of plans endorsed under the Planning Permit.

Statement of Compliance means a Statement of Compliance under the Subdivision Act 1988.

Subject Land means the land listed in Schedule 5 of this Agreement and any reference to the Subject Land includes any lot created by the subdivision of any lot comprising the Subject Land or any part of it.

Total Agreed Land Value means the total amount of the Agreed Land Value of all Immediate Land Projects as specified in Schedule 3.

Wetlands Reserve means the waterway / drainage reserve / wetlands on the Subject Land generally in accordance with the PSP and Public Infrastructure Plan.

2. Interpretation

In this Agreement unless the context admits otherwise:

- 2.1 the singular includes the plural and vice versa;
- 2.2 a reference to a gender includes all genders;



- a reference to a person includes a reference to a firm, corporation or other corporate body and that person's successors in law;
- 2.4 any agreement, representation, warranty or indemnity by 2 or more persons (including where 2 or more persons are included in the same defined term) binds them jointly and severally;
- 2.5 a term used has its ordinary meaning unless that term is defined in this Agreement. If a term is not defined in this Agreement and it is defined in the Act, it has the meaning as defined in the Act;
- a reference to an Act, regulation or the Planning Scheme (including any incorporated document)-includes any Act, regulation or amendment amending, consolidating or replacing the Act, regulation or Planning Scheme (including any incorporated document);
- 2.7 the Background forms part of this Agreement;
- 2.8 the Owner's obligations take effect as separate and several covenants which are annexed to and run at law and equity with the Subject Land; and
- any reference to a clause, page, condition, attachment or term is a reference to a clause, page, condition, attachment or term of this Agreement.

3. Purposes of and reasons for this Agreement

The Parties acknowledge and agree that the purposes of and reasons for this Agreement are to:

- 3.1 record the terms and conditions on which the Owner will undertake the Infrastructure Projects
- 3.2 record the terms and conditions on which the Owner will transfer to or vest in Council the Land Projects
- 3.3 record the terms and conditions on which the Owner will transfer to or vest in Council the Open Space Land; and
- 3.4 achieve and advance the objectives of planning in Victoria and the objectives of the Planning Scheme in respect of the Subject Land.

4. Agreement required

Subject to clause 21, the Parties agree that this Agreement will continue to be required until the Owner has complied with all of the Owner's obligations.

5. Payment of Development Infrastructure Levy

The Parties agree that:

- 5.1 subject to clause 5.3 the Owner is required to pay the Development Infrastructure Levy in cash on a stage-by-stage basis subject to -
 - 5.1.1 the Owner's entitlement to a Credit and



5.1.2 the provisions of this Agreement;

- 5.2 any component of the Development Infrastructure Levy in respect of the Subject Land which is not offset by an entitlement to a Credit must be paid to Council prior to the issue of the Statement of Compliance for the next stage of the subdivision of the Subject Land.
- the Development Infrastructure Levy payable by the Owner in respect of those Stages of development under the Planning Permit for which it seeks a Statement of Compliance under the Subdivision Act_1988 prior to 1 July_2021 is to be adjusted so that, instead of the amount required to be paid in accordance with the Clyde North DCP, the Development Infrastructure Levy is to be recalculated so as to incorporate and take into account the Agreed Land—Values as the values for the Immediate Land Projects comprised in the Clyde North DCP.
- for the Stages of development of the Subject Land referenced in the Planning Permit in respect of which a Statement of Compliance is issued after 1 July 2021, the Development Infrastructure Levy payable is to be in accordance with clause 5.5.
- for the purpose of the subsequent periodic re-calculation of the Development Infrastructure Levy at least in respect of the Subject Land under the Clyde North Development Contributions Plan, Council:
 - 5.5.1 will fix the land values for all completed land projects (other than the Immediate Land Projects) in the Clyde North Development Contributions Plan as at the land value used to calculate the levy as at 1 July 2020;
 - 5.5.2 will fix the land values of the Immediate Land Projects at the Agreed Land Value;
 - 5.5.3 may continue to Index any Infrastructure Project in accordance with the Development Contributions Plan; but
 - 5.5.4 will fix the cost of each Infrastructure Project at the Agreed Project Value upon the issued of a Certificate of Practical Completion of that Infrastructure Project in accordance with this Agreement.
- for the purpose of clause 5.5, a land project is *completed* when the land project has either vested in Council or the relevant owner of that land project has agreed to vest the land project in Council for a fixed land value.

6. Works In Kind – Infrastructure Projects

6.1 Owner to carry out Infrastructure Project

The Owner covenants and agrees that, subject to clause 6.2 unless the Owner has been notified in writing by Council that an Infrastructure Project is to be delivered by a third party or Council, the Owner must:

- (a) carry out and construct each Infrastructure Project specified in Schedule 2 in accordance with the Approved Plans;
- (b) prior to the Provision Trigger identified in Schedule 2; and
- (c) for the Agreed Project Value.



6.2 Access for Infrastructure Project

Where the land related to an Infrastructure Project has been vested in or transferred to Council prior to the Provision Trigger for that Infrastructure Project, the Owner and Council must use their best endeavours to enter into an agreement on reasonable terms to provide for access to that land to allow the undertaking of the Infrastructure Project.

6.3 Payment of Agreed Project Value

The Owner acknowledges and agrees that where an Infrastructure Project is provided by the Owner, the Agreed Project Value will be paid -

- (a) first as a Credit against the Owner's liability to pay the Development Infrastructure Levy -
 - (i) in any manner described in and set out in Schedule 2;and
 - (ii) at the time set out in Schedule 2
 - and then upon the exhaustion of any Credit -
- (b) as a cash payment to the Owner (where the Agreed Project Value is greater than the Owner's total liability to pay the Development Infrastructure Levy).

6.4 Design and construction of Infrastructure Projects

The Owner agrees that, except with the prior written consent of Council:

- 6.4.1 the Owner will, at its cost, prepare the plans and specifications of each Infrastructure Project and submit those plans and specifications to Council for approval;
- 6.4.2 the plans and specifications must:
 - (a) be to the satisfaction of Council and the Development Agency:
 - (b) comply with any relevant standard in the relevant Development Contributions Plan; and
 - (c) comply with any conditions or requirements of any relevant planning permit or the Planning Scheme;
- 6.4.3 approval of the Designs by Council and the Development Agency will be reflected in a set of plans and specifications endorsed by Council as the Approved Plans;
- 6.4.4 the Owner will obtain all necessary permits and approvals for the Infrastructure Projects;
- 6.4.5 prior to entering into any contract for the Infrastructure Projects, the Owner will submit to Council for approval:
 - (a) information as requested by Council which is sufficient for Council to satisfy itself that the price of the contract is a competitive price;
 - (b) a copy of the detailed cost schedules including quantities, unit rates and identification of any provisional items; and



- (c) a copy of the proposed construction program;
- 6.4.6 in carrying out the Infrastructure Projects, the Owner must provide for the protection of people and property in accordance with appropriate occupational health and safety plans and practices; and
- 6.4.7 the Owner will:
 - (a) construct the Infrastructure Projects in accordance with the Approved Plans
 to the satisfaction of Council unless Council has approved in writing a
 variation from the Approved Plans; and
 - (b) comply with the Construction Procedures.

6.5 Certificate of Practical Completion

The Owner covenants and agrees that:

- 6.5.1 the issue of a Certificate of Practical Completion by Council in its capacity as Development Agency is subject to compliance with this Agreement and the Construction Procedures; and
- 6.5.2 following the issue of a Certificate of Practical Completion, the Owner:
 - (a) must provide Council with a copy of any maintenance information, operational manual or other material which is reasonably required for the ongoing operation and maintenance of the Infrastructure Project;
 - (b) must provide a copy of any certificate, consent or approval required by any authority for the carrying out, use or occupation of the Infrastructure Project;
 - is responsible for the maintenance of the Landscape Components in good order, condition and repair to the satisfaction of Council for the Landscape Maintenance Period; and
 - is responsible for the repair of any defects during the Defects Liability Period.

6.6 Credit

The Parties agree that:

- 6.6.1 upon the issue of a Certificate of Practical Completion in respect of any particular Infrastructure Project, the Owner will be entitled to a Credit for that Infrastructure Project in the amount of the Agreed Project Value as described in Schedule 2;
- 6.6.2 upon the provision of a Credit and or payment to the Owner in respect of an Infrastructure Project, Council's obligations to the Owner in respect of that Infrastructure Project are complete but the Owner's obligations for maintenance and repair of defects under this Agreement remain;.
- 6.6.3 where pursuant to clause 6.6.1 a Credit is due to the Owner in respect of one or more Infrastructure Projects, the Owner shall not be required to pay the Development Infrastructure Levy payable in accordance with the Clyde North Development Contributions Plan and this Agreement to the extent of the Credit that is due to the Owner; and



6.6.4 At the time of the issue of a Statement of Compliance for the final Stage of the development of the Subject Land, Council must pay the Owner a cash amount to the extent that the Agreed Project Value is greater than the Owner's total liability to pay the Development Infrastructure Levy for the Subject Land.

7. Land Projects and Open Space Land

7.1 Immediate Land Projects

- 7.1.1 Council and the Owner acknowledge and agree that each Immediate Land Project is to be provided to Council by way of vesting each Immediate Land Project in Council by the creation of reserves for the relevant purposes as identified by Council pursuant to the process set out in section 35 of the Subdivision Act 1988 as soon as reasonably practicable.
- 7.1.2 The Owner must at its cost (including SPEAR lodgement costs) prepare the plan(s) of subdivision under section 35 of the *Subdivision Act 1988* on behalf of Council and Council must subject to the usual requirements as relevant expeditiously certify that or those plan(s) of subdivision once submitted on the process known as "SPEAR".
- 7.1.3 The parties must co-operate with each other to enable prompt lodgement of the plan(s) of subdivision prepared under this clause 7.1 including but not limited to signing all documents and doing all things reasonably necessary to facilitate lodgement.
- 7.1.4 Council must pay the Owner in cash the Total Agreed Land Value within 90 days of Council receiving the notification by the Registrar of Titles of the vesting of the last of the parcels comprising the Immediate Land Projects in Council.
- 7.1.5 Council and the Owner acknowledge and agree that any works or servicing which would normally be undertaken prior the vesting of any of the Immediate Land Projects in Council will be undertaken by the Owner after the vesting of the Immediate Land Project in Council in accordance with the requirements of the relevant Stage. The parties agree that purpose of this clause 7.1.5 is to enable prompt vesting of the Immediate Land Projects.
- 7.1.6 For the avoidance of doubt, the parties agree that the Owner may prepare one or more than one plan to vest the Immediate Land Projects in Council and in any order as long as it is consistent with this Agreement.
- 7.1.7 Nothing in this clause 7.1 shall operate to prevent the Owner from applying to Council to amend the order of the staging of the plans (including any re-certification of plans) for the Immediate Land Projects relative to the development of the Subject Land. Council must expeditiously consider any application to amend the order (including re-certification) to enable the Immediate Land Projects to precede any Stage of the development of the Subject Land and prompt vesting of the Immediate Land Projects.
- 7.1.8 The parties agree that any GAIC and EMLevy which is or may become payable in respect of an Immediate Land Project upon its provision to Council is to be paid by Council. For the avoidance of doubt, the Owner is responsible for all and any GAIC and EMLevy on any of its own land not being provided to Council.



7.2 Other Land Projects and Open Space Land

Council and the Owner covenant and agree that:

- 7.2.1 Subject to this Agreement, the Owner will transfer to or vest in Council any Other Land Project prior to or concurrent with the Stage in accordance with the Public Infrastructure Plan.
- 7:2.2 Subject to clause 7:2.3, Council must pay the Owner in cash the Indexed value for the Other Land Project in accordance with the Clyde North DCP as at the day of the transfer or vesting. Payment must be made within 30 days of Council receiving notification by the Registrar of Titles of the vesting or transfer of the Other Land Project in Council.
- 7.2.3 Where there are insufficient funds available in the Clyde North DCP for the cash payment under clause 7.2.2, Council must give the Owner written notice at the time of the issue of a Statement of Compliance for the relevant Stage notifying the Owner that there are insufficient funds in the Clyde North DCP for the cash payment.
- 7.2.4 Upon receipt of written notice under clause 7.2.3, payment to the Owner for the Indexed value of the Other Land Project will be made:
 - (a) first as a Credit against the Owner's liability to pay the Development Infrastructure Levy for the Stage; and then
 - (b) as a cash payment to the Owner in accordance with clause 7.2.2 where there are sufficient funds available in the Clyde North DCP at the time of the issue of a Statement of Compliance for any subsequent Stage or otherwise as a Credit against the Owner's liability to pay the Development Infrastructure Levy for the subsequent Stage; and then
 - (c) immediately following the final Stage of the development of the Subject Land, as a cash payment to the Owner within 30 days of Council receiving notification by the Registrar of Titles of the vesting or transfer of the Other Land Project in Council where the Agreed Project Value is greater than the Owner's total liability to pay the Development Infrastructure Levy for the relevant Stage.

7.3 Landscaping of Open Space Land

- 7.3.1 The Owner covenants and agrees that all Open Space Land to be transferred to or vested in Council must be landscaped at the Owner's cost in accordance with any landscape masterplan and any subsequent detailed landscape construction plan approved under the Planning Permit in relation to the Subject Land to the satisfaction of Council prior to the land being vested in Council and the Landscape Components must then be maintained in good order and repair for the Landscape Maintenance Period.
- 7.3.2 The Parties agree that after the expiry of the Landscape Maintenance Period and the Defects Liability Period, maintenance of the works and repair of any defects in respect of the Open Space Land, as the case may be becomes the responsibility of Council.



8. Specific obligations

8.1 Public Infrastructure Plan

The Owner covenants and agrees that subject to this Agreement, the Owner will comply with and implement any Public Infrastructure Plan.

8.2 Provision of Road 42

The Owner must at its cost in each and every respect complete construction of Road 42 as a local access road by 30 June 2023 or such other date as is agreed with Council.

8.3 Open Space Land and Equalisation Payment

Council and the Owner covenant and agree that subject to this Agreement:

- 8.3.1 the Owner will vest in Council the Open Space Land specified in Schedule 4 prior to the Provision Trigger identified in Schedule 4;
- 8.3.2 Council will pay to the Owner the Equalisation Payment specified in Schedule 4 prior to the Provision Trigger identified in Schedule 4; and
- 8.3.3 upon complying with clause 8.3.1, the Owner has fulfilled its obligation in relation to the Subject Land under the Planning Scheme in relation to the Open Space Land.

8.4 Condition 48 of Planning Permit

Despite any provision in this Agreement that may be to the contrary, Council acknowledges and agrees that the Owner is not required to undertake the servicing or works referred to in condition 48 of Planning Permit PlnA00048/16 issued on 27 April 2017 in relation to the Immediate Land Project designated OS02 in the Clyde North DCP and is relieved of all obligations under that condition for that Immediate Land Project.

8.5 Co-Operation

Council and the Owner must co-operate to make any necessary changes to the Planning Permit, Public Infrastructure Plan, Endorsed Plans or staging of any plans including plans of subdivision (including but not limited to allowing for immediate vesting of the Immediate Land Projects and Wetlands Reserve, if applicable) as may be reasonably necessary to give effect to this Agreement or to make those documents consistent with this Agreement.

8.6 Wetlands Reserve

- 8.6.1 The parties acknowledge that Council has provided its in-principal support for the rezoning of the Wetlands Reserve to Urban Floodway Zone. For the avoidance of doubt, this does not imply or require that Council will act as Planning Authority for the purposes of any such rezoning.
- 8.6.2 Council must produce to the Owner within 7 days of being requested to do so, written confirmation to the satisfaction of the Owner as to its support under clause 8.6.1.
- 8.6.3 Subject to the execution of this Agreement and the completion of all other normal requirements prerequisite to the certification of plans, Council must expeditiously process the certification of any plan(s) of subdivision for seeking to subdivide the Subject Land to create a lot, reserve or otherwise for the Wetlands Reserve (subject to the consent of Melbourne Water) pursuant to the process set out in s 35 of the Subdivision Act 1988.



9. Parties' acknowledgments

9.1 Agreed Land Value

The Parties agree that:

- 9.1.1 the Agreed Land Value replaces the market value and any other method of calculating compensation payable to a person under the Land Acquisition and Compensation Act 1986 and the Act in respect of Land Project; and
- 9.1.2 upon payment being made in accordance with this Agreement whether as a monetary amount or by a Credit in respect of the Agreed Land Value or any other amount agreed to be paid under this Agreement in respect of any land, no other compensation is payable for the effect of severance or for solatium as those terms or concepts are understood in the context of the Land Acquisition and Compensation Act 1986 or for any other category of or form of loss or compensation in respect of Land Project.

9.2 Agreed Land Value composition

The Owner and Council agree that the Agreed Land Value includes all transfer costs, costs of plans of subdivision, registration fees and the like or any other amount which has been specifically agreed to in writing by Council.

9.3 Environmental Assessment

The Owner agrees that that prior to vesting Open Space Land in Council, the Owner must provide Council with an environmental assessment prepared by a properly qualified environmental consultant that clearly and unequivocally states that the Open Space Land is suitable to be used and developed for purpose for which it is intended.

10. Acknowledgement by the Parties

The Parties acknowledge and agree that:

- 10.1.1 this Agreement relates only to infrastructure that is commonly funded by a development contributions plan and not Localised Infrastructure; and
- 10.1.2 compliance with the obligations of this Agreement does not relieve the Owner of any obligation imposed by Council or a Tribunal to provide Localised Infrastructure which obligation may be imposed as a requirement in a planning permit for the subdivision or development of the Subject Land.

11. Owner's further obligations

11.1 Notice and registration

The Owner must bring this Agreement to the attention of all prospective occupiers, purchasers, lessees, licensees, mortgagees, chargees, transferees and assigns.

11.2 Further actions

The Owner:



- 11.2.1 must do all things necessary to give effect to this Agreement;
- 11.2.2 consents to Council applying to the Registrar of Titles to record this Agreement on the certificate of title of the Subject Land in accordance with section 181 of the Act; and
- 11.2.3 agrees to do all things necessary to enable Council to do so, including:
 - (a)—sign-any-further-agreement, acknowledgment or document; and
 - (b) obtain all necessary consents to enable the recording to be made.

11.3 Fees

Within 14 days of a written request for payment, the Owner must pay to Council any Satisfaction Fee reasonably owing in accordance with this Agreement.

11.4 Council's costs to be paid

Unless otherwise specified in this Agreement, each party must bear its own costs and expenses (including reasonable legal expenses) relating to this Agreement, including:

- 11.4.1 drafting, finalising, signing and recording this Agreement;
- 11.4.2 drafting, finalising and recording any amendment to this Agreement;
- 11.4.3 determining whether any of the Owner's obligations have been undertaken to Council's satisfaction; and
- 11.4.4 preparing, drafting, finalising and recording any document to give effect to the ending of this Agreement.

11.5 Time for giving consent

If Council makes a request for payment of:

- 11.5.1 a fee under clause 11.3; or
- 11.5.2 any costs or expenses under clause 11.4

the Parties agree that Council will not decide whether the Owners' obligation have been undertaken to Council's satisfaction, or whether to grant the consent sought, until payment has been made to Council in accordance with the request.

11.6 Interest for overdue moneys

- 11.6.1 The Owner must pay to Council interest at the same rate applied under section 172 of the *Local Government Act* 1989 and any amount due under this Agreement that is not paid by the due date.
- 11.6.2 If interest is owning, Council will apply any payment made to interest and any balance of the payment to the principal amount.

11.7 Notification of compliance with Owner's obligations

The Owner must notify Council of its compliance with all of the Owner's obligations.



12. Agreement under Section 173 of the Act

Without limiting or restricting the respective powers to enter into this Agreement and, insofar as it can be so treated, this Agreement is made as a deed in accordance with section 173 of the Act.

13. Owner's Warranties

- The Owner warrants that apart from the Owner and any other person who has consented in writing to this Agreement, it is not aware of any other person that has any interest, either legal or equitable, in the Subject Land which may be affected by this Agreement.
- The Owner warrants that the Open Space Land is in an environmental condition such as to be suitable to be used and developed for the purpose for which it is intended to be put.

14. Successors in title

Until such time as a memorandum of this Agreement is recorded on the certificate of title of the Subject Land, the Owner must require successors in title to:

- 14.1.1 give effect to this Agreement; and
- 14.1.2 enter into a deed agreeing to be bound by the terms of this Agreement.

15. General matters

15.1 Notices

A notice or other communication required or permitted to be served by a Party on another Party must be in writing and may be served:

- 15.1.1 personally on the other Party;
- 15.1.2 by leaving it at the other Party's Current Address;
- 15.1.3 by posting it by prepaid post addressed to the other Party at the other Party's Current Address;
- 15.1.4 by email to the other Party's Current Email.

15.2 No waiver

Any time or other indulgence granted by Council to the Owner or any variation of this Agreement or any judgment or order obtained by Council against the Owners does not amount to a waiver of any of Council's rights or remedies under this Agreement.

15.3 Severability

If a court, arbitrator, tribunal or other competent authority determines that any part of this Agreement is unenforceable, illegal or void then that part is severed with the other provisions of this Agreement remaining operative.



15.4 No fettering of Council's powers

This Agreement does not fetter or restrict Council's power or discretion to make any decision or impose any requirements or conditions in connection with the granting of any planning approval or certifying any plan which subdivides the Subject Land or relating to any use or development of the Subject Land.

15.5 Inspection of documents

A copy of any planning permit, document or plan referred to in this Agreement is available for inspection at Council offices during normal business hours upon giving the Council reasonable notice.

15.6 Governing law

This Agreement is governed by and is to be construed in accordance with the laws of Victoria.

15.7 Time of the Essence

Unless specified otherwise, the time for a Party complying with its obligations under this Agreement is of the essence.

16. GST

- In this clause words that are defined in *A New Tax System (Goods and Services Tax) Act* 1999 have the same meaning as their definition in that Act.
- 16.2 Except as otherwise provided by this clause, all consideration payable under this Agreement in relation to any supply is exclusive of GST.
- 16.3 If GST is payable in respect of any supply made by a supplier under this Agreement, subject to clause 16.4 the recipient will pay to the supplier an amount equal to the GST payable on the supply at the same time and in the same manner as the consideration for the supply is to be provided under this Agreement.
- 16.4 The supplier must provide a tax invoice to the recipient before the supplier will be entitled to payment of the GST payable under clause 16.3.

17. Dispute Resolution

- 17.1 Except as otherwise specified in this Agreement, if any dispute arises then, subject to clause 17.5 either party may at its election:
 - 17.1.1 refer the dispute to the Tribunal for resolution to the extent permitted by the Act; or
 - 17.1.2 refer the dispute to arbitration by an arbitrator agreed upon in writing by the parties or, in the absence of such agreement the chairman of the Victorian Chapter of the Institute of Arbitrators, Australia or his nominee.
- 17.2 A party may not commence any of the processes referred to in clause 17.1 until it has complied with clauses 17.3 and 17.4.



- 17.3 If a dispute arises, then either party will send a notice of dispute in writing adequately identifying and providing details of the dispute.
- 17.4 Within 14 days after service of a notice of dispute, the parties shall confer at least once, to attempt to resolve the dispute and failing resolution of the dispute to explore and, if possible, agree on methods of resolving the dispute by other means. At any such conference each party must be represented by a person having authority to agree to a resolution of the dispute.
- 17.5 If the dispute cannot be resolved or if at any time either party considers that the other party is not making reasonable efforts to resolve the dispute, either party may by notice to the other party refer such dispute to the Tribunal (to the extent permitted by the Act) or if the Tribunal is unable to determine the matter for lack of jurisdiction then to arbitration.

18. GAIC

- 18.1 Subject to clause 7.1.8 the Owner acknowledges and agrees that apart from the land specified in Schedule 6 and Immediate Land Projects, all land transferred to or vested in Council must have any Inherent GAIC Liability discharged prior to it being transferred to or vested in Council and to the extent it is not, the Owner shall remain liable to Council for any GAIC liability incurred by Council.
- 18.2 The Parties agree that clause 18.1 survives the termination of this Agreement
- 18.3 The Owner agrees that the Owner must provide a certificate of release under section 201SY of the Act confirming the release of the applicable land referred to in clause 18.1 from its Inherent GAIC Liability.

19. Commencement of Agreement

This Agreement commences on the date specified on page one or if no date is specified on page one, the date Council executes this Agreement.

20. Amendment of Agreement

- 20.1 This Agreement may be amended in accordance with the Act.
- 20.2 If notice of a proposal to amend this Agreement is required pursuant to section 178C of the Act, the parties agree that only Council and the Owner of the Subject Land or that part of the Subject Land that is the subject of the proposal to amend this Agreement are required to be notified of the proposal.

21. Ending of Agreement

- 21.1 This Agreement ends in relation to the Subject Land or part thereof:
 - 21.1.1 when the Owner has complied with all of the Owner's obligations for that part of the Subject Land under this Agreement; or



- 21.1.2 otherwise by agreement between the Parties in accordance with section 177 of the Act
- 21.2 Notwithstanding anything in this Agreement to the contrary, this Agreement may be amended or ended at any time by agreement between the parties.
- 21.3 Upon the issue of a Statement of Compliance for a plan of subdivision for Residential Lots created over the Subject Land or earlier by agreement with Council, the Agreement ends in respect-of-that-part-of-the-Subject-Land-in-the-plan of subdivision in accordance with section 177 of the Act provided that at all times, the Agreement must remain registered on the balance of the Subject Land.
- 21.4 If notice of a proposal to end this Agreement is required pursuant to section 178C of the Act, the parties agree that only Council and the Owner of the Subject Land or that part of the Subject Land that is the subject of the proposal to end this Agreement are required to be notified of the proposal.
- Once this Agreement ends as to part of the Subject Land, Council will, within a reasonable time following a request from the Owner and at the cost of the Owner, execute all documents necessary to make application to the Registrar of Titles under section 183(2) of the Act to cancel the recording of this Agreement on the register as to that part of the Subject Land.
- On completion of all the Owner's obligations under this Agreement, Council must as soon as practicable following the ending of this Agreement and at the Owner's request and at the Owner's cost, execute all documents necessary to make application to the Registrar of Titles under section 183(2) of the Act to cancel the recording of this Agreement on the register.



Construction Procedures

Procedure for issue of Certificate of Practical Completion

- Upon the completion of the Infrastructure Project the Owner must notify Council or any other relevant authority.
- Within 14 days of receiving notice of the completion of an Infrastructure Project from the Owner, Council or any other relevant authority must inspect the Infrastructure Project and determine whether to issue the Certificate of Practical Completion.
- 3. If Council is not satisfied with the Infrastructure Project, Council may refuse to issue a Certificate of Practical Completion provided Council:
 - a. identifies in what manner or respect the Infrastructure Project is not satisfactorily completed; and
 - b. what must be done to satisfactorily complete the Infrastructure Project.
- 4. Council may, notwithstanding the detection of a minor non-compliance determine to issue a Certificate of Practical Completion if Council is satisfied that the proper completion of the outstanding matter can be secured by the payment of a financial amount to Council or the provision of some other security for the proper completion of that outstanding matter.

Access

- 5. Before accessing land owned by Council or a third party for the purpose of constructing any Infrastructure Project or undertaking any maintenance or repair of defects in respect of any Infrastructure Project in accordance with this Agreement, the Owner must satisfy Council or if requested by a third party that person, that the Owner has:
 - a. consent of the owner of land to access such land;
 - b. it has satisfied any condition of such consent.
- 6. The Owner must put in place all proper occupational health and safety plans as may be required under any law of the State of Victoria.
- Subject to the Owner satisfying any conditions of consent to access land owned by Council,
 Council will provide all reasonable access as may be required to its land in order to enable an
 Infrastructure Project to be completed, maintained or repaired in accordance with the Approved
 Plans.

Quality of work

- 8. Apart from any other requirement contained in the Agreement, all work must:
 - a. Accord with Council's Engineering Standard Drawings and Specifications unless otherwise approved;
 - use good quality materials, not involving asbestos and which are suitable for the purpose for which they are required;
 - c. be carried out in a good and workmanlike manner;
 - d. be fit and structurally sound, fit for purpose and suitable for its intended use;
 - e. not encroach on land other than the land shown in any plans or specifications approved by Council;
 - f. comprise best industry practice;
 - g. unless otherwise authorised comply with any relevant current Australian Standard; and
 - accord with a construction management plan to be prepared to the satisfaction of Council

INFRASTRUCTURE PROJECTS

Wining for Gredil	Relmbursement Payment
incling Sources	a de la compania del compania del compania de la compania del compania del compania de la compania del compania
greed Project/Value	
Milestone for	the completion of the the transfer of the transfer of the structure
=xtentioffProject	
rasinuéture	මුවේ ස ම ේලාගීම
	Proficet Reference Number

1 Infrastructure Project is a defined phrase in this Agreement.

² Always use the same description/language as set out in the approved Development Contributions Plan
³ The description entered for the Extent of Project should be clear and unambiguous to a 3rd party reader of this document.

4 Agreed Project Value is a defined phrase in this Agreement
 5 The Funding Source will either be the DCP by way of Credits / Cash or the Developer.
 6 The description entered for the Timing for Payment/Credit should be clear and unambiguous to a 3rd party read of this document.

Upon issue of a satisfactory claim by the Owner for the Agreed Project Value and the issue of a Certificate of Practical Completion for the Infrastructure Project.	Upon issue of a satisfactory claim by the Owner for the Agreed Project Value and the issue of a Certificate of Practical Completion for the Infrastructure Project.
Clyde DCP Credits or Cash reimbursement in accordance with this Agreement	Clyde DCP Credits or Cash reimbursement in accordance with this Agreement
The Agreed Project Value is the difference between the Project Amount and the amount credited or reimbursed by Council under the project to Property 53-05 (St Germain) acting reasonably with consideration to the Infrastructure Project Description and Extent of Project. The Project Amount is the amount specified in, and Indexed in accordance with, the Development Contributions Plan at the time the claim for costs is lodged. OR the Actual Cost of Construction — whichever is the lesser amount.	The Agreed Project Value is the difference between the Project Amount and the amount credited or reimbursed by Council under the project to Property 53-05 (St Germain) acting reasonably with consideration to the Infrastructure Project Description and Extent of Project. The Project Amount is the amount specified in, and Indexed in accordance with, the Development Contributions Plan at the time the claim for costs is lodged OR
Prior to issue of SOC for Stage 9 of Subdivision unless otherwise approved by Council.	Prior to issue of SOC for Stage 13 of Subdivision unless otherwise approved by Council.
As depicted in the Interim road design and described in the Preliminary Estimate of Development Costs in the appendix to the Clyde DCP.	As depicted in the Interim road design and described in the Preliminary Estimate of Development Costs in the appendix to the Clyde DCP.
The construction of the the balance of the intersection of North South Connector Road /Thompson Road	The construction of the balance of the intersection of Bells Road/Thompson Road
IN53-03	IN53-04

23

24

Upon issue of a satisfactory claim by the Owner for the Agreed Project Value and the issue of a Certificate of Practical Completion for the Infrastructure Project.	Upon issue of a satisfactory claim by the Owner for the Agreed Project Value and the issue of a Certificate of Practical Completion for the Infrastructure Project.
Clyde North DCP Credits or Cash reimbursement in accordance with this Agreement	Clyde North DCP Credits or Cash reimbursement in accordance with this Agreement
Prior to issue of The amount specified in, and Indexed in Clyde North DCP SOC for Stage accordance with, the Development Credits or Cash Contributions Plan at the time the claim reimbursement in for costs is lodged or the Actual Cost of Construction whichever is the lesser amount. Council. Clyde North DCP Credits or Cash Credits or Cash Contributions Plan at the time the claim reimbursement in for costs is lodged or the Actual Cost of Agreement amount.	The amount specified in, and Indexed in accordance with, the Development Contributions Plan at the time the claim for costs is lodged or the Actual Cost of Construction whichever is the lesser amount.
Prior to issue of SOC for Stage 13 of Subdivision unless otherwise approved by Council.	Prior to issue of SOC for Stage 13 of Subdivision unless otherwise approved by Council.
As depicted in the Interim road design and described in the Preliminary Estimate of Development Costs in the appendix to the Clyde North DCP.	As depicted in the Interim road design and described in the Preliminary Estimate of Development Costs in the appendix to the Clyde North DCP.
Soldiers Road: Construction of the extension of Soldiers Road from immediately south of the intersection between Viewbright Road and Soldiers Road through to Thompsons Road as an interim standard 2 lanes constructed to an urban standard.	Construction of signalised Intersection at Soldiers Road (North-South Arterial Road)/Local Road at Town Centre.
RD04	RD10

[7983105.001: 28877566_1]



IMMEDIATE LAND PROJECTS

TriminationDaymont		Not later than 90 days of notification by the	Registrar of the vesting of the last of the parcels or	reserves comprising	Projects in Council.										
Emilina	Grown o	Cash from Clyde North DCP		Cash from Clyde				Cash from Clyde	North DCP			Cash from Clyde	North DCP		
*Arreedilland	Value	\$6,317,500		\$350,000				\$350,000	^			\$26,203,400			\$33,220,900
Wilesianster	transferorvesting of the Lend Project	Immediately, upon execution of this	Deed	Immediately, upon	Deed Deed		\\ \\ \\ \\ \\ \\ \\ \\ \\ \\ \\ \\ \\	Immediately, upon	execution of this Deed			Immediately, upon	execution of this	Deed	Total Agreed Land Value:
Arearofithal rand	Roject	3.610ha		.200ha				.200ha				9,309ha			Tota
Tiffletoranian	refarence ⁹	Concept Ultimate Land Take Areas as	depicted in the appendix to the Clyde North DCP.	Concept Ultimate	Take Areas as	depicted in the	appendix to the Clyde North DCP.	Concept Ultimate	Intersection Land Take Areas as	depicted in the	appendix to the Clyde North DCP.	As depicted in the	appendix to the Clyde	North DCP.	
II and Project	Description?	Land for Soldiers Road- North-south	Arterial within PSP Property ID 19.	Land for	ווופו אפרווטוו וושווווא			Land for	intersection flaring			Land for Active	Playing Fields 2		
SDC DESCRIPTION	Project Reference Ge Number	RD01		RD20				RD21				0802			

⁷ The description of the *Land Project* should be clear and unambiguous.

⁸ Insert a title if the land is the whole of the land in the title. Otherwise insert a plan of survey or plan of subdivision reference number.

⁹ Insert area in square metres.

¹⁰ The Agreed Land Value is a defined phrase in this Agreement. Under this Agreement, once agreed, the Agreed Land Value does not change. In determining the Agreed Land Value, Council will have used the method described in the DCP.

fras0032_171537_308.docx

25

Casey of

Schedule 4

OPEN SPACE LAND

Viningitor Equellection Peyment				
Hindlag Source	Owner	Owner	Owner	Owner
Equalisation Payment for Open Space Lend ¹²				
Milestone for vesting of the Open Space Land	As part of or prior to the Statement of Compliance for the Stage including this Open Space Land.	As part of or prior to the Statement of Compliance for the Stage including this Open Space Land.	As part of or prior to the Statement of Compliance for the Stage including this Open Space Land.	As part of or prior to the Statement of Compliance for the Stage including this Open Space Land.
Arcaloffia Open Space Lend	.194 Ha	1.361 Ha	2.0282 Ha	0.3558 Ha
්මානේ පිනිලි මිසින්වූග්ගේ ^{න්}	NP2- The part of the land shown marked "Unencumbered Public Open Space A" on the plan prepared by Reeds Consulting titled "22344P" Version H	NP4- The part of the land shown marked "Unencumbered Public Open Space B" on the plan prepared by Reeds Consulting titled "22344P" Version H	NP6- The part of the land shown marked "Unencumbered Public Open Space C" on the plan prepared by Reeds Consulting titled "22344P" Version H	NP7- The part of the land shown marked "Unencumbered Public Open Space D" on the plan prepared by Reeds Consulting titled "22344P" Version H
open Spece Lend	~	2	ဧ	4

¹¹ A clear description of the Open Space Land is required.
¹² This is a calculated amount determined by Council in consultation with Owner.

					_	_	
Equalisati	Equalisati Public Open Space			The equivalent of the value Council	Council	Within 30 days of the	
on	Equalisation Payment for			of 0.7790 ha of the Subject		issue of a Statement	
transacti	provision under the			Land valued on the dollar		of Compliance that	
on	3.54% requirement in			per hectare rate assessed	-	transfers the last of	
	clause 53.01 of the			on a pro rata basis by		the reserve land	
	Casey Planning Scheme			reference to the englobo		listed in this table	
				value of the parent land			
				parcel, as defined in the			
				permit plans and being			
				135,225 Ha in area and			_
	7	4		assuming that the parent			
				parcel has services and			
				infrastructure available to			
				it, but not yet constructed.			
	_	7					

fras0032_171537_308.docx



TITLE PARTICULARS FOR PURPOSES OF DEFINITION OF SUBJECT LAND

Certificate of Title Volume 04024 Folio 689



Land Specified for the purposes of clause 18.1

									_	
Area	3.610ha		.200ha			.200ha			9.309ha	
Land Description		Road- North- south Arterial	Land for	intersection	flaring	Land for	intersection	flaring	Land for Active	Playing Fields 2
Project	RD01		RD20		,	RD21			0802	



Planning Permit Details

PInA00048/16 issued on 27 April 2017

Any planning permit that has not lapsed or been cancelled, issued by Council relating to the provision of an Other Land Project.



Maddocks

Signing Page

Signed, sealed and delivered as a Deed by the Parties

SIGNED SEALED AND DELIVERED by the Chief Executive Officer on behalf of Casey City Council pursuant to the power delegated to that person by an Instrument of Delegation in the presence of:

Witness

Chief Executive Officer

1	1	1					
ľ	1	1	٢	ho	_	locks	

Executed by Frontlink Pty Ltd ACN 074 034 496

in accordance with s 127 of the Corporations Act 2001:

M. Mondou S
Signature of Sole Director and Company Secretary

NATALIE MONDOUS
Print full name

BO CLARENON ST, SOUTHBANK Print address

Delivered by LANDATA®, timestamp 09/06/2023 14:43 Page 1 of 11

State of Victoria. This publication is copyright. No part may be reproduced by any process except in accordance with the provisions of the Copyright Act 1968 (Cth) and for the purposes of Section 32 of the Sale of Land Act 1962 or pursuant to a written agreement. The information is only valid at the time and in the form obtained from the LANDATA® System. None of the State of Victoria, LANDATA®, Secure Electronic Registries Victoria Pty Ltd (ABN 86 627 986 396) as trustee for the Secure Electronic Registries Victoria Trust (ABN 83 206 746 897) accept responsibility for any subsequent release, publication or reproduction of the information.

DI ALI	988 6 5 6115	.	NON:	EDITION 4		LAN NUMBER
PLAN	OF SUE	ואומי	DIUN	EDITION 1	P:	5809748G
LOCATION OF LA	ND			Council Name: Casey City Council	oil	
PARISH:	CRANBOURNE			Council Reference Number: Sub		
TOWNSHIP:				Planning Permit Reference: PlnA SPEAR Reference Number: S10		
SECTION:				Certification		
CROWN ALLOTMENT:				This plan is certified under section	on 11 (7) of the Subdi	vision Act 1988
CROWN PORTION:	59 (PART)			Date of original certification unde	er section 6 of the Sul	odivision Act 1988: 16/03/2021
TITLE REFERENCES:	Vol. 12393 Fol.	970		Public Open Space		
						or 18A of the Subdivision Act 1988 ed for: lots excluding Lots A, B, C, D
AST PLAN REFERENC	E: LOT 2 ON PS7461	70N		and E		
POSTAL ADDRESS: at time of subdivision)	1275 POUND ROA			Digitally signed by: Michele Scar	lett for Casey City Co	uncil on 21/07/2022
at time of dubantioning	OLI DE NORTH OF	,,,,		Statement of Compliance issue	ed: 21/07/2022	
MGA CO-ORDINATES: (of approximate centre of	E 355 100 N 5 783 580		NE: 55 N 94			
and in plan)	N 5763 560	GD/	A 94			
VE IDENTIFIER	STING OF ROADS OF	R RESERVES		HONOUR VILLAGE	E - RELEAS	E 1
				NUMBER OF LOTS IN THIS F	PLAN: 51 + 5 BALA	NCE LOTS
ROADS, R-1 RESERVE No. 1		ASEY CITY C ECTRICITY SI	ERVICES PTY LTD	TOTAL AREA OF LAND IN TH		a DING BALANCE LOTS 98.36ha)
					(
				DEPTH LIMITATION: DOES	NOT APPLY	
	<u> </u>		NOTA ⁻	TIONS		
MANAGEMENT ACT 2004	4.			RESTRICTION RUNS WITH A BENEFIT OF THE RESTRICT BENEFITED LAND: LOTS BENEFITED LAND: LOTS RESTRICTION: UNLESS I RESPONS CANNOT	ND BINDS THE BION IS ANNEXED 101 - 151 (BOTH II 101 - 151 (BOTH II WITH THE PRIOR BIBLE AUTHORITY BE USED EXCEPT E PROVISIONS RE 8494.	NCLUSIVE) NCLUSIVE) APPROVAL OF THE ,'THE BURDENED LAND I'N ACCORDANCE
_EGEND: A - APPUR			T INFORMATION BERING EASEMENT R	- ENCUMBERING EASEMENT	(ROAD)	STAGING:
_EGEND: A - APPUR				- ENCUMBERING EASEMENT	(ROAD)	THIS IS NOT A STAGED
EASEMENT I	TENANT EASEMENT			- ENCUMBERING EASEMENT LAND BENEFITED /IN FA	,	
EASEMENT P	URPOSE (N	E - ENCUMI	BERING EASEMENT R		,	THIS IS NOT A STAGED SUBDIVISION PLANNING PERMIT
EASEMENT P	URPOSE (N	E - ENCUMI	ORIGIN		,	THIS IS NOT A STAGED SUBDIVISION PLANNING PERMIT No. PLNA 00048/16 SURVEY: THIS PLAN IS BASED ON SURVEY THIS SURVEY HAS BEEN CONNECTED TO PERMANENT MARKS No(s)
EASEMENT PEFERENCE P	URPOSE (N	WIDTH METRES) FOR EASE 13/07/22 PS-U.DGN	ORIGIN	LAND BENEFITED /IN FA	VOUR OF	THIS IS NOT A STAGED SUBDIVISION PLANNING PERMIT No. PLNA 00048/16 SURVEY: THIS PLAN IS BASED ON SURVEY THIS SURVEY HAS BEEN CONNECTED TO PERMANENT MARKS No(s)

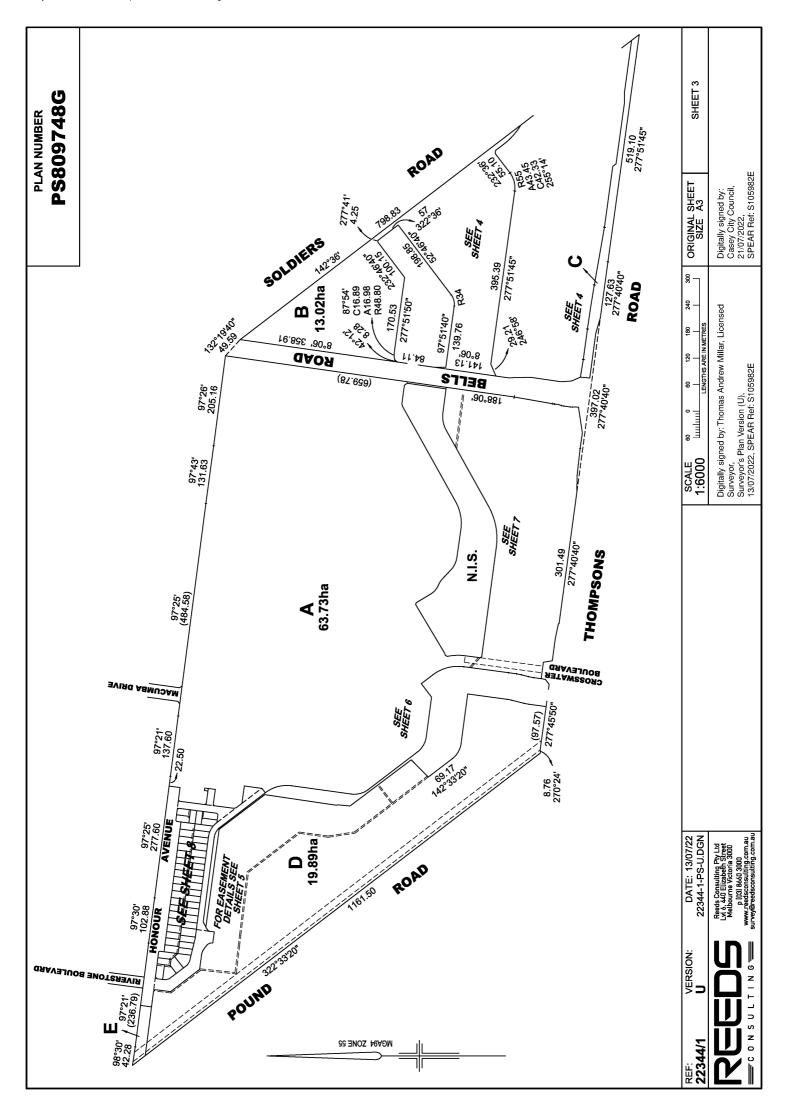
PLAN NUMBER PS809748G

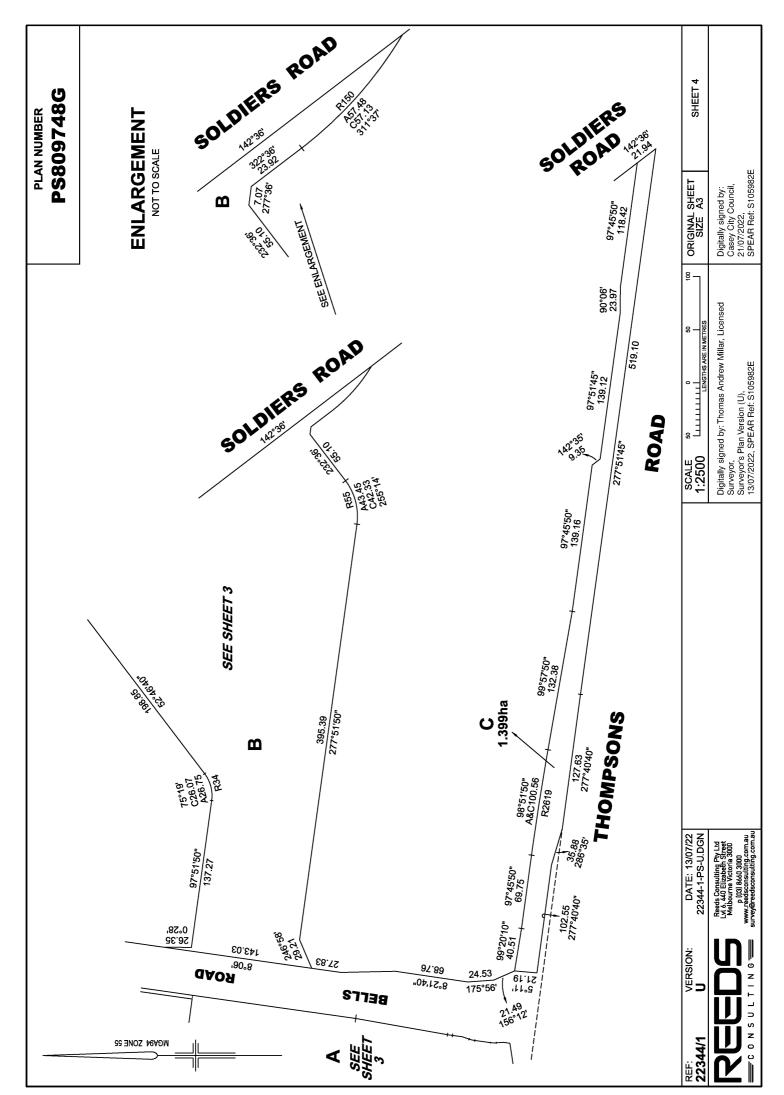
		EASE	MENT INFORMATION		
LEGEND:	A - APPURTENANT EASEMENT E - ENCU			T (ROAD)	
				1	
EASEMENT REFERENCE	PURPOSE	WIDTH (METRES)	ORIGIN	LAND BENE	FITED /IN FAVOUR OF
E-1	WATER SUPPLY & RIGHTS IN CONNECTION THEREWITH SET OUT IN AA1354	SEE DIAG.	LAND ACQUISITION & COMPENSATION ACT 1989 AND SECTION 130 WATER ACT 1989 SEE NOTIFICATION AG839707D	MELBOURNE '	WATER CORPORATION
E-2	CARRIAGEWAY	SEE DIAG.	PS807038B	LOT F	ON PS807038B
E-6, E-7	SEWERAGE	SEE DIAG.	THIS PLAN	SOUTH EAST	WATER CORPORATION
E-7	DRAINAGE	SEE DIAG.	THIS PLAN	CIT	TY OF CASEY
E-3, E-5	SEWERAGE	SEE DIAG.	PS804776D	SOUTH EAST	WATER CORPORATION
E-4, E-5	CARRIAGEWAY	SEE DIAG.	PS807036F	LOTE	ON PS807036F
REF:	VERSION: DATE: 13/07/22		NOT TO SOME	ORIGINAL SHEET	OUEET O
22344/1	U 22344-1-PS-U.DGN	Digit-H	NOT TO SCALE	ORIGINAL SHEET SIZE A3	SHEET 2
	Reeds Consulting Pty Ltd Lvl 6, 440 Elizabeth Street Melbourne Victoria 3000	Digitally signed	by: Thomas Andrew Millar, Licensed	Digitally signed by:	

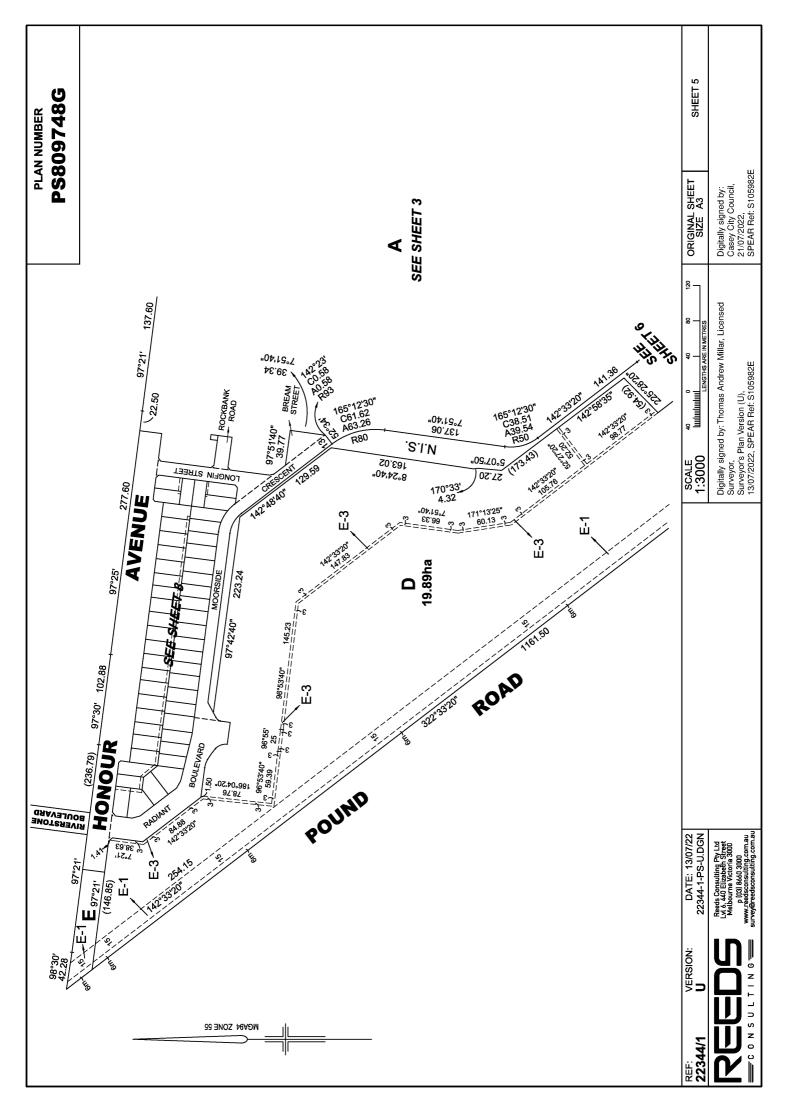
= C O N S U L T I N G =

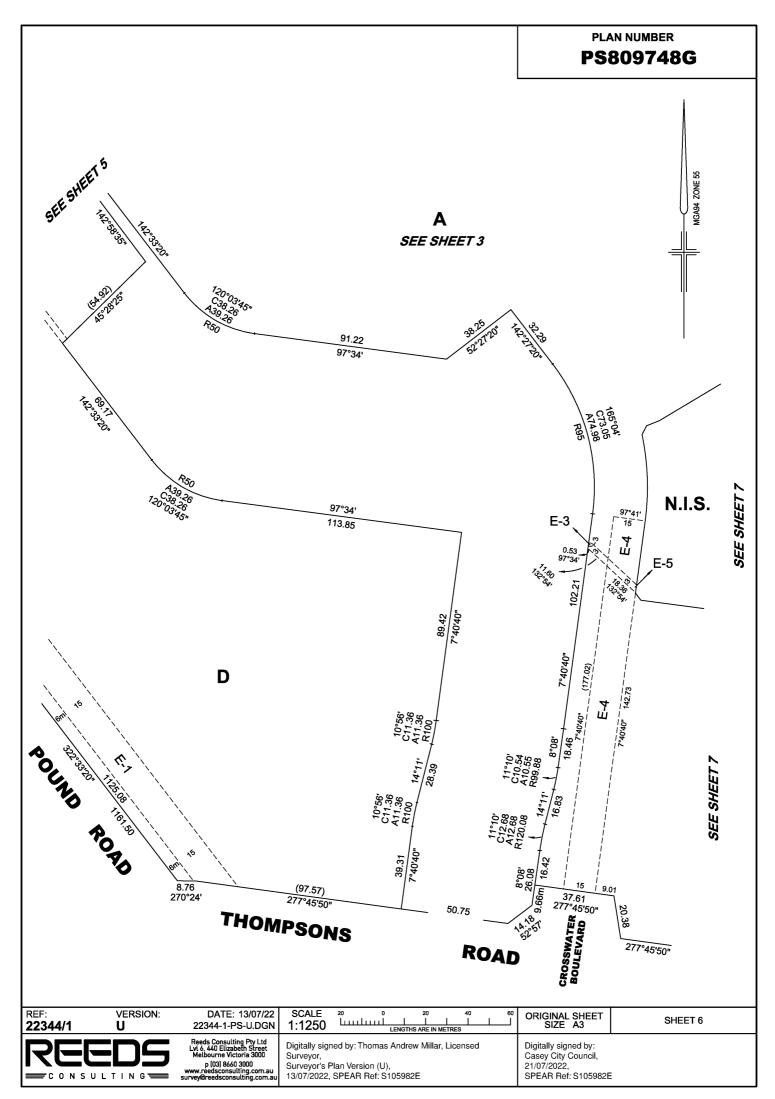
Lvi 6, 40 Elizabeth Street
Melbourne Victoria 3000
www.reedsconsulting.com.au
survey@reedsconsulting.com.au
survey@reedsconsulting.com.au

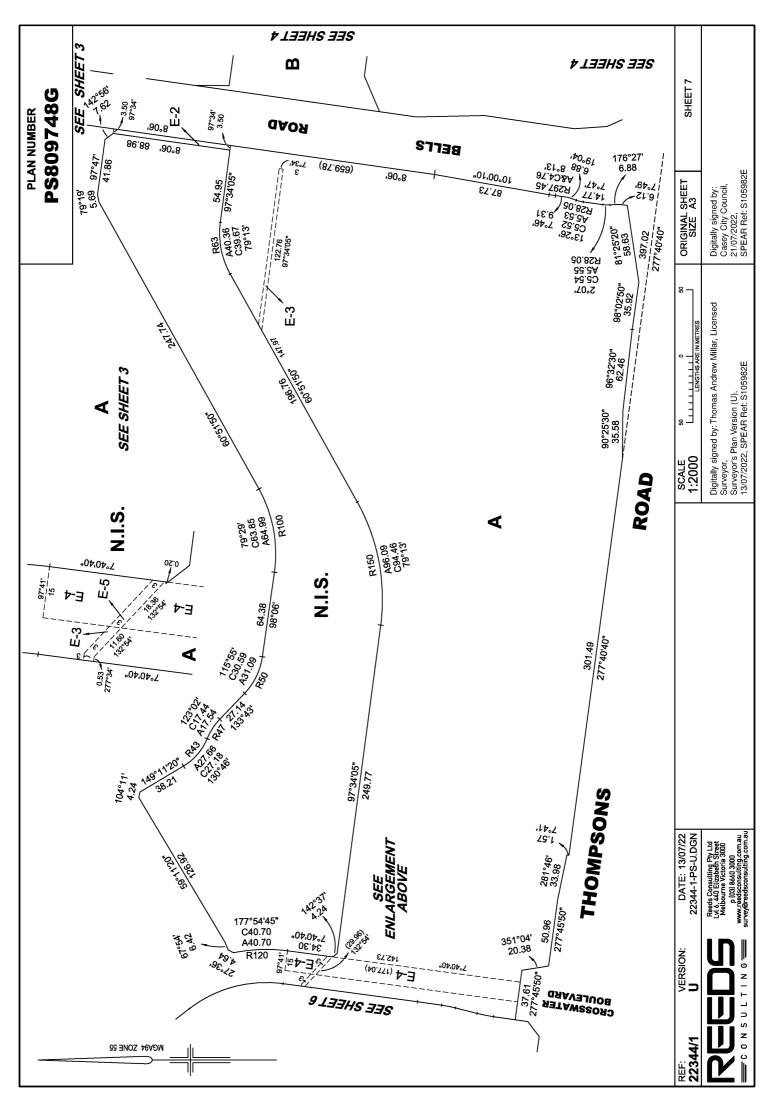
Digitally signed by: Casey City Council, 21/07/2022, SPEAR Ref: S105982E

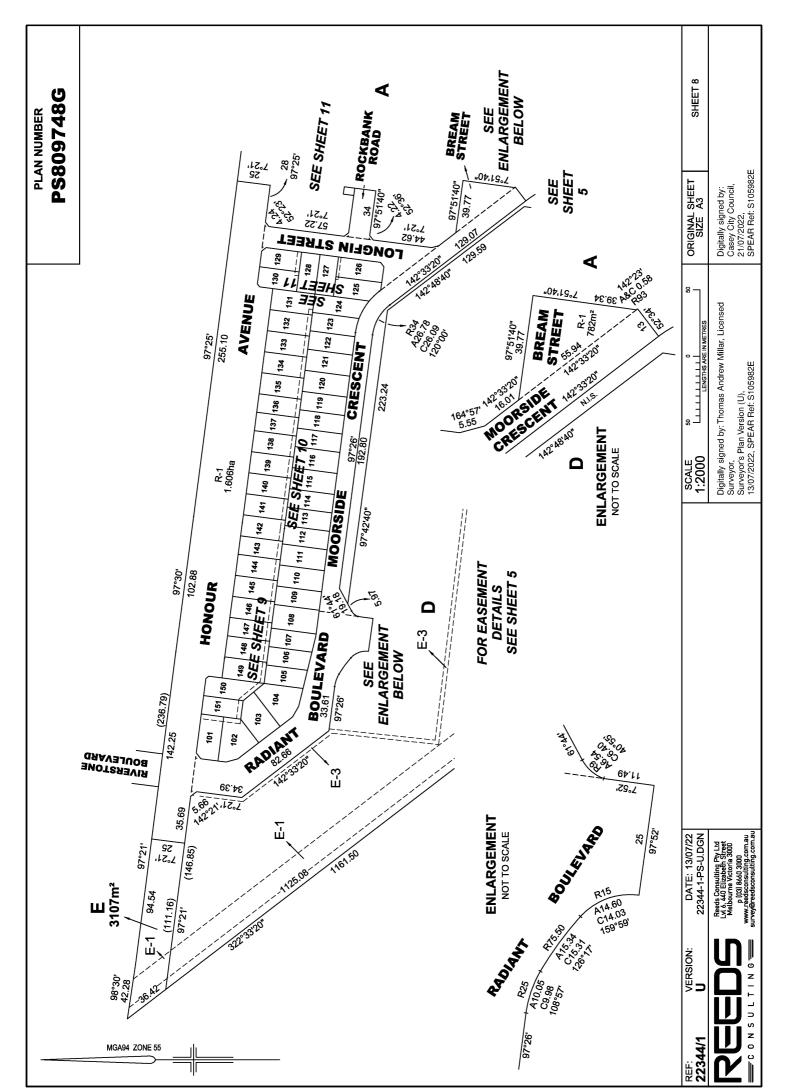


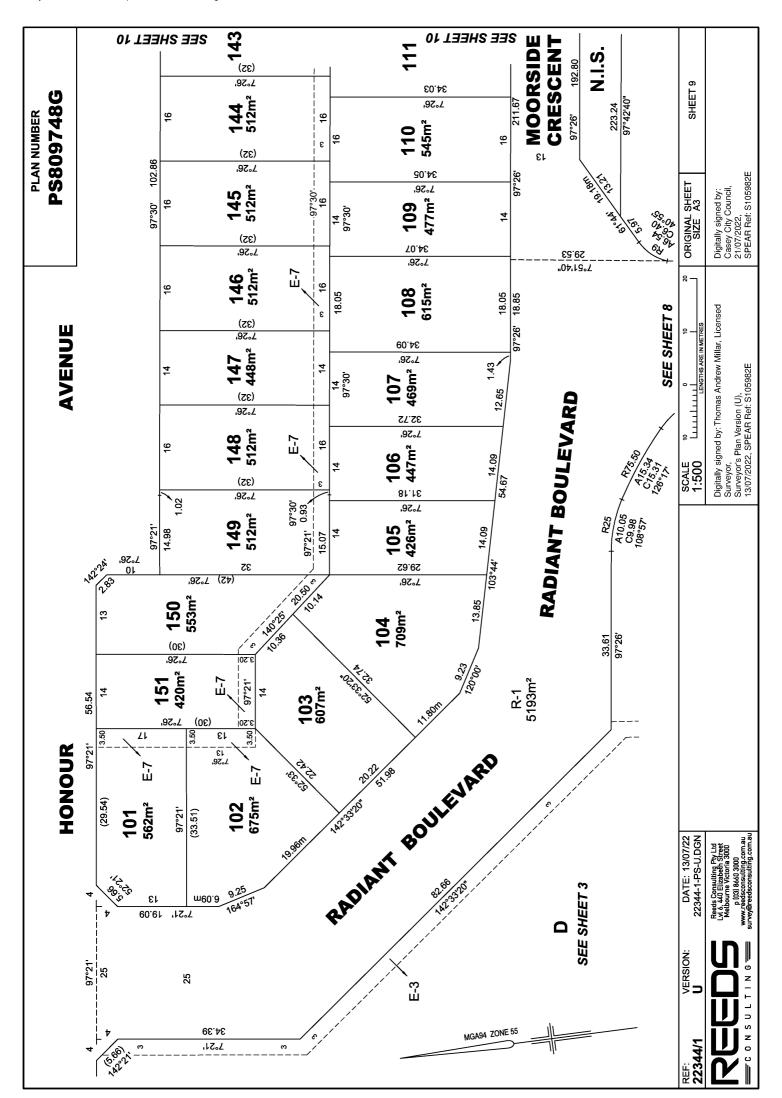




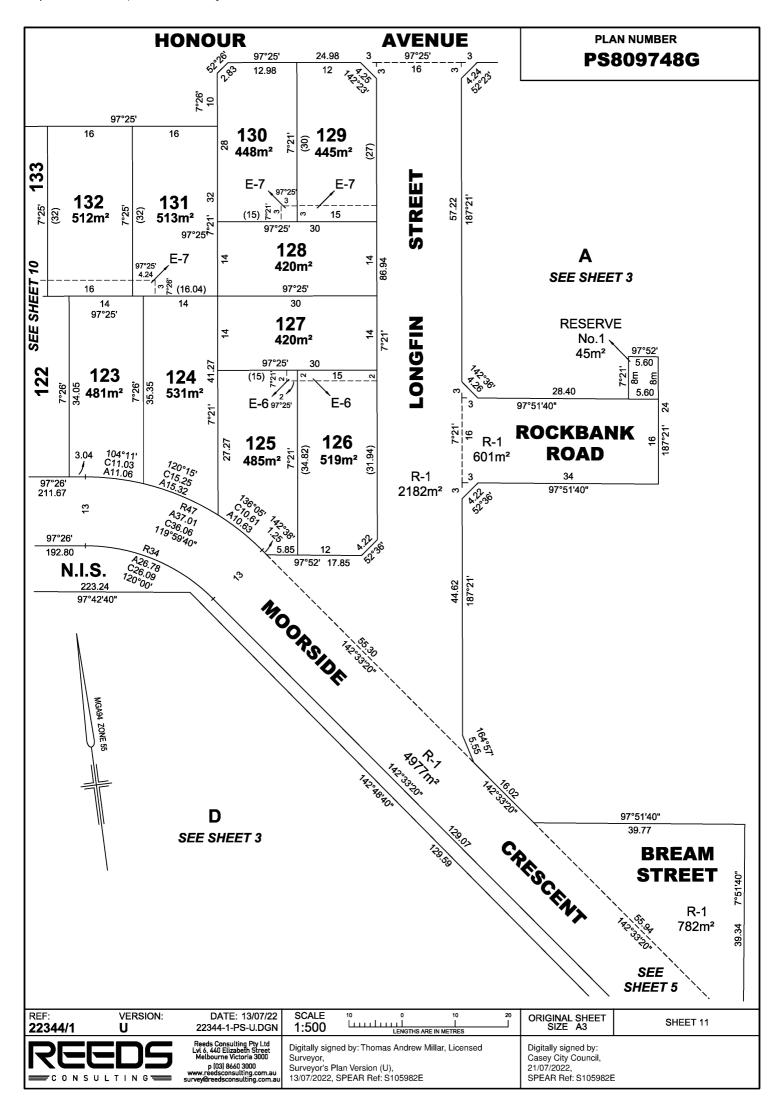








			MGA94 ZONE 55	#								
			132	₩LL.	L33H\$ 3	123 SEI	ŀ					
IJ			4			30.45		દા	f			SHEET 10
8			(38)			رم ۲°26						ᄬ
S809748			7°25'		4	122 477m²	4					
Ö		16	133 512m²		19	40.4E						
PS809748G						,9Z _° Z						ET ::
			7°25' (32)		16	121 545m²	91					A3 A3 gned b
			→ 2			7, 3,						ORIGINAL SHEET SIZE A3 SIZE A3 Digitally signed by: Casey City Council,
		16	134 512m²		19	34.04						ORI Digit
			(3E)			٦.۵6		+				2 7
			7°25'		16	120 545m²	16	Ü				
		6	135 512m²	-	ا ا			SC				TRES License
		91	135 512m	E-7	19	34.03		CRESCENT				EINMET
			(35)		 4	8	4	S				SCALE 10 0 10 1:500 LILILILILI I LENGTHS ARE IN METRES Digitally signed by: Thomas Andrew Millar, Licensed Surveyor,
			7.25'			119 476m	4 7	;				1 1 1 LENG
Ш	178.17	4	136 448m²		4	7°26' 34.03	211 67	<u>:</u>				Thom
2	17		(32)		£ 4							ed by:
Ē			7°25'		-	118 476m²	4		97°26'			00 00 1y sign 7or,
AVENUE		4	137 448m²		4	34.02			£ 6			SCALE 1:500 Digitally signer
	97°25'		(SE) • 4			,9Z.L ~	92°76	i 5				
	6		7°25'		 4	117 476m²	4					
		6	138 512m²		,,	34.02		1 2	75	.040	~	
		16	512		19	.9Z.L		R-1 4977m²	223.24	97°42'40"	EET 3	
		-	(32)		16 97°25'	116 544m²	16	4			SHE	
			,9Z. <i>L</i>) 16	7 45	`		N.I.S.		SEE SHI	
		16	139 512m²	E-7	9	34.02					S	
			7°25'		16	115 544m²	16					
			3.0									
		16	140 512m²		16	7°26' 7°26'		E				
			(35)		4	114 476m²	4					
			7°25'			114 34.476m²		K				
		16	141 512m²		91	7.26		MOORSIDE				
Ä		,			4	476m ² 32° ⁷	4	Ž				U Seita
5			7°25' (3E)		ε 1 4		41					13/07 S-U.C.
HONOUR		6.17			6.19m	7°26'						DATE: 13/07/22 22344-1-PS-U.DGN Reeds Consulting Py Ltd M.6. 4d Elizabeh Street Melbourne Victoria 300 p. (1218 Act.) 3000
Ĭ			142 512m²	97°30'	2.23 7°28	A)	_					DATE: 13/07/22 22344-1-PS-U.DGN Reeds Consulting Py. Ltd W. G. 440 Elizabeh Street Nelbourne Nicoria 3000 o Intil Revol 3000
		9.84	(38)	,16	9.6	112 476m	4					
	97°30'		192°7			192°7 10.46						
	97	4	448m² 163°7	E-7	4							VERSION:
		(- 4		16	111 544m²	16					
			7°26'			34.03 ✓ rÿ						
						2 5 '92.7						22344/1
			144	6 17	BHS BB	<u> </u>		13				[변형] [17



Delivered by LANDATA®, timestamp 28/07/2023 16:07 Page 1 of 11

State of Victoria. This publication is copyright. No part may be reproduced by any process except in accordance with the provisions of the Copyright Act 1968 (Cth) and for the purposes of Section 32 of the Sale of Land Act 1962 or pursuant to a written agreement. The information is only valid at the time and in the form obtained from the LANDATA® System. None of the State of Victoria, LANDATA®, Secure Electronic Registries Victoria Pty Ltd (ABN 86 627 986 396) as trustee for the Secure

Electronic Registries Victoria Trust (ABN 83 206 746 897) accept responsibility for any subsequent release, publication or reproduction of the information.

SUBDIVISION ACT 1988 PLAN NUMBER PLAN OF SUBDIVISION **EDITION 1** PS900708L **LOCATION OF LAND** Council Name: Casey City Council PARISH: **CRANBOURNE** Council Reference Number: SubA00453/21 Planning Permit Reference: PlnA00048/16 SPEAR Reference Number: S184587V TOWNSHIP: SECTION: Certification CROWN ALLOTMENT: This plan is certified under section 11 (7) of the Subdivision Act 1988

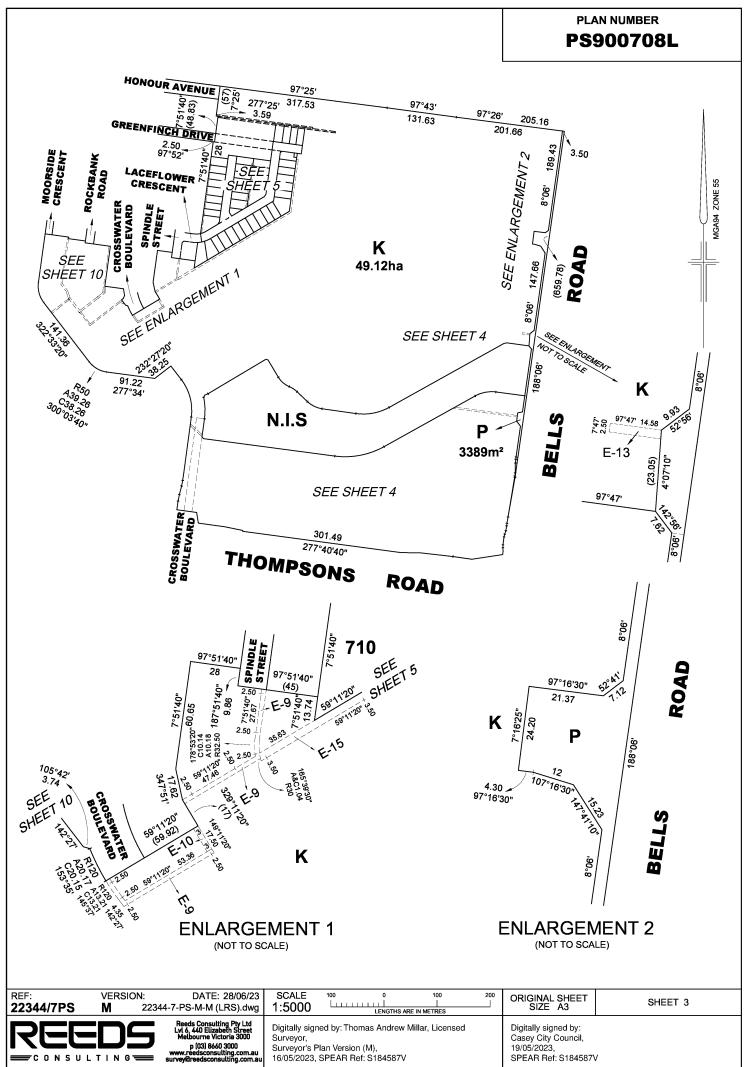
Date of original certification under section 6 of the Subdivision Act 1988: 26/07/2022 **CROWN PORTION:** 59 (PART) Public Open Space TITLE REFERENCES: VOL.12448 FOL.793 A requirement for public open space under section 18 or 18A of the Subdivision Act 1988 has been made and the requirement has been satisfied for: lots excluding Lot K Digitally signed by: Michele Scarlett for Casey City Council on 19/05/2023 LAST PLAN REFERENCE: LOT G ON PS812433Q Statement of Compliance issued: 22/06/2023 **POSTAL ADDRESS:** 1275 POUND ROAD. **CLYDE NORTH VIC 3978** (at time of subdivision) MGA CO-ORDINATES: Ε 355 930 ZONE: 55 (of approximate centre of land in plan) 5 783 110 **GDA 94** Ν **VESTING OF ROADS OR RESERVES HONOUR VILLAGE - RELEASE 7** IDENTIFIER COUNCIL / BODY / PERSON NUMBER OF LOTS IN THIS PLAN: 43 + 2 BALANCE LOT ROADS, R-1 CITY OF CASEY TOTAL AREA OF LAND IN THIS PLAN: 52.27ha INCLUDING 49.46ha BALANCE LOT RESERVE No.1 AUSNET ELECTRICITY SERVICES PTY. LTD **RESERVE No.2** CITY OF CASEY **DEPTH LIMITATION: DOES NOT APPLY NOTATIONS** LOTS 1-700 (BOTH INCLUSIVE) HAVE BEEN OMITTED FROM THIS PLAN. OTHER PURPOSE OF THIS PLAN: LAND DENOTED AS N.I.S. IS NOT IN SUBDIVISION **CREATION OF RESTRICTIONS** ANY EASEMENTS SHOWN ON PREVIOUS PLANS AS IT AFFECTS ROADS R-1 ON THIS PLAN ARE REMOVED VIDE SCHEDULE 5, CLAUSE 14 OF THE ROAD FOR RESTRICTION DETAILS SEE SHEET 11. WARNING: The restrictive covenant(s)/restriction(s) in this plan may have been varied or removed. For current information, please refer to the relevant folio(s) of the Register, noting section 88(3) of the Transfer of Land Act 1958 **EASEMENT INFORMATION** STAGING: THIS IS NOT A STAGED A - APPURTENANT EASEMENT E - ENCUMBERING EASEMENT R - ENCUMBERING EASEMENT (ROAD) LEGEND: SUBDIVISION PLANNING PERMIT No. PLNA00048/16 EASEMENT WIDTH LAND BENEFITED (IN FAVOUR OF **PURPOSE** ORIGIN REFERENCE (METRES) **SURVEY:** THIS PLAN IS BASED ON SURVEY THIS SURVEY HAS BEEN CONNECTED TO PERMANENT SEE SHEET 2 FOR EASEMENT DETAILS MARKS No(s). -----IN PROCLAIMED SURVEY AREA No. 45 VERSION: DATE: 28/06/23 ORIGINAL SHEET SIZE A3 SHEET 1 OF 11 SHEETS 22344/7PS 22344-7-PS-M-M (LRS).dwg PLAN REGISTERED Reeds Consulting Pty Ltd Lvl 6, 440 Elizabeth Street Melbourne Victoria 3000 Digitally signed by: Thomas Andrew Millar, Licensed TIME: 12:08 PM DATE: 30.06.2023 Surveyor, p (03) 8660 3000 Surveyor's Plan Version (M) R D edsconsulting.com.au reedsconsulting.com.a 16/05/2023, SPEAR Ref: S184587V CONSULTING Assistant Registrar of Titles

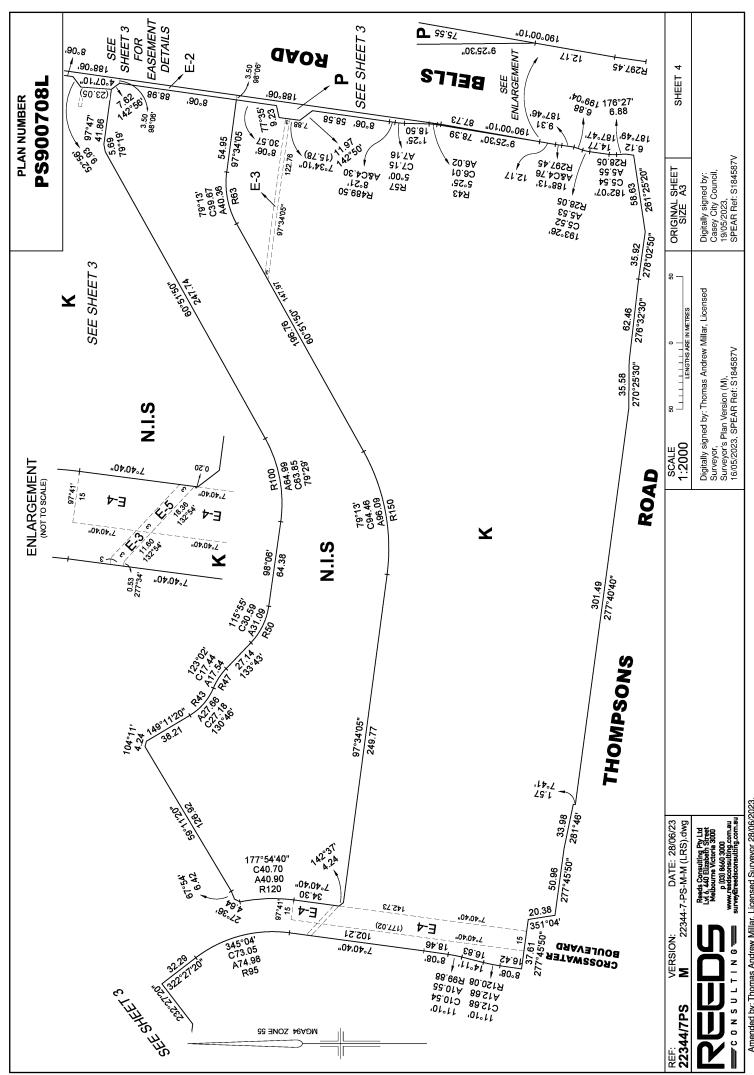
PLAN NUMBER PS900708L

EASEMENT INFORMATION

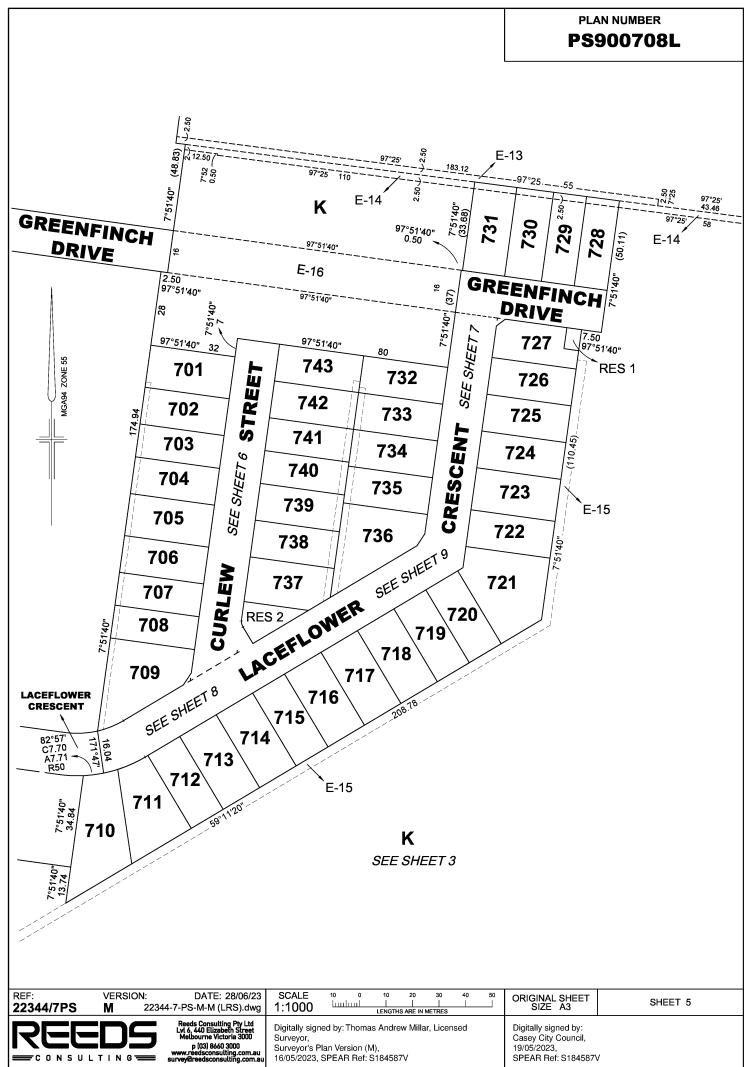
-				1	
ASEMENT EFERENCE	PURPOSE	WIDTH (METRES)	ORIGIN	LAND BENEI	FITED /IN FAVOUR OF
E-2	CARRIAGEWAY	SEE DIAG.	PS807038B	LOT F	ON PS807038B
E-3, E-5	SEWERAGE	SEE DIAG.	PS804776D	SOUTH EAST	WATER CORPORATION
E-4, E-5	CARRIAGEWAY	SEE DIAG.	PS807036F	LOTE	ON PS807036F
E-10	DRAINAGE	SEE DIAG.	PS809749E	СІТ	Y OF CASEY
-9, E-10	SEWERAGE	SEE DIAG.	PS809749E	SOUTH EAST	WATER CORPORATION
E-11	DRAINAGE	SEE DIAG.	PS812433Q	СІТ	Y OF CASEY
E-12	SEWERAGE	SEE DIAG.	PS809750V	SOUTH EAST	WATER CORPORATION
13, E-15	SEWERAGE	SEE DIAG.	THIS PLAN	SOUTH EAST	WATER CORPORATION
14, E-15	DRAINAGE	SEE DIAG.	THIS PLAN	СІТ	Y OF CASEY
E-16	CARRIAGEWAY	SEE DIAG.	THIS PLAN	AUSNET ELECTR	CICITY SERVICES PTY.LTD
E-16	POWERLINE (SECTION 88 ELECTRICITY INDUSTRY ACT 2000)	SEE DIAG.	THIS PLAN	AUSNET ELECTR	RICITY SERVICES PTY.LTD.
:: 344/7PS	VERSION: DATE: 28/06/23 M 22344-7-PS-M-M (LRS).dwg			ORIGINAL SHEET SIZE A3	SHEET 2
	Reeds Consulting Pty Ltd Lvi 6, 440 Elizabeth Street Melbourne Victoria 3000	Digitally signed	by: Thomas Andrew Millar, Licensed	Digitally signed by:	
<i>-</i> 1	Melbourne Victoria 3000	Surveyor,		Casey City Council,	

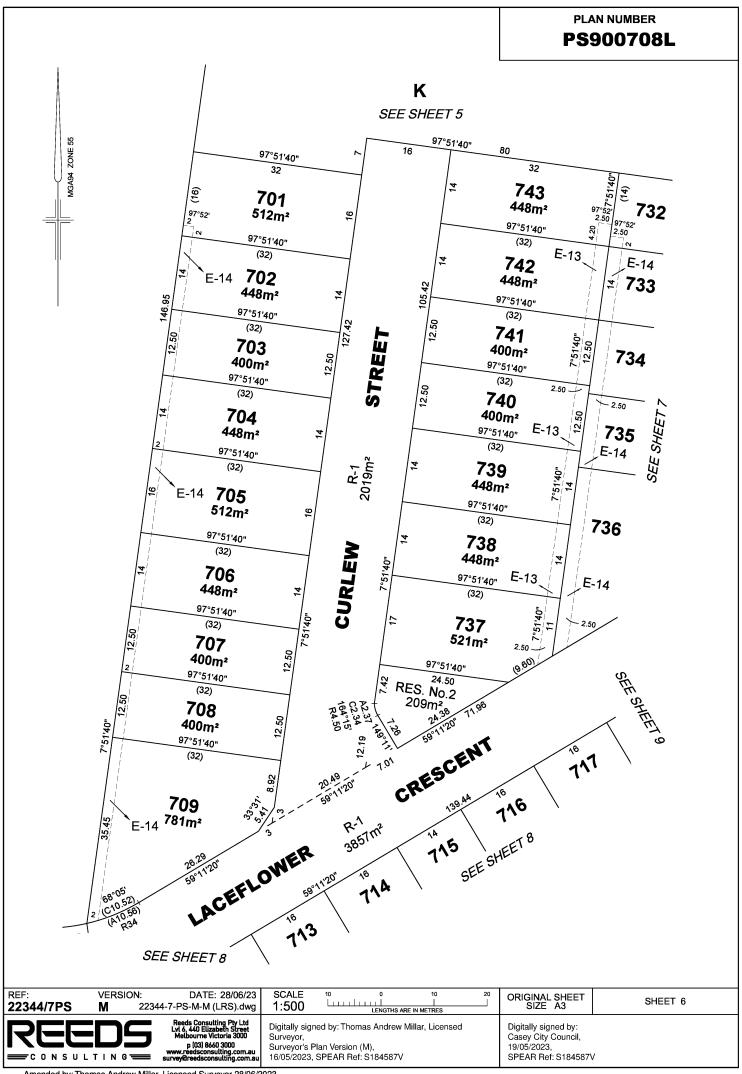


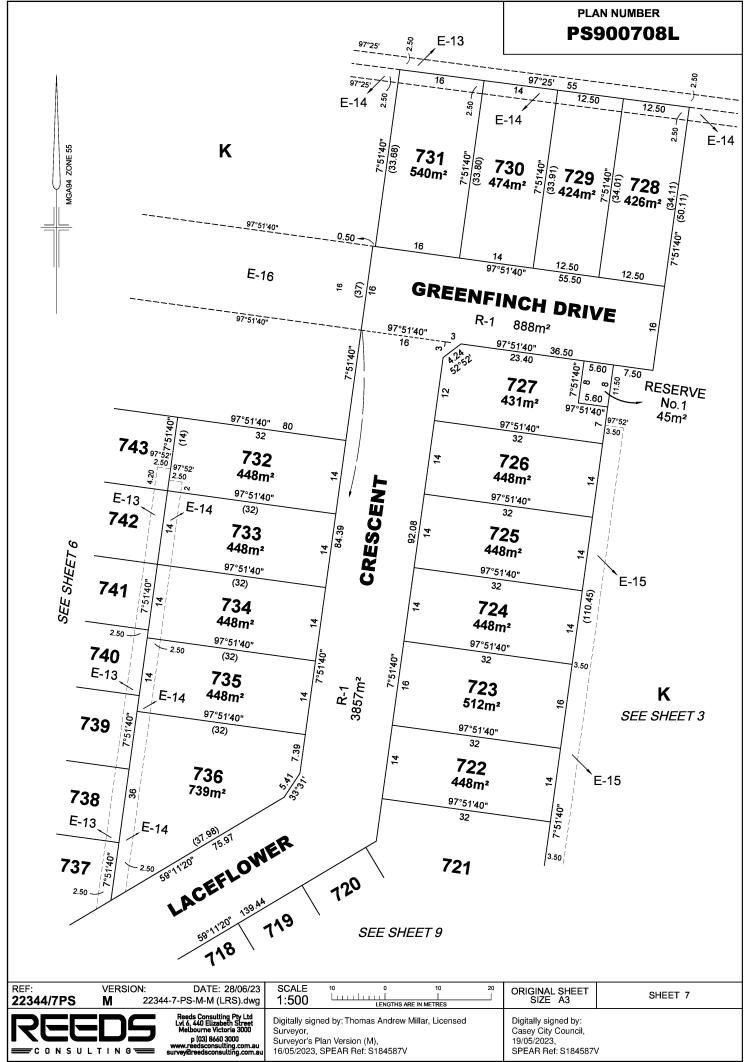




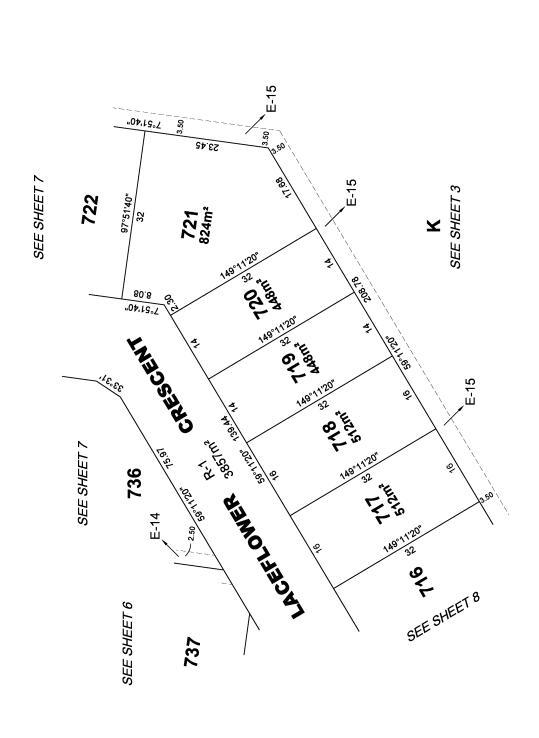
Amended by: Thomas Andrew Millar, Licensed Surveyor 28/06/2023







WGA94 ZONE 55



C 0 N S U L T I N 6 www.reedsconsulting.com.au survey/dreedsconsulting.com.au survey/dreedsconsulting.com.au Amended by:Thomas Andrew Millar, Licensed Surveyor 28/06/2023.

I: DATE: 28/06/23 22344-7-PS-M-M (LRS).dwg

VERSION:

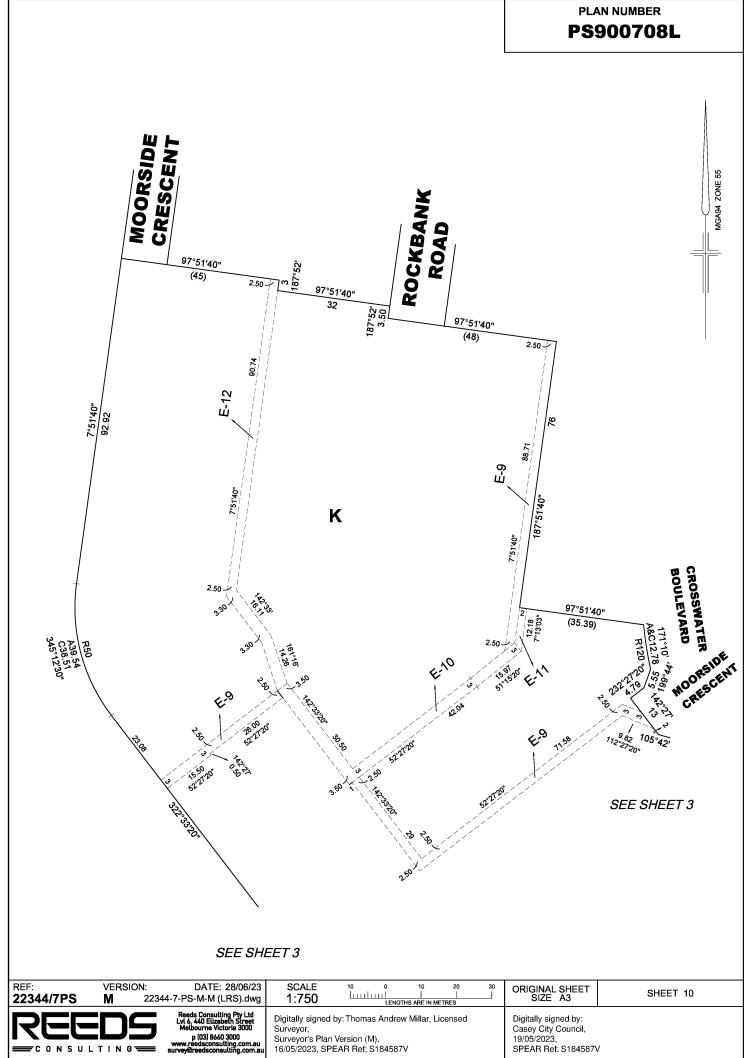
REF: **22344/7PS**

SHEET

ORIGINAL SHEET SIZE A3

SCALE 1:500 Digitally signed by: Casey City Council, 19/05/2023, SPEAR Ref: S184587V

Digitally signed by: Thomas Andrew Millar, Licensed Surveyor, Surveyor's Plan Version (M), 16/05/2023, SPEAR Ref: \$184587V



PLAN NUMBER
PS900708L

CREATION OF RESTRICTION No.1

THE REGISTERED PROPRIETORS OF THE BURDENED LAND COVENANT WITH THE REGISTERED PROPRIETORS OF THE BENEFITED LAND AS SET OUT IN THIS RESTRICTION WITH THE INTENT THAT THE BURDEN OF THE RESTRICTION RUNS WITH AND BINDS THE BURDENED LAND AND THE BENEFIT OF THE RESTRICTION IS ANNEXED TO AND RUNS WITH THE BENEFITED LAND.

BURDENED LAND: LOTS 701 - 743 (BOTH INCLUSIVE)
BENEFITED LAND: LOTS 701 - 743 (BOTH INCLUSIVE)

RESTRICTION: UNLESS WITH THE PRIOR APPROVAL OF THE RESPONSIBLE AUTHORITY, THE BURDENED LAND

CANNOT BE USED EXCEPT IN ACCORDANCE WITH THE PROVISIONS RECORDED IN THE

MCP AA9275

EXPIRY DATE: 30th JUNE 2030.

CREATION OF RESTRICTION No.2

BURDENED LAND: LOTS 711 - 727 (BOTH INCLUSIVE)
BENEFITED LAND: LOTS 701 - 743 (BOTH INCLUSIVE)

RESTRICTION: THE REGISTERED PROPRIETOR OR PROPRIETORS FOR THE TIME BEING OF A BURDENED

LOT TO WHICH THIS RESTRICTION APPLIES, SHALL NOT, UNLESS WITH THE CONSENT OF THE RESPONSIBLE AUTHORITY, APPLY FOR A CERTIFICATE OF OCCUPANCY FOR THEIR DWELLING PRIOR TO HAVING CONNECTED THE SUB-SOIL DRAIN FROM THE RETAINING WALL,

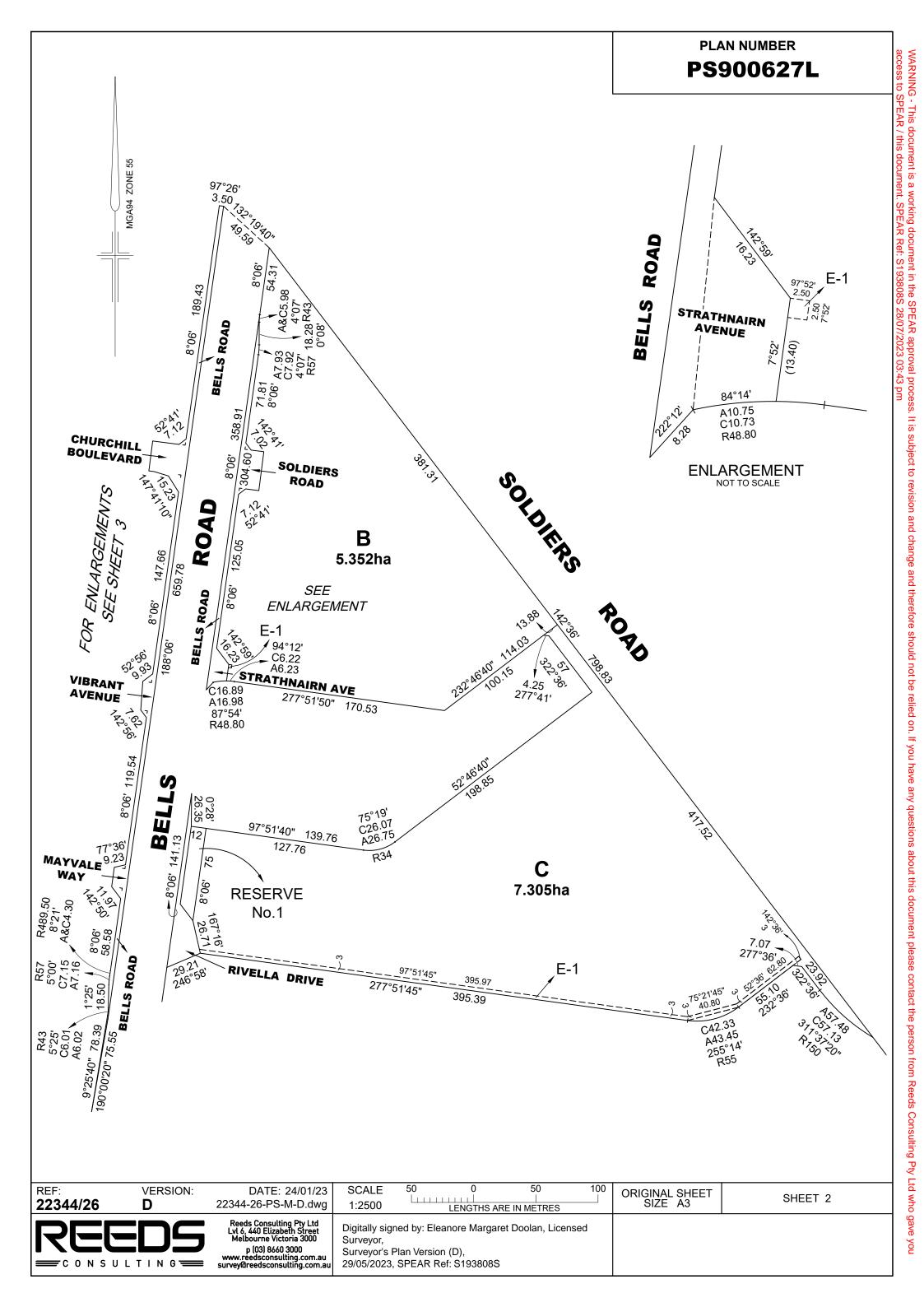
ON THE REAR LOT BOUNDARY, TO THEIR INTERNAL STORMWATER DRAINAGE.

STAGING:

SUBDIVISION ACT 1988					PLAN NUMBER		
PLAN	OF	SUBD	IVISION	EDITION 1	PS900627L		
LOCATION OF LAN	ID			Council Name: Casey City Council			
PARISH:	CRANB	OURNE		SPEAR Reference Number: S193808	SPEAR Reference Number: S193808S		
TOWNSHIP:							
SECTION:							
CROWN ALLOTMENT:							
CROWN PORTION:	59 (PAF	RT)					
TITLE REFERENCES:	VOL.	FOL.					
	VOL.	FOL.					
LAST PLAN REFERENCE:	LOT P ON PS900708L						
LOT B ON PS809748G			i				
POSTAL ADDRESS: (at time of subdivision)		OUND ROAD NORTH 3978					
AMG CO-ORDINATES:	E	356 450	ZONE: 55				
(of approximate centre of land in plan)	N 5	783 040	GDA 94				
VES1	ING OF F	ROADS OR RE	SERVES	HONOUR VILLAGE -	DELEASE 26		
IDENTIFIER		COUNCIL	/ BODY / PERSON	NUMBER OF LOTS IN THIS PLAN			
ROADS, R-1		CIT	Y OF CASEY		PLAN: 13.36ha (INCLUDING BALANCES 12.66ha)		
RESERVE No.1	CITY OF CASEY			DEPTH LIMITATION: DOES NOT	· ,		
					I APPLY		
			NC	DTATIONS			
ANY EASEMENTS SHOWN ROADS R-1 ON THIS PLAN OF THE ROAD MANAGEME	ARE REM	OVED VIDE SO					

LEGEND:	(ROAD)	THIS IS NOT A STAGED SUBDIVISION PLANNING PERMIT				
EASEMENT REFERENCE	PURPOSE	WIDTH (METRES)	ORIGIN	LAND BENEFITED /IN F	AVOUR OF	No. PLNA 00048/16
E-1	SEWERAGE	SEE DIAG.	THIS PLAN	SOUTH EAST WATER CO	ORPORATION	SURVEY: THIS PLAN IS BASED ON SURVEY THIS SURVEY HAS BEEN CONNECTED TO PERMANENT MARKS No(s) IN PROCLAIMED SURVEY AREA No
REF: 22344/26	_	ATE: 24/01/23 6-PS-M-D.dwg			ORIGINAL SHEET SIZE A3	SHEET 1 OF 3 SHEETS
RE		consulting Pty Ltd O Elizabeth Street rne Victoria 3000 (3) 8660 3000 sconsulting.com.au dsconsulting.com.au	Surveyor,			

EASEMENT INFORMATION



SUBDIVISION ACT 1988 PLAN NUMBER PLAN OF SUBDIVISION **EDITION 1 PS900617P LOCATION OF LAND** Council Name: Casey City Council **PARISH: CRANBOURNE** SPEAR Reference Number: S191147E **TOWNSHIP: SECTION: CROWN ALLOTMENT: CROWN PORTION:** 59 (PART) TITLE REFERENCES: VOL.12393 FOL.975 VOL. FOL. LAST PLAN REFERENCE: LOT C ON PS900627L, LOT C ON PS809748G **POSTAL ADDRESS:** 1275 POUND ROAD **CLYDE NORTH VIC 3978** (at time of subdivision) MGA CO-ORDINATES: Ε 356 460 ZONE: 55 (of approximate centre of GDA 2020 5 783 000 land in plan) **VESTING OF ROADS OR RESERVES HONOUR VILLAGE - RELEASE 14 IDENTIFIER** COUNCIL / BODY / PERSON NUMBER OF LOTS IN THIS PLAN: 33 + 1 BALANCE LOT ROADS, R-1 CITY OF CASEY TOTAL AREA OF LAND IN THIS PLAN: 8.704ha (INCL. BALANCE LOT 5.067ha) RESERVE No. 1 AUSNET ELECTRICITY SERVICES PTY LTD **DEPTH LIMITATION: DOES NOT APPLY** RESERVE No. 2 CITY OF CASEY **NOTATIONS**

LOTS 1-1400 (BOTH INCLUSIVE) HAVE BEEN OMITTED FROM THIS PLAN

ANY EASEMENTS SHOWN ON PREVIOUS PLANS AS IT AFFECTS ROADS R-1 ON THIS PLAN ARE REMOVED VIDE SCHEDULE 5, CLAUSE 14 OF THE ROAD MANAGEMENT ACT 2004

OTHER PURPOSE OF THIS PLAN:

CREATION OF RESTRICTION

THE REGISTERED PRIOPRIETORS OF THE BURDENED LAND COVENANT WITH THE REGISTERED PRIOPRIETORS OF THE BENEFITED LAND AS SET OUT IN THIS RESTRICTION WITH THE INTENT THAT THE BURDEN OF THE RESTRICTION RUNS WITH AND BINDS THE BURDENED LAND AND THE BENEFIT OF THE RESTRICTION IS ANNEXED TO AND RUNS WITH THE BENEFITED LAND

BURDENED LAND: LOTS 1401 - 1433 (BOTH INCLUSIVE) BENEFITED LAND: LOTS 1401 - 1433 (BOTH INCLUSIVE)

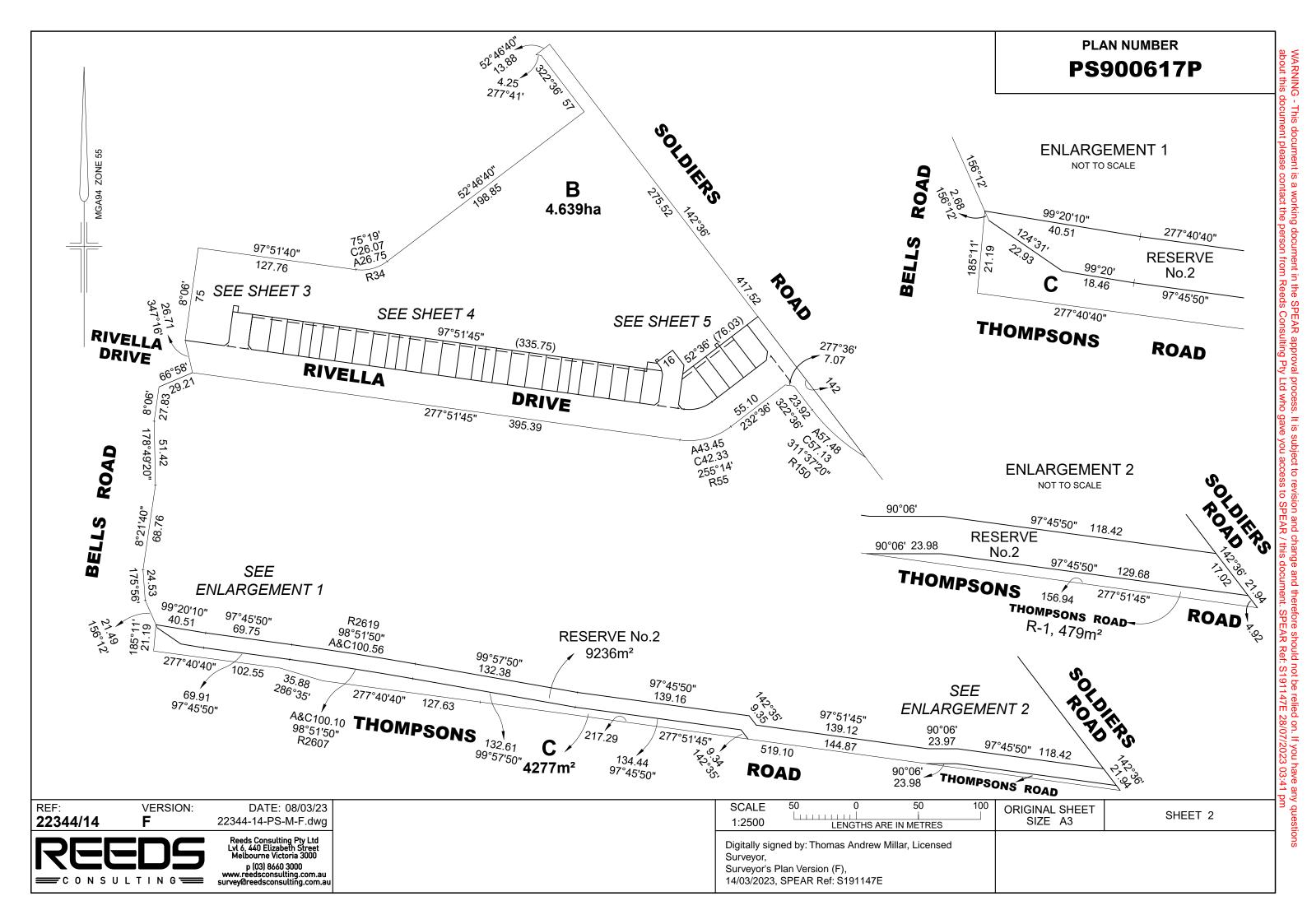
RESTRICTION: UNLESS WITH THE PRIOR APPROVAL OF THE

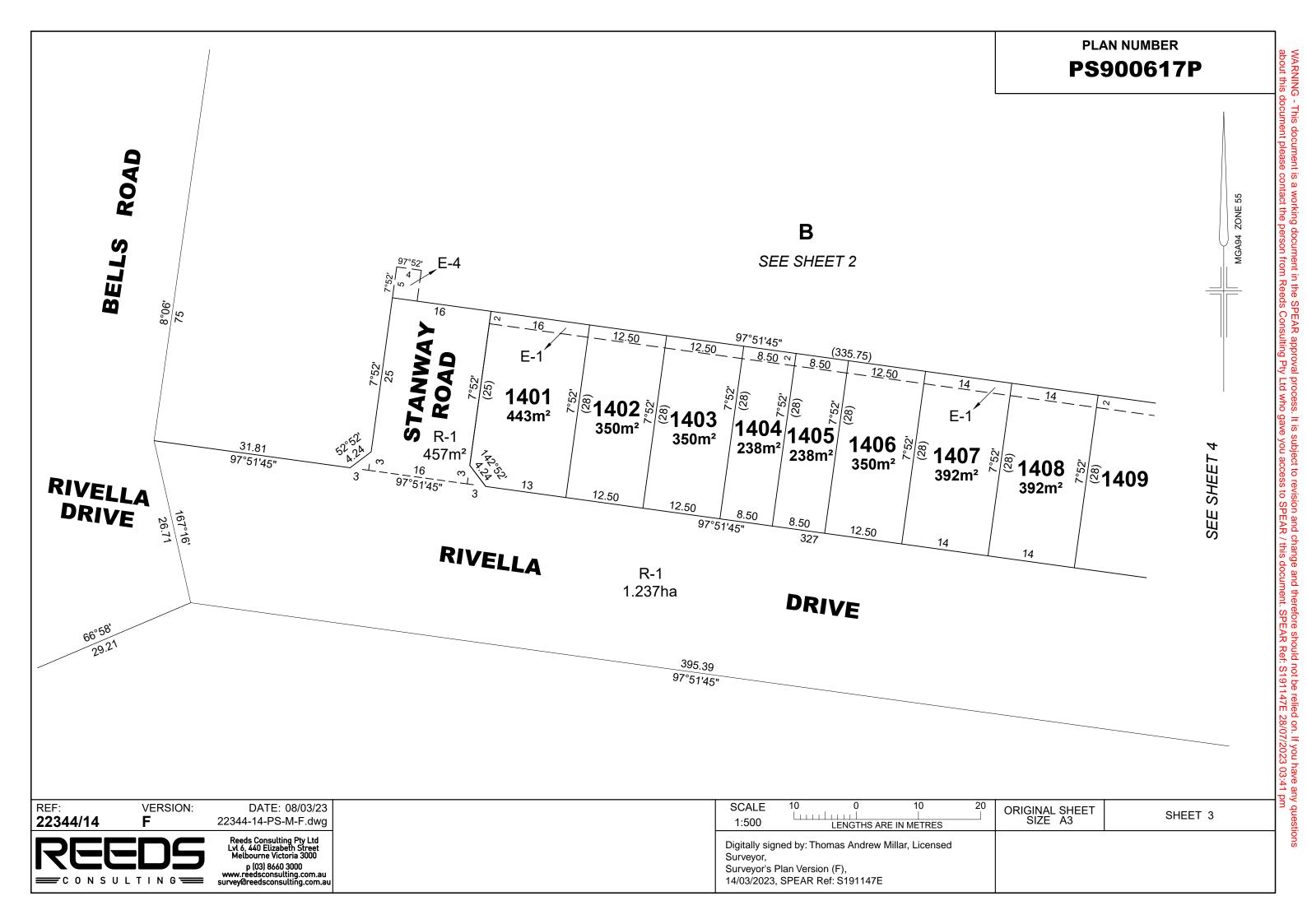
RESPONSIBLE AUTHORITY, THE BURDENED LAND CANNOT BE USED EXCEPT IN ACCORDANCE WITH THE PROVISIONS RECORDED IN THE

MCP

EXPIRY DATE: 30th JUNE 2030

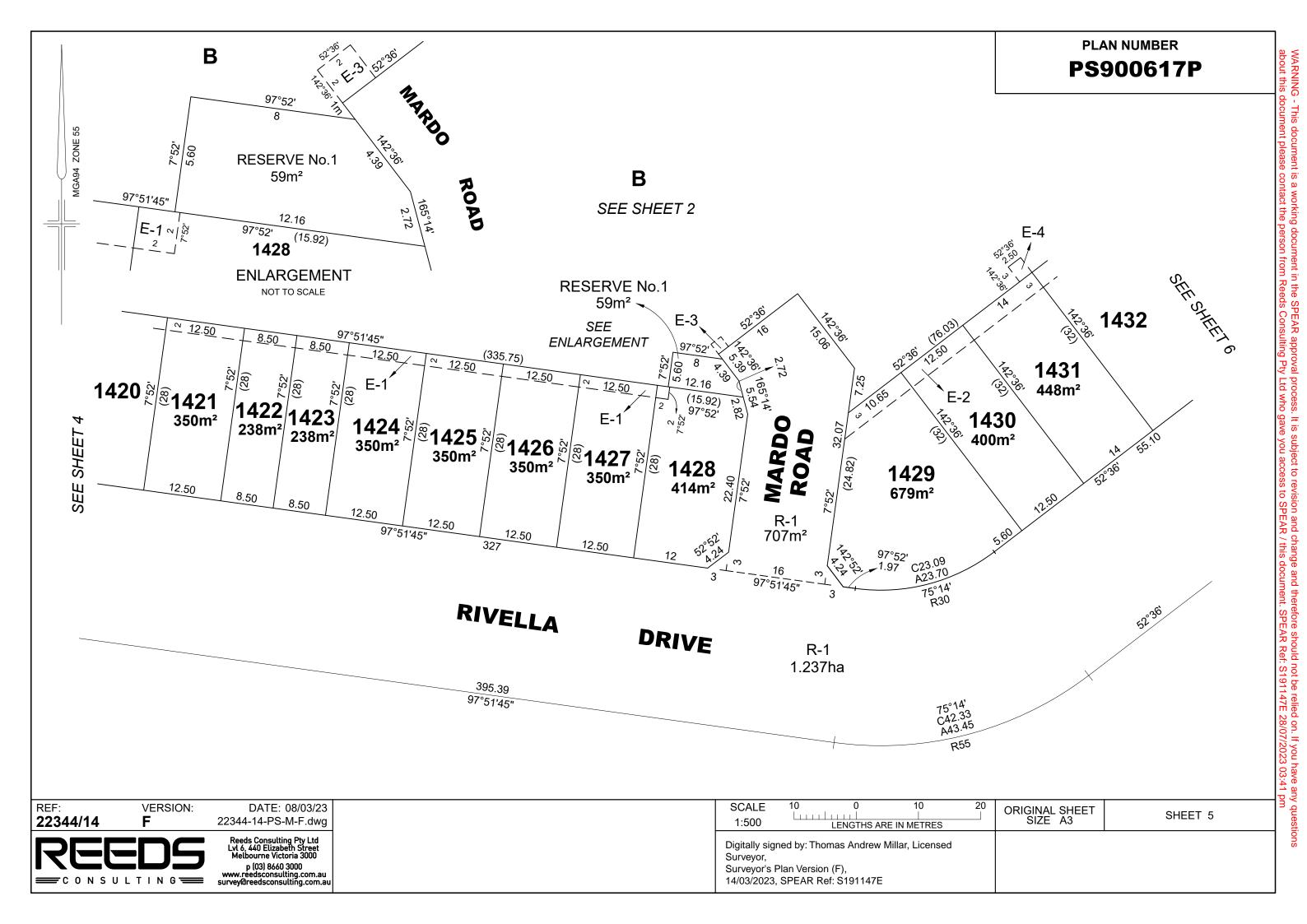
	STAGING:					
LEGEND:	THIS IS NOT A STAGED SUBDIVISION PLANNING PERMIT					
EASEMENT REFERENCE	PURPOSE	WIDTH (METRES)	ORIGIN	LAND BENEFITED /IN F	FAVOUR OF	No. PLNA 00048/16
E-1, E-2	DRAINAGE	SEE DIAG.	THIS PLAN	CITY OF CASEY		SURVEY: THIS PLAN IS BASED
E-2, E-3, E-4	SEWERAGE	SEE DIAG.	THIS PLAN	SOUTH EAST WATER CO	ORPORATION	ON SURVEY
E-4	SUPPLY OF WATER (THROUGH UNDERGROUND PIPES)	SEE DIAG.	THIS PLAN	SOUTH EAST WATER CORPORATION		THIS SURVEY HAS BEEN CONNECTED TO PERMANENT MARKS No(s)
						IN PROCLAIMED SURVEY AREA No.45
REF: 22344/14		ATE: 08/03/23 4-PS-M-F.dwg			ORIGINAL SHEET SIZE A3	SHEET 1 OF 6 SHEETS
RE		onsulting Pty Ltd Elizabeth Street The Victoria 3000 8660 3000 Sconsulting.com.au Isconsulting.com.au	Digitally signed by: Thomas Surveyor, Surveyor's Plan Version (F) 14/03/2023, SPEAR Ref: S	,		

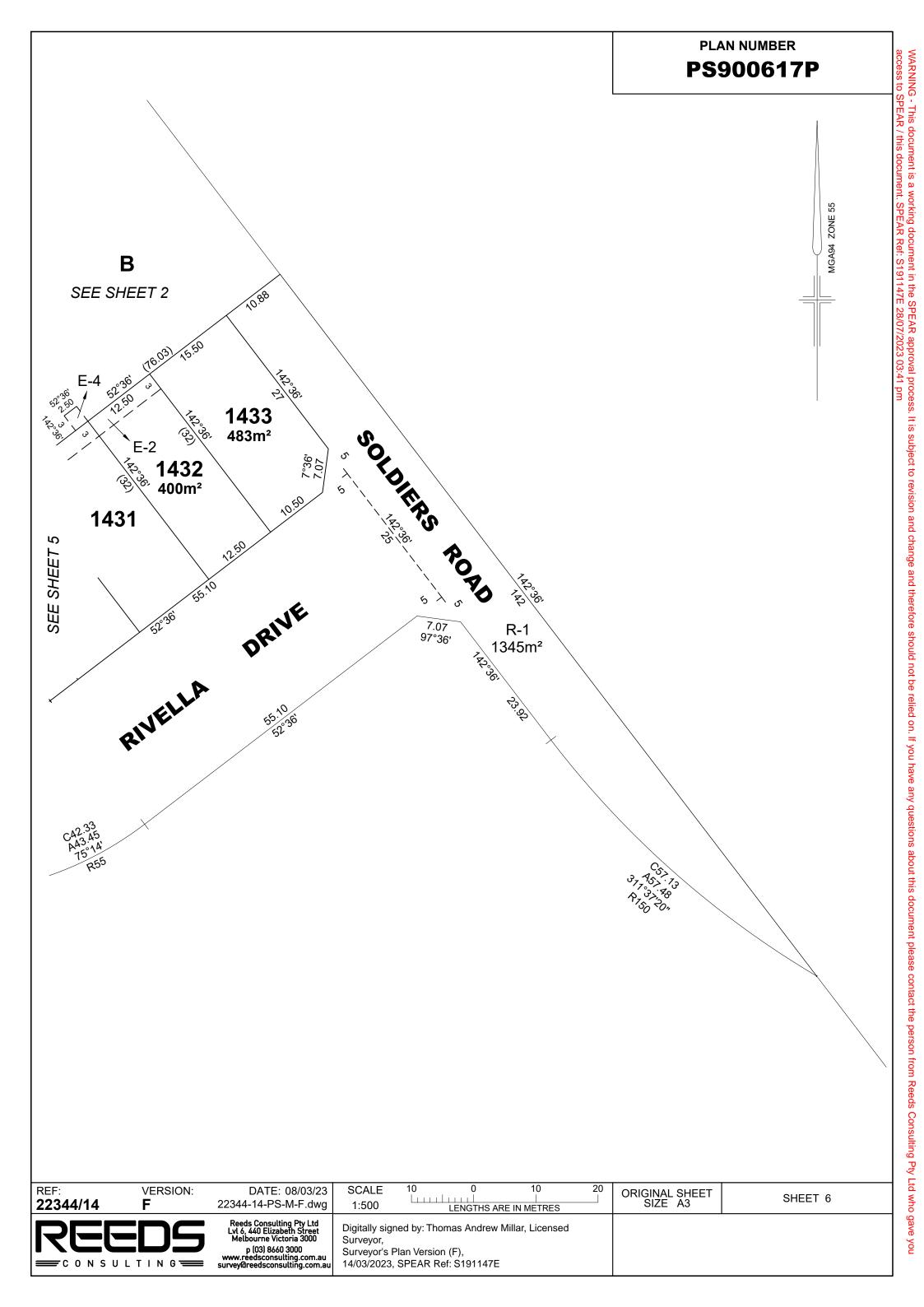




REF:	VERSION:	DATE: 08/03/23
22344/14	F	22344-14-PS-M-F.dwg
RE	ULTING	Reeds Consulting Pty Ltd Lvl 6, 440 Elizabeth Street Melbourne Victoria 3000 p (03) 8660 3000 www.reedsconsulting.com.au survey@reedsconsulting.com.au

SCALE 1:500	10 0 LILINGTHS AF	10 RE IN METRES	20	ORIGINAL SHEET SIZE A3	SHEET 4	Ĭ
Surveyor, Surveyor's F	ned by: Thomas Andrew Plan Version (F), , SPEAR Ref: S191147E					





Section 91A Transfer of Land Act 1958

Privacy Collection Statement

The information from this form is collected under statutory authority and is used for the purpose of maintaining publicly searchable registers and indexes.

Lodged by:

Name: Russell Kennedy Solicitors

Phone: 03 9609 1555

Address: Level 12, 469 La Trobe Street, Melbourne 3000

Ref: KAE 307372-00331 (S14)

Customer Code: 1513M

This memorandum (containing 8 pages) contains provisions which are intended for inclusion in instruments and plans to be subsequently lodged for registration.

The following restrictions are to be created upon registration of the Plan of Subdivision:

1 Definitions

For the purposes of the restrictions:

- (1) "Building Envelope" means the building envelope shown in the Building Envelope Plan. The building envelope applies to the ground floor level only and is limited in height to 3.60 metres. Additional setbacks will apply to upper floors in accordance with Building Regulations 2018 (Vic).
- (2) "Building Envelope Plan" means the building envelope plan shown in this MCP.
- (3) "**D.A.P.**" is the Design Assessment Panel (being Australand Residential No. 156 Pty Ltd ACN 107 356 543) ("**Frasers**") or the person, entity or group who are from time to time nominated by Frasers as the Design Assessment Panel.
- (4) **"Front Setback Zone"** means the land located between the Building Envelope and the Primary Frontage of the Lot.
- (5) "Lot" means a lot on the Plan of Subdivision.
- (6) "MCP" means this memorandum of common provisions and includes all diagrams, plans and annexures attached to this memorandum of common provisions.
- (7) "Minimum Front Boundary Setback" means, in respect of each Lot, the distance between the Primary Frontage and the front of the Building Envelope Plan.
- (8) "Plan of Subdivision" means the plan of subdivision that includes the restriction that incorporates this MCP.
- (9) "Primary Frontage" means:
 - (a) in the case of any lot where only one boundary of that lot abuts a road, the boundary which abuts the road;
 - (b) in the case of lot 631, the boundaries fronting Crosswater Boulevard and Moorside Crescent; and

35271702A



- 1. The provisions are to be numbered consecutively from number 1.
- 2. Further pages may be added but each page should be consecutively numbered.
- 3. To be used for the inclusion of provisions in instruments and plans.

Section 91A Transfer of Land Act 1958

This is page 2 of the Memorandum of Common Provisions

Privacy Collection Statement
The information from this form is
collected under statutory authority
and is used for the purpose of
maintaining publicly searchable
registers and indexes.

- (c) in the case of any other lot where two boundaries of that lot each abut a road, the shorter boundary which abuts the road; and where there is a splayed corner on a lot, that part of the boundary which is created by the splay shall be disregarded.
- (10) "Rear Setback Zone" means the land located between the Building Envelope and the relevant rear boundary of the Lot.
- (11) "Side Setback Zone" means the land located between the Building Envelope and the relevant side boundary of the Lot.
- (12) "Small Lot Code" is the Small Lot Housing Code published by the Metropolitan Planning Authority August 2014.
- (13) All distances are to be measured at right angles to the respective boundary.

2 Creation of Restriction A

Description of Restriction:

The registered proprietor or proprietors for the time being of a burdened Lot to which this restriction applies shall not, unless with the consent of the Responsible Authority:

- (1) Construct any building outside the land shown hatched on the Building Envelope Plan other than:
 - (a) a porch, portico or verandah no more than 3.6 metres in height and encroaching no more than 1.0 metre into the Front Setback Zone;
 - (b) deck, steps or landing no more than 500mm in height encroaching no more than 1.0 metre into the Front Setback Zone;
 - (c) a pergola, eaves, facia and/or gutters encroaching no more than 1.0 metre into the Front Setback Zone;
 - (d) a balcony not more than 4.5 metres high encroaching no more than 1.0 metre into the Front Setback Zone;
 - (e) encroachments into the nominated Side and Rear Setback Zone as provided for under Regulation 79(4) of the *Building Regulations 2018* (Vic) except to where a wall is on a boundary.

Further setback restrictions may apply where a Lot is affected by an easement or easements.

(2) Construct any garage with openings that occupy more than 40% of the width of the primary frontage, unless the building is two or more storeys and on a Lot with an area between 250 to 300 square metres whereby the garage opening must not exceed 30% of the area of the front façade of the dwelling with the area of the front façade measured from a two dimensional elevation plan of the façade excluding the area of the roof of the dwelling.

35271702A

91ATLA

Page 2 of 8

Section 91A Transfer of Land Act 1958

This is page 3 of the Memorandum of Common Provisions

Privacy Collection Statement
The information from this form is
collected under statutory authority
and is used for the purpose of
maintaining publicly searchable
registers and indexes.

- (3) Construct or allow to be constructed any more than one dwelling per Lot.
- (4) With the exception of Lots less than 300m², construct any garage closer than 5.5 metres from the Primary Frontage unless:
 - (a) a Building Envelope allows a Primary Frontage setback of 3 metres, whereby the garage must not be setback less than 5 metres from the Primary Frontage; or
 - (b) a Building Envelope provides for an alternative garage setback whereby the garage must not be setback between 3 and 5 metres from the Primary Frontage, in accordance with the alternative garage setback.

This restriction shall expire on 30 June 2030.

The *Building Regulations 2018* (Vic) as amended from time to time apply to all matters which are not addressed in this restriction.

3 Creation of Restriction B

Description of Restriction:

The registered proprietor or proprietors for the time being of any Lot to which the following restriction applies shall not, unless with the consent of the D.A.P:

- (1) Construct or cause or permit to be constructed or remain erected on any burdened Lot any building forward of the Minimum Front Boundary Setback except as provided by Restriction A(1).
- (2) Construct or cause or permit to be constructed on any Lot:
 - (a) any building other than one dwelling house with the usual outbuildings such dwelling house having a minimum floor area (excluding any verandah, carport or garage) of:
 - (i) 170 square metres excluding garage for allotments with an area 600 square metres or greater;
 - (ii) 150 square metres excluding garage for allotments with an area between 500 and 599 square metres;
 - (iii) 120 square metres excluding garage for allotments with an area of between 400 and 499 square metres; or
 - (iv) 100 square metres excluding garage for allotments with an area of 399 square metres or less:
 - (2)(a) does not apply to any lot created upon further subdivision of Lots;

35271702A

Section 91A Transfer of Land Act 1958

This is page 4 of the Memorandum of Common Provisions

Privacy Collection Statement
The information from this form is
collected under statutory authority
and is used for the purpose of
maintaining publicly searchable
registers and indexes.

- (b) any dwelling (including garage and carport) of which less than fifty percent (50%) of the external walls (excluding windows) is constructed of brick, brick veneer, stone, masonry or masonry veneer;
- (c) any outbuildings other than a garage or carport having external walls constructed of materials other than brick, stone, rendered concrete, concrete sheet, timber or coloured non-reflective metal;
- (d) any dwelling with a roof of other than masonry or terracotta tiles or coloured non-reflective metal roofing material;
- (e) any dwelling which has any external plumbing apparatus, pipes and conduits (stormwater drainage excepted) which are visible from an adjoining street or reserve on the plan;
- (f) any dwelling on an allotment with an area of less than 300 square metres other than one that complies with the Small Lot Code for type A or B dwellings as noted on the Building Envelope Plan;
- (g) any dwelling abutting a Reserve with less than one habitable room window orientated towards the Reserve at each level;
- (h) any dwelling or commercial building unless the dwelling or building incorporates plumbing for recycled water supply for toilet flushing and garden watering.
- (3) Erect or cause to be erected:
 - (a) on either side boundary or the rear boundary of any burdened Lot any fence of a height more than 2 metres;
 - (b) any fence on either side boundary or the rear boundary of any burdened Lot except:
 - (i) a fence of timber palings with a timber cap; or
 - (ii) where a fence is being erected by or on behalf of Frasers, a fence of a combination of timber and steel with possible stone elements;
 - (c) any fence on the burdened Lot between the front boundary and the front of the building envelope that is the closer to the front boundary of the adjoining allotments;
 - (d) any fence along the front boundary;
 - (e) for corner lots where the lot depth (excluding the corner lot splay) is:
 - (i) greater than 21 metres, a fence located on the secondary frontage unless such fence:
 - (A) terminates a minimum of 6 metres behind the front façade; or

35271702A

91ATLA

Page 4 of 8

Section 91A Transfer of Land Act 1958

This is page 5 of the Memorandum of Common Provisions

Privacy Collection Statement
The information from this form is
collected under statutory authority
and is used for the purpose of
maintaining publicly searchable
registers and indexes.

- (B) from a minimum of 6 metres behind the front façade, transitions down over a distance of 2 metres to a height of 1.2 metres or less, from which point such fence can then continue at that height to the front facade.
- (ii) 21 metres or less, a fence located on the secondary frontage unless such fence:
 - (A) does not exceed 60% of the depth of the lot (excluding the corner splay) taken from the rear boundary towards the Primary Frontage; or.
 - (B) from a distance of no more than 60% of the depth of the lot (excluding the corner splay) taken from the rear boundary towards the Primary Frontage, transitions down over a distance of 2 metres to a height of 1.2 metres or less, from which point such fence can then continue at that height to the front façade;
- (f) for corner lots, a fence located on the secondary frontage unless such fence returns to the dwelling at 90 degrees at the point of:
 - (i) for a fence where there is no transition down to a height of 1.2 metres or less, termination of the side fence; or
 - (ii) for a fence where there is a transition down to a height of 1.2 metres or less, the side fence immediately before it starts transitioning down.
- (4) At any time keep, place or maintain any outside clothes drying or airing facility on any burdened Lots so as to be visible from any street adjacent to or abutting that Lot.
- (5) Erect, display or exhibit or allow to be erected, displayed or exhibited or to remain erected, displayed or exhibited any advertising signage advertising the Lot for sale without written consent of Frasers.

Notwithstanding paragraph (3) of Restriction B, nothing shall prevent Frasers in its absolute discretion from erecting any fence of any type or description in locations where it considers it is necessary to do so in the interests of public safety and/or visual amenity.

The restrictions in paragraphs (1) to (5) (inclusive) shall expire on 30 June 2030.

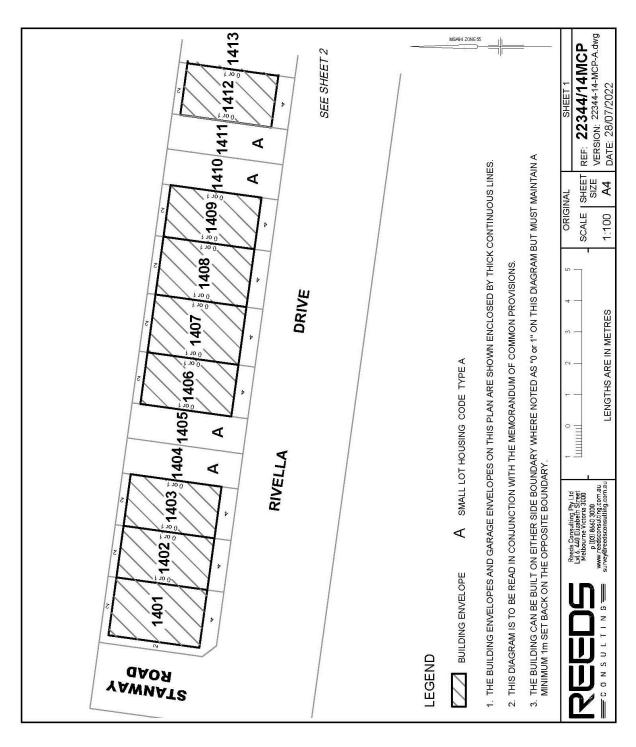
35271702A

Section 91A Transfer of Land Act 1958

This is page 6 of the Memorandum of Common Provisions

Privacy Collection Statement
The information from this form is
collected under statutory authority
and is used for the purpose of
maintaining publicly searchable
registers and indexes.

4 Building Envelope Plans

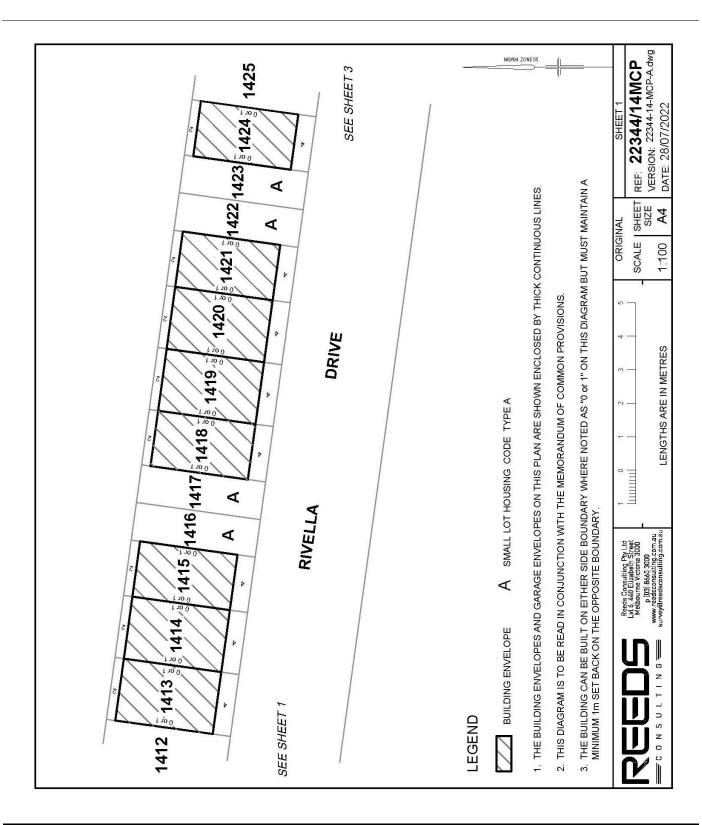


35271702A

Section 91A Transfer of Land Act 1958

This is page 7 of the Memorandum of Common Provisions

Privacy Collection Statement
The information from this form is
collected under statutory authority
and is used for the purpose of
maintaining publicly searchable
registers and indexes.

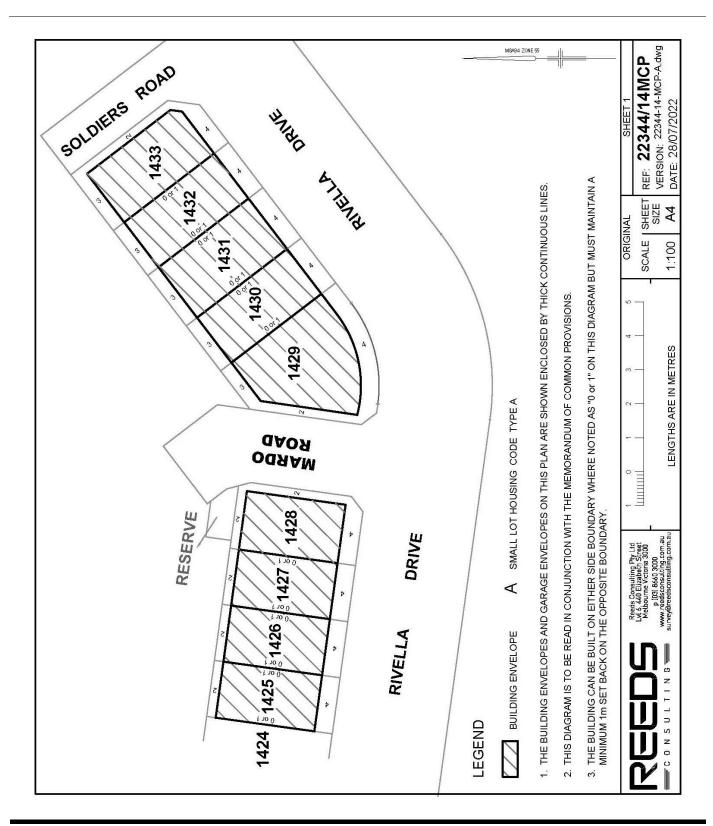


35271702A

Section 91A Transfer of Land Act 1958

This is page 8 of the Memorandum of Common Provisions

Privacy Collection Statement
The information from this form is
collected under statutory authority
and is used for the purpose of
maintaining publicly searchable
registers and indexes.



35271702A

Contact City of Casey

03 9705 5200

NRS: 133 677 (for the deaf, hearing or speech impaired) TIS: 131 450 (Translating and Interpreting Service)

caseycc@casey.vic.gov.au PO Box 1000 Narre Warren VIC 3805

ABN: 43 320 295 742

Customer Service Centres

Narre Warren Bunjil Place, Patrick Northeast Drive

Cranbourne Cranbourne Park Shopping Centre



12 March 2020

Frontlink Pty Ltd C/- Reeds Consulting Pty Ltd **GPO Box 2240** MELBOURNE VIC 3001

Dear Sir/Madam

Permit No.: PInA00048/16

Permit Allows: Multi-Lot Subdivision in stages (up to 1000 lots),

> **Construction and Carry Out Works Including Roadworks** within an Urban Floodway Zone and Land Subject to

Inundation Overlay, Creation of Restrictions and Creation of

Access to a Road in a Road Zone Category 1

Address: 1275 Pound Road CLYDE NORTH VIC 3978

Lot 1 TP 392956D

I refer to your application for an extension of time received on 14 January 2020.

On 12 March 2020, Council's delegate approved the application.

Pursuant to Section 69(2) of the *Planning and Environment Act* 1987, the Responsible Authority extends the time for the starting of the permitted subdivision by **one (1) year**, and, the permitted subdivision must now be:

- started within **four (4) years** of the date of this permit, or, (a)
- (b) completed within five years from the date of starting.

Where the subdivision is to be developed in stages, the time specified for the commencement of the first stage is four (4) years from the date of this permit. The time specified for the commencement of any subsequent stage is ten years from the date of this permit and the time specified for the completion of each stage is five years from the date of its commencement.

N.B. the starting of the subdivision is regarded by Section 68(3A) of the *Planning* and Environment Act 1987 as the certification of the plan under Section 6 of the Subdivision Act 1988. Completion is regarded as registration of the subdivision.

A copy of the permit is **enclosed** for your attention.

If you have any questions about this matter, please contact the undersigned on 9705 5831.

Yours faithfully

Michael Ford Principal Planner Growth and Investment

Enc:

Contact City of Casey

03 9705 5200

NRS: 133 677 (for the deaf, hearing or speech impaired)

TIS: 131 450 (Translating and Interpreting Service)

caseycc@casey.vic.gov.au PO Box 1000 Narre Warren VIC 3805

ABN: ABN 43 320 295 742 Ausdoc: DX 30460 Berwick

Customer Service Centres

Cranbourne - Cranbourne Park Shopping Centre Narre Warren - Civic Centre, Magid Drive Narre Warren South - Amberly Park Shopping Centre



Sebastian Lorenzo/sf

28 April 2017

Frasers Property Australia (Residential) C/- Reeds Consulting Ptv Ltd **GPO Box 2240** MELBOURNE VIC 3001

Dear Sir/Madam

Permit No.:

PInA00048/16

Address:

1275 Pound Road CLYDE NORTH VIC 3978

Lot 1 TP 392956D

Proposal:

Multi-Lot Subdivision in stages (up to 1000 lots)

Construction and Carry Out Works Including Roadworks within an Urban Floodway Zone and Land Subject to Inundation Overlay:

Creation of Restrictions; and,

Creation of Access to a Road in a Road Zone Category 1.

I wish to advise you that your application for the above planning permit was approved by Council on 27 April 2017. Please find enclosed your copy of the Planning Permit.

The granting of this permit does not absolve the person to whom it is granted or any other person from complying with any other Local Law Statute or Regulations.

I also wish to draw your attention to the time limit imposed on the permit. It is the responsibility of the person acting on the permit to seek an extension of time prior to the expiry of this permit.

It is your responsibility to ensure all other relevant permits including Building Septic Health and Local Laws are obtained if required prior to the commencement of any use and/or development.

Yours faithfully

Bill Zombor

Co-ordinator Subdivision Permits

Enc.

Cc: Melbourne Water, VicRoads, South East Water, APT Group (Gas), AusNet Electricity Services Pty Ltd, Public Transport Victoria, APA GasNet, APA VTS Australia (Operations).

Permit No.

PlnA00048/16

Planning scheme

Casey Planning Scheme

Responsible authority

City of Casey

ADDRESS OF THE LAND:

1275 Pound Road CLYDE NORTH VIC 3978 Lot 1 TP 392956D

THE PERMIT ALLOWS:

Multi-Lot Subdivision in stages (up to 1000 lots)

- Construction and Carry Out Works Including Roadworks within an Urban Floodway Zone and Land Subject to Inundation Overlay;
- · Creation of Restrictions; and,
- Creation of Access to a Road in a Road Zone Category 1.

THE FOLLOWING CONDITIONS APPLY TO THIS PERMIT:

Conditions:

1-100 and notes (Inclusive)

Amended Subdivision Master Plan

- 1. Prior to the commencement of works and / or the certification of the first plan of subdivision, an amended Estate Development Plan to the satisfaction of the Responsible Authority must be submitted to and approved by the Responsible Authority. When approved, the plans will be endorsed and will then form part of the permit. The plans must be drawn to scale with dimensions and three copies must be provided (hard copies at an A1 scale). The plans must be generally in accordance with the plan prepared by Reeds Consulting 'Estate Development Plan', (Ref No. 23344P Version H dated 12 October, 2016) but modified to show:
 - (a) All lots numbered.
 - (b) A Stage Sequencing Table included on the plan.
 - (c) The following changes illustrated on the subdivision master plan with the changes supported via a separate plan or document (i.e. FLP / swept path analysis or similar):
 - That sufficient land is set aside on the southern side of the Honour Avenue in Stage 1 to accommodate the roundabout with Riverstone Boulevard.
 - That sufficient land set aside on the southern side of the Honour Avenue in the relevant stage to accommodate the roundabout with Como Parade.
 - (d) A notation on the plans that lots to the north of the intersection of Roads 1, 2 and 3 will not have vehicle access from any future roundabout. This may require the reconfiguration of relevant lots.
 - (e) A notation on the plans that lots to the north and south of the intersection of Roads 20 and 22 will not have vehicle access from any future roundabout. This may require the reconfiguration of relevant lots.
 - (f) A cross-section of that section of Honour Avenue which is widened to 37 metres illustrating the proposed lot boundaries, road pavement, nature strip, indented parking, paths etc.

Date issued: 27 April 2017

Page 1 of 29



Permit No.

PlnA00048/16

Planning scheme

Casey Planning Scheme

Responsible authority Cit

City of Casey

- (g) The location of the median strip and direction of traffic flow for those lots within Stage 1 which are to be accessed from the service road.
- (h) A notation stating that any land required to be set aside for intersection flaring and the ultimate Thompsons Road reservation will be in accordance with the requirements of the Responsible Authority and VicRoads.
- (i) That section of Soldiers Road which is to be close adjoining the government school site nominated as also forming part of the future government school with the area and dimensions of this parcel clearly nominated.
- (j) The indicative alignment of 2.5 metre wide shared paths through open space reserves as identified in Plan 18 of the Clyde North Precinct Structure Plan.
- (k) Identification of a 2.5 metre wide off-road shared path along all proposed Connector Streets and Access Streets Level 2 as shown in Plan 18 of the Clyde North Precinct Structure Plan.
- (I) The indicative location of bus stops as specified in Plan 17 of the Clyde North Precinct Structure Plan.
- (m) A notation specifying that a 3.0 metre wide concrete shared path will be provided along the Thompsons Road frontage of the site at the full cost of the developer to be constructed at the time of the relevant abutting stage.
- (n) The following included within a specific stage of the subdivision:
 - (i) Unencumbered Active Open Space 'E'.
 - (ii) The tree reserve from the new alignment of Soldiers Road to the eastern corner of the subject land.
 - (iii) Road widening / intersection flaring in the south-eastern comer of the site along Thompsons Road.
- (o) Dimensions of all municipal reserves (including tree reserves) with any tree reserve to Thompsons Road having a minimum width of 12.0 metres.
- (p) Dimensions of the land set aside in the relevant stage which is being added to the existing Soldiers Road reserve to form the Connector Street on the site's eastern boundary. The overall road reservation is to be identified as having a minimum road reserve width of 31 metres in accordance with the Clyde North PSP Plan 16 – Road Network and Plan 18 – Walking & Trails Plan.
- (q) The width of each extended driveway / driveway link and a notation added to state that car parking will be provided within that space at a rate of one per lot accessed from the driveway link.
- (r) All proposed substation / kiosk sites clearly identified with a contrasting colour.
- (s) The roundabout at the intersection of Road 38, Soldiers Road Extension and Road 41 removed.
- (t) The location of Road 38 moved further north and designed and located as a left in / left out in accordance with Plan 16 Road Network of the Clyde North PSP with a notation stating that right turn movements are subject to VicRoads approval.
- (u) Road 41 designed and located as a left in / left out in accordance with Plan 16 Road

Date issued: 27 April 2017

Page 2 of 29



Permit No.

PlnA00048/16

Planning scheme

Casey Planning Scheme

Responsible authority

City of Casey

Network of the Clyde North PSP with a notation stating that right turn movements are subject to VicRoads approval.

(v) Each of the encumbered open space areas which serve as drainage function nominated as "Encumbered Open Space (Melbourne Water Drainage Reserve)".

Public Infrastructure Plan

- 2. Prior to the commencement of works and / or the certification of the first plan of subdivision, a Public Infrastructure Plan to the satisfaction of the Responsible Authority must be submitted to and approved by the Responsible Authority. The Public Infrastructure Plan must address the following:
 - (a) What land may be affected or required for the provision of public infrastructure works and the timing of when such land will be provided.
 - (b) The provision, staging and timing of stormwater drainage works, including any temporary drainage works approved by Melbourne Water and the Responsible Authority.
 - (c) The provision, staging and timing of road works (including intersections) internal and external to the land consistent with any relevant traffic report or assessment.
 - (d) The provision of public open space and tree reserves.
 - (e) The landscaping of any land.
 - (f) What (if any) infrastructure set out in the Development Contributions Plan applying to the land is sought to be provided as "works in lieu" subject to the consent of Casey City Council.
 - (g) Include the following notation:
 - (i) The permit applicant acknowledges to Council that the approval of the Permit PIP by Council is being done by Council in its capacity as the Responsible Authority and does not provide any indication or advice as to whether Council, acting in its capacity as the Collecting Agency under the relevant Development Contributions Plan, will approve a proposal to carry out any DCP projects as works in kind. The permit applicant acknowledges that a separate and formal request to carry out a DCP project as a works in kind project is required.
 - (h) Any other relevant matter related to the provision of infrastructure reasonably required by the responsible authority including:
 - (i) The northern section of the existing Soldiers Road reservation (abutting Superlot B) will not be closed until the new alignment of Soldiers Road has been constructed and a working connection is available to the north and to Thompsons Road to the satisfaction of the Responsible Authority.
 - (ii) The southern section of the existing Soldiers Road reservation (abutting Superlot C – school site) will not be closed until an alternative access to Thompsons Road and to Soldiers Road to the north is in place to the satisfaction of the Responsible Authority.

Date issued: 27 April 2017

Page 3 of 29



Permit No.

PlnA00048/16

Planning scheme

Casey Planning Scheme

Responsible authority City of Casey

The construction of a roundabout at the intersection of Como Parade, Honour (iii) Avenue and the future Connector Street into Superlot A, specifying that land required to accommodate the roundabout and the construction of that roundabout will occur upon the future development of Superlot A, or with the relevant abutting stage to the satisfaction of the responsible authority.

Intersection RD10 (as referenced in the Clyde North Development Contributions Plan) and the left-in left-out intersection to the south of Intersection RD10 on the future Soldiers Road alignment, specifying that any land to accommodate these intersections and the construction of those intersections will occur as part of the development of Superlots A and/or B which will be the subject of a separate application or when Soldiers Road extension (Arterial Road) is constructed, with the timing to be determined in consultation with the responsible authority.

Street Tree Master Plan

- Before the certification of the first plan of subdivision, a Street Tree Master Plan for the whole of the estate prepared by a person suitably qualified or experienced in landscape design to the satisfaction of the Responsible Authority must be submitted to and approved by the Responsible Authority. When approved, the plan will be endorsed and will then form part of the permit. The plan must be drawn to scale with dimensions and three copies must be provided. The Street Tree Master Plan must show:
 - (a) Vegetation that is approved to be retained.
 - (b) Buildings and trees (including botanical names) on neighbouring properties where impacted on by the proposed subdivision.
 - The proposed road reserve widths including proposed areas within the road reserves set (c) aside for the retention of existing vegetation.
 - The general layout of street tree plantings including the proposed tree species, (d)
 - (e) The indicative location of paths and trails as per the PSP and approved subdivision master plan.
 - The location of fencing including tree, walkway and vehicle exclusion fencing. (f)
 - Indicative road reserve cross-sections with street tree planting illustrated. (g)
 - Consistency of streetscape planting where streets continue from adjoining (h) developments into the subject site. Note: It is the developer's responsibility to liaise with adjoining developer(s) to ensure planting consistency.

All species selected must be to the satisfaction of the Responsible Authority.

Open Space Landscape Master Plan

4. Before the certification of the plan of subdivision for a stage which creates an open space reserve, an open space landscape master plan for the respective reserve prepared by a person suitably qualified or experienced in landscape design to the satisfaction of the Responsible Authority must be submitted to and approved by the Responsible Authority. When approved, the plan will be endorsed and will then form part of the permit. The plan

Date issued: 27 April 2017

Page 4 of 29



Permit No.

PlnA00048/16

Planning scheme

Casey Planning Scheme

Responsible authority

City of Casey

must be drawn to scale with dimensions and three copies must be provided. The Open Space Landscape Master Plan must show:

- (a) Vegetation that is approved to be retained, removed and/or lopped.
- (b) Buildings and trees (including botanical names) on neighbouring properties within three metres of the boundary.
- (c) Site contours and any proposed changes to existing levels including any structural elements such as retaining walls.
- (d) The area and dimensions of the open space reserve.
- (e) The general layout of reserve plantings including the proposed location of evergreen and deciduous tree species, and an indicative species list of all proposed planting
- (f) The proposed location of structures and furniture items.
- (g) The proposed location of paths, trails and any other pavement areas.
- (h) The proposed location of playgrounds including a list of proposed play elements and age groups of play.
- (i) The location of fencing including tree, walkway, vehicle exclusion and open space reserve fencing.

All species selected must be to the satisfaction of the Responsible Authority.

Miscellaneous

- 5. The subdivision master plan and any other documentation endorsed to form part of the permit must not be altered or modified without the prior written consent of the Responsible Authority.
- 6. The subdivision must proceed in the order of stages shown on the endorsed plans unless otherwise agreed in writing by the Responsible Authority.

Small Lot Housing Code

- 7. Prior to the certification of the plan of subdivision for the relevant stage, a plan must be submitted for approval to the satisfaction of the responsible authority. The plan must identify the lots that will include a restriction on title allowing the use of the provisions of the Small Lot Housing Code incorporated pursuant to Clause 81 of the Casey Planning Scheme.
- 8. The plan of subdivision submitted for certification must identify whether Type A or Type B of the Small Lot Housing Code applies to each lot to the satisfaction of the responsible authority.

Section 173 Agreement

9. Before the first Plan of Subdivision is certified under the Subdivision Act 1988, or at such other time which is agreed in writing by Council and the Development Agency under the relevant Contributions Plan, the owner must enter into an agreement or agreements under Section 173 of the Planning and Environment Act 1987 (Act) with the responsible authority which provides for:

Date issued: 27 April 2017

Page 5 of 29



Permit No.

PlnA00048/16

Planning scheme

Casey Planning Scheme

Responsible authority

City of Casey

(a) The implementation of the Public Infrastructure Plan approved under this permit;

- (b) The transfer to or vesting in Council of any land required for road widening or public open space or any other infrastructure project funded under the relevant Development Contributions Plan at a time which is agreed with Council and the Development Agency under the relevant Development Contributions Plan;
- (c) The equalisation of public open space contributions having regard to the amount specified in the schedule to Clause 52.01 of the Casey Planning Scheme (3.54%) and the Property Specific Land Budget contained within the relevant Precinct Structure Plan.
- (d) If applicable, the prohibition of the sale of lots or vesting of reserves created prior to their embellishment/servicing having regard to the approved Public Infrastructure Plan until such time as they are embellished/serviced with respect to the applicable conditions of the Permit and a Statement of Compliance has been issued for the relevant stage in which they will be embellished/serviced, unless with the written consent of the Responsible Authority.

Where such lots/reserve are created and if relevant, the production of a certificate issued by the State Revenue Office stating that there will be no Growth Areas Infrastructure Contribution liability in respect of any land to be vested in Council or alternatively evidence of payment of that Contribution to the satisfaction of the Responsible Authority prior to the issue of a Statement of Compliance for the relevant stage in which the land will be embellished/serviced in accordance with the approved Public Infrastructure Plan.

(e) The timing of any credit or payments to be made to a person in respect of any infrastructure project having regard to the availability of funds in the Clyde Development Contributions Plan.

The owner/applicant must pay the Responsible Authority's reasonable costs for the preparation, execution and registration of the Section 173 Agreement.

Actions Prior to Works and/or Certification

- 10. Prior to the certification of any plan of subdivision (or a relevant stage of a subdivision), building envelopes in accordance with Part 4 of the Building Regulations must be submitted to the Responsible Authority for approval for lots of between 250 square metres and 500 square metres where the Small Lot Housing Code is not applied, all to the satisfaction of the Responsible Authority. Once approved the plans will be endorsed and form part of the Permit. The building envelopes must be designed to consider the provision of solar access and any other requirements provided on the plans endorsed to the Permit as relevant, and must show:
 - (a) At least a 4 metre front setback to all lots, except:
 - (i) for lots of between 250 and 300 square metres opposite or abutting a passive or active open space area or local town centre / activity centre where the front setback can be reduced to 3 metres.
 - (ii) for lots over 300 square metres which adjoin a bank / row of Small Lot Housing Code lots whereby a reduced setback may be considered to the Satisfaction of the Responsible Authority.

Date issued: 27 April 2017

Page 6 of 29



Permit No.

PlnA00048/16

PLANNING PERMIT

Planning scheme

Casey Planning Scheme

Responsible authority City of Casey

- (b) At least a 1 metre offset from any boundary abutting a reserve.
- (c) At least a 2 metre offset from any boundary abutting a side street.
- A Build to Boundary Zone must only apply to one side boundary. This can be shown on both side boundaries with a notation stipulating that only one of these zones can be utilised per lot in relation to the location of the crossover provided to that lot.
- 11. Prior to the certification of any plan of subdivision (or a relevant stage of a subdivision), any restrictions on the plan of subdivision including relevant "Design Guidelines" and / or Memorandum of Common Provisions must be submitted to the Responsible Authority for approval and applied to all lots to the satisfaction of the Responsible Authority. Once approved, the restrictions and associated documentation will be endorsed and form part of the permit. The restrictions / Design Guidelines / Memorandum of Common Provisions must include:
 - (a) A restriction that does not allow garage openings to occupy more than 40% of the width of the primary frontage, unless the building is two or more storeys and on a lot with an area between 250 to 300 square metres whereby the garage opening must not exceed 30% of the area of the front façade of the dwelling with the area of the front façade measured from a two dimensional elevation plan of the facade excluding the area of the roof of the dwelling
 - A restriction that does not allow garages or carports to be setback less than 5.5 metres from the primary frontage, unless a building envelope within an associated plan of subdivision allows a primary frontage setback of 3 metres, whereby the garage or carports shall not be setback less than 5 metres from the primary frontage; or, in special circumstances where lots are identified on the building envelope within an associated plan of subdivision as having an alternative garage setback whereby garages on those lots must not be setback between 3 and 5 metres from the primary frontage.
 - (c) Differentiation of fencing restrictions for corner lots as opposed to standard lots in relation to fencing of a side boundary, acknowledging that corner lots should address both the primary and secondary street frontage.
 - A consent mechanism with respect to building outside of a building envelope with the written consent of the Responsible Authority.
- 12. Before any plan of subdivision is certified under the Subdivision Act 1988, for each stage of the subdivision, a schedule of lots created and housing densities, must be submitted to Council showing the number of lots created in the stage together with cumulative totals of any lots created and housing densities in earlier stages of the subdivision, to the satisfaction of the Responsible Authority.
- 13. Prior to certification of any plan of subdivision, the plan must be referred to the following authorities under Section 8 of the Subdivision Act:
 - Melbourne Water:
 - South East Water:
 - Country Fire Authority;
 - APA Group (APT O&M Services Pty Ltd);

Date issued: 27 April 2017

Page 7 of 29



Permit No.

PlnA00048/16

Planning scheme

Casey Planning Scheme

Responsible authority City of Casey

- Ausnet Services:
- VicRoads; and
- Public Transport Victoria (only where the stage being created contains a bus route, in accordance with condition 59 (b)).

Certification Plans

- 14. The plans submitted for certification must be in accordance with the endorsed plans but modified to show to the satisfaction of the Responsible Authority and relevant servicing authorities:
 - All easements required by servicing authorities as well as any easements required by (a) the responsible authority over any temporary drainage assets which are to be managed by the responsible authority.
 - (b) Building envelopes and the creation of restrictions to accord with those identified on plans/documents endorsed to the Permit.
 - Unless otherwise agreed in writing by the Responsible Authority, road reserve and court (c) head dimensions in accordance with the Growth Area Authorities standard drawings.
 - (d) Any land required to be set aside for the purpose for road widening and to be vested in Council in accordance any relevant condition of this permit. .
 - (e) Any tree reserves to be vested with the City of Casey.
 - All bearings, distances, street names, lot numbers, lot sizes, reserves and easements. (f)

Salvage Plan

- 15. Prior to the commencement of works: a Salvage Plan for threatened species including Southern Toadlet, Glossy Grass Skink and Growling Grass Frog must be prepared to the satisfaction of the Secretary to the Department of Sustainability and Environment and the approval of the responsible authority.
- 16. The approved Salvage Plan must be implemented to the satisfaction of the Secretary to the Department of Sustainability and Environment and the responsible authority.

Clyde North Native Vegetation Precinct Plan (NVPP)

- 17. Prior to the removal, destruction or lopping of any native vegetation within any property (based on the property number in Map 1 of the NVPP), offsets must be provided, and a legal agreement entered into, in relation to all of the native vegetation within that property which this Native Vegetation Precinct Plan allows to be removed, destroyed or lopped, to the satisfaction of the Secretary to the Department of Sustainability and Environment. In determining the offset to be required in relation to any property, the Secretary to the Department of Sustainability and Environment will seek to give effect to Victoria's Native Vegetation Management: A Framework for Action and will be guided by the offsets identified in Table 5 and Table 6, in relation to the relevant vegetation authorised to be removed.
- 18. Prior to commencement of any works including vegetation removal a highly visible vegetation protection fence must be erected around twice the canopy distance of each

Date issued: 27 April 2017

Page 8 of 29



Permit No.

PlnA00048/16

Planning scheme

Casey Planning Scheme

Responsible authority City of Casey

scattered tree and more than 2 metres from areas of all other native vegetation which have been identified to be protected unless otherwise agreed to in writing by the Secretary to the Department of Sustainability and environment and to the satisfaction of the responsible authority.

- 19. Any construction stockpiles, fill and machinery must be placed away from areas supporting native vegetation and drainage lines to the satisfaction of the responsible authority.
- Prior to felling any tree which may be removed, the tree must be examined by a suitably qualified zoologist for the presence of fauna in hollows or external nests. If native fauna species are located, they must be salvaged and relocated to the closest suitable vegetation, in consultation with the Department of Sustainability and Environment.
- 21. All earthworks must be undertaken in a manner that will minimise soil erosion and adhere to Construction Techniques for Sediment Pollution Control, EPA 1991.
- 22. Only indigenous plants of local provenance may be used in revegetation works of conservation areas.
- 23. Water run-off must be designed to ensure that native vegetation to be protected is not compromised.
- 24. Any native vegetation to be removed (in accordance with this NVPP) must be clearly marked on site to the satisfaction of the Responsible Authority whilst works are being undertaken in the vicinity.

Prior to the Commencement of Works

- 25. If Thompsons Road is to be used by construction traffic, before construction associated with the approved subdivision commences on site. Thompsons Road must be constructed to a standard sufficient to accommodate construction vehicles from Berwick-Cranbourne Road through to construction access to the subject site, to the satisfaction of the Responsible Authority and VicRoads.
- 26. Before any road/drainage works associated with each stage of the subdivision start, detailed construction plans to the satisfaction of the Responsible Authority must be submitted to and approved by the Responsible Authority. The plans must be drawn to scale with dimensions and three copies must be provided. The plans must include, as relevant:
 - Functional layout plans for the interim and ultimate intersection of any internal road and (a) existing or future arterial roads as approved by VicRoads and the Responsible Authority, along with detailed design of the interim intersections;
 - Detailed design of any roadworks being undertaken by the development proponent (b) external to the site to the satisfaction of VicRoads and the Responsible Authority.
 - Fully sealed pavements with kerb and channel (or rollover kerbs where appropriate) to dimensions generally in accordance with the relevant road cross-sections in the Precinct Structure Plan applying to the land;
 - Traffic management devices;

Date issued: 27 April 2017

Page 9 of 29



Permit No.

PlnA00048/16

Planning scheme

Casey Planning Scheme

Responsible authority City of Casey

- Vehicle exclusion fencing where necessary; (e)
- Where a construction plan contains a road identified as a bus route within the Precinct (f) Structure Plan applying to the land, the cross section of the road must comply with the Precinct Structure Plan and be to the satisfaction of Public Transport Victoria;
- Corner splays, as required, to suit the road function; (g)
- (h) Driveway links designed to provide one (1) visitor space per lot served by the link;
- Concrete footpaths and/or shared paths in accordance with the relevant Precinct (i) Structure Plan on both sides of each roadway with the exception of the side of a road that abuts a public open space;
- (i) Shared paths along:
 - Both sides of the Soldiers Road identified as RD-04 in the Clyde North DCP. (i)
 - The north side of Thompsons Road. (ii)
 - Along the drainage reserves between the north-west (Honour Avenue) corner of the site and east (existing Soldiers Road) boundary of the site to the satisfaction of the Responsible Authority.
 - as well as where identified in the Clyde North PSP and on the endorsed plans. (iv)
- (k) A vehicular crossing to each lot, except those nominated as a medium density lot or superlot on the endorsed plan, designed in accordance with the Growth Areas Authority Standard Drawings unless otherwise agreed. Unless an alternative treatment is approved by the Responsible Authority, crossovers on lots with frontages of 10 metres or less must abut a crossover on an abutting lot to create a combined crossover of no more than 3 metres in width (excluding splays) at the kerb. Crossovers should be:
 - located on the long side of corner sites where roundabout splitter islands will (i) hinder access.
 - located a minimum of 1 metre from any service facilities. (ii)
 - offset a minimum of 6 metres from the tangent point of any side streets (refer to Australian Standards, Parking Facilities, Part 1: Off-street car parking).
- Temporary turnaround areas within the site for waste collection vehicles (8.8 metres in (1)length) at the dead end of any road:
- (m) Drainage systems, including:
 - All aspects of the stormwater drainage system including drainage reserves and (i) retarding basins, wetlands, stormwater connections and outfalls and any Water Sensitive Urban Design Measures (if relevant);
 - features to prevent litter, sediment and oils from entering the drainage system (ii) and/or cut-off drains to intercept stormwater run-off from adjoining properties. Such features may be suitably sized litter traps for surface rubbish, oil and sediment. These devices must be constructed within the works upstream of the outfall drain for the subdivision: and

Date issued: 27 April 2017

Page 10 of 29



Permit No.

PlnA00048/16

Planning scheme

Casey Planning Scheme

Responsible authority City of Casey

- measures to satisfy the objectives of "Best Practice Environmental Management (iii) Guidelines" (CSIRO 1999) to reduce or retain in total 80% of suspended solids. 45% phosphorus, 45% nitrogen; and 70% litter/ gross pollutants larger than 5mm" and meet the intended outcomes of Clause 56 of the planning scheme to the satisfaction of the responsible authority; and,
- (iv) construction details of any temporary drainage works approved by Melbourne Water and the Responsible Authority, along with details of any safety measures, edge treatments and separation distances between those works and the land being subdivided;
- Permanent survey marks, levelled to the Australian Height Datum and coordinated to (n) the Australian Map Grid;
- (0) The location of street lighting:
- (p) Any water sensitive urban design features;
- Details of any cut and fill; (q)
- (r) Services located in shared trenches wherever possible.
- (s) Fibre optic conduit network throughout the subdivision; and
- All concrete and construction materials used on site must comply with AS 2159-2009 (t) and AS 3600-2009.
- All shared paths / on-road bike paths as required by the Clyde North PSP and as illustrated on the endorsed subdivision master plan.

The engineering construction plans must include, at the relevant stage as identified on the Public Infrastructure Plan approved under this Permit, any lot or reserve previously created from the parent title that has yet to be embellished/serviced in accordance with the requirements of this Permit.

- Before the development starts, drainage construction plans to the satisfaction of the Responsible Authority must be submitted to and approved by the Responsible Authority. The plans must be drawn to scale with dimensions and three copies must be provided. The plans must address the following matters:
 - The drainage system for the subdivision must cater for any and all external catchments (a) that are draining towards the subdivision from any upstream catchments.
 - The drainage system must protect the subdivision from any rural storm water flows draining towards the site from upstream catchments.
 - The drainage system must prevent stormwater from overflowing in an uncontrolled manner from the site onto adjacent properties.
 - The stormwater discharge from this site must not exceed the allowable discharge. If the stormwater from this development exceeds the allowable capacity of the outlet drainage, then a stormwater retarding system will be required. Please contact City of Casey Engineering Department for further information.
- 28. No less than 14 days before the works commence a site specific Environmental Management

Date issued: 27 April 2017

Page 11 of 29



Permit No.

PlnA00048/16

Planning scheme

Casey Planning Scheme

Responsible authority

City of Casey

Plan (Site EMP) must be submitted to and approved by the Responsible Authority. The Site EMP must be prepared in accordance with Council's 'Site EMP Kit' to the satisfaction of the Responsible Authority. No alterations to the Site EMP may occur without the consent of the Responsible Authority. All works must be undertaken in accordance with the approved Site EMP to the satisfaction of the Responsible Authority.

In preparation of the Site EMP, the applicant must use the environmental protection measures as set out in EPA's publication 480 "Environmental Management Guidelines for Major Construction Sites" unless it can be demonstrated that alternative techniques can fulfill the specified site requirements.

- 29. Before the start of any landscaping works for any stage of the subdivision, a detailed landscape plan and plant schedule for that stage prepared by a person suitably qualified or experienced in landscape design to the satisfaction of the Responsible Authority must be submitted to and approved by the Responsible Authority. The plan must show the proposed landscape and plant schedule for all public open space areas, including streetscapes, parkland water retention areas, buffer zones, service corridors and community uses. When approved, the plan will be endorsed and will then form part of the permit. The plan must be drawn to scale with dimensions and three copies must be provided. The landscaping plan must be generally in accordance with the landscape master plan approved under the relevant condition of this permit except that the plan must show:
 - (a) Existing vegetation that is approved to be retained.
 - (b) New plantings including their layout to be provided in all road, open space, plantation and municipal reserves.
 - (c) A detailed plant schedule including all proposed tree, shrub, groundcover and climbing plant species.
 - (d) The proposed location and final set out of paths, areas of pavement, playgrounds, play items, structures and street furniture.
 - (e) Detailed planting and construction drawings including site contours and any proposed changes to existing levels including any structural elements such as retaining walls.
 - (f) Additional supporting information, such as certified structural designs or building forms

Note that A-Spec digital documentation for open space assets must be provided at Practical Completion stage of landscape construction in a format consistent with Condition No.61.

All species selected must be to the satisfaction of the Responsible Authority.

30. The developer must notify the Responsible Authority a minimum of 7 days prior to commencing street tree planting and landscaping so that surveillance of the works can be undertaken.

Conservation Management Plan

31. The Clyde North PSP Cardinia Creek: Threatened Fauna Conservation Management Plan, approved by the Department of Sustainability and Environment and endorsed by the Responsible Authority must be implemented to the satisfaction of the Secretary to the

Date issued: 27 April 2017

Page 12 of 29



Permit No.

PlnA00048/16

Planning scheme

Casey Planning Scheme

Responsible authority City of Casey

Department of Sustainability and Environment, Melbourne Water, and the Responsible Authority. Implementation requires that any specified actions relevant to the site must be carried out in accordance with the approved Conservation Management Plan.

32. Before the statement of compliance is issued under the Subdivision Act 1988 the applicant or owner must make a financial contribution to Melbourne Water in accordance with Section 5.2 Funding of the Clyde North PSP Cardinia Creek: Threatened Fauna Conservation Management Plan.

Engineering fees

- Before approval of the engineering plan/s submitted under Section 15(1) of the Subdivision Act 1988, the developer must pay Council an amount equivalent to 0.75% of the estimated cost of constructing the works proposed on the engineering plan.
- 34. Before the issue of a Statement of Compliance for the plan of subdivision under the Subdivision Act 1988, the developer must pay Council an amount equivalent to 2.5% of the estimated cost of the works which are subject to supervision in accordance with Section 17(2)(b) of the Subdivision Act 1988.

Development Contributions

- 35. A Development Infrastructure Levy, in accordance with the provisions of the Clyde North Development Contributions Plan must be paid by the applicant to the Collecting Agency after certification of the relevant plan of subdivision but not more than 21 days prior to the issue of a Statement of Compliance in respect of that plan under the Subdivision Act 1988.
- 36. Where the subdivision is to be developed in stages the infrastructure levy for the stage to be developed only may be paid to Casey City Council within 21 days prior to the issue of a Statement of Compliance in respect of that stage, provided that a Schedule of Development Contributions is submitted with each stage of the plan of subdivision. This Schedule must show the amount of development contributions payable for each stage and value of the contributions in respect of prior stages to the satisfaction of Casey City Council.

Community Infrastructure Levy

Before the issue of a Statement of Compliance for any stage of the subdivision the developer must make payment to Council for the provision of Community Infrastructure, unless before the relevant plan of subdivision is certified under the Subdivision Act 1988, the owner enters into an agreement with the Responsible Authority made pursuant to Section 173 of the Planning and Environment Act 1987 ('the Act') and made application to the Registrar of Titles to have the agreement registered on the title to the land under Section 181 of the Act, which provides for the payment of a Community Infrastructure Levy to Council by a future land owner in accordance with the provisions of the Development Contributions Plan applying to the land and Section 46O of the Act.

The owner/applicant must pay the Responsible Authority's costs of the preparation, execution and registration of the Section 173 agreement.

Date issued: 27 April 2017

Page 13 of 29



Permit No.

PlnA00048/16

Planning scheme

Casey Planning Scheme

Responsible authority

City of Casey

Growth Areas Infrastructure Contribution

- 38. Where the land is subdivided so as to create a lot or a reserve that is proposed or anticipated to be transferred to or vested in Council pursuant to the relevant Development Contributions Plan, the owner or developer of the land must, prior to the transfer to or vesting of that lot or reserve in Council (transaction):
 - (a) pay the Growth Areas Infrastructure Charge (**GAIC**) if a GAIC event could occur subsequent to the transfer to or vesting of the lot or reserve in Council provided that the development and the associated issue of a Building Permit which may give rise to the GAIC event is consistent with the manner in which that lot or reserve is anticipated to be developed under the relevant Development Contribution Plan or the relevant Precinct Structure Plan; and
 - (b) produce and provide to Council a Certificate of Release under section 201SY of the Planning and Environment Act 1987 (Act) in respect of that lot or reserve;

or

- (c) pay the **GAIC** liability in respect of that lot or reserve which is triggered upon the happening of the transaction; and
- (d) produce and provide to Council a Certificate of Release under section 201SY of the Act in respect of that lot or reserve.

Prior to Statement of Compliance

- 39. Before the issue of a Statement of Compliance for any stage of the subdivision under the Subdivision Act 1988, the developer must construct in accordance with the approved engineering construction plan/s and to the satisfaction of the Responsible Authority:
 - (a) Roads, including traffic management devices, kerb and channel, footpaths, shared foot/cycle paths and vehicular crossings to each lot;
 - (b) Intersections and road construction projects are required by relevant conditions of this permit.
 - (c) Drainage and any water sensitive urban design features;
 - (d) Fibre optic conduits;
 - (e) Permanent survey marks, levelled to the Australian Height Datum and coordinated to the Australian Map Grid;
 - (f) Temporary turnaround areas;
 - (g) Any tree protection fencing; and
 - (h) Lighting of roads and pedestrian/cycle paths designed and provided in accordance with Australian Standard 1158.1.
 - (i) The relevant intersections of the internal roads.

Date issued: 27 April 2017

Page 14 of 29



Permit No.

PlnA00048/16

Planning scheme

Casey Planning Scheme

Responsible authority City of Casey

- 40. Prior to the issue of a Statement of Compliance for Stage 1, suitable and sealed road access must be available to that stage through neighbouring subdivisions to the satisfaction of the Responsible Authority.
- 41. Prior to the issue of a Statement of Compliance for the 700th Lot (or unless otherwise agreed to in writing by Council and VicRoads) of this approved subdivision, the road flaring required by RD-20 in the Clyde North DCP and the intersection IN-53-03 as identified in the Clyde DCP must be constructed in accordance with the relevant Development Contributions Plan to a standard which is to the satisfaction of the Responsible Authority and VicRoads.
- Prior to the issue of a Statement of Compliance for the 866th Lot (or unless otherwise agreed to in writing by Council and VicRoads) of this approved subdivision, the road flaring required by RD-21 in the Clyde North DCP and the intersection IN-53-04 as identified in the Clyde DCP must be constructed in accordance with the relevant Development Contributions Plan to a standard which is to the satisfaction of the Responsible Authority and VicRoads.
- Prior to the issue of a Statement of Compliance for the 866th Lot (or unless otherwise agreed to in writing by Council and VicRoads) of this approved subdivision, the re-aligned Soldiers Road required by RD-01 (land) and RD-04 (construction) must be provided in its entirety from the northern property boundary of the site to the southern property boundary of the site with suitable connections provided to the existing Soldiers Road in the north and Thompsons Road in the south. The road must be constructed in accordance with the relevant Development Contributions Plan to a standard which is to the satisfaction of the Responsible Authority and VicRoads.
- 44. Prior to the issue of a Statement of Compliance for the Plan of Subdivision that creates the full extent of the Connector Street (existing Soldiers Road reservation along the eastern boundary of the site), this 31 metre wide connector street must be constructed and full access provided to lots directly fronting that road to the satisfaction of the Responsible Authority.
- Prior to the issue of a Statement of Compliance for the relevant stage, fees must be paid to 45. the Responsible Authority to cover the costs of ten (10) years of maintenance of the traffic signals associated with any signalised intersection, if these signals are to be delivered as part of the approved subdivision. The applicable fee is to be in line with VicRoads "Standard Requirements – Developer Funded Projects," to the satisfaction of the Responsible Authority.
- The landscaping works shown on the approved plans for each stage must be carried out and completed or bonded to the satisfaction of the Responsible Authority, before the issue of a Statement of Compliance for each stage or by such later date as is approved by the Responsible Authority in writing.
- 47. Prior to the issue of a Statement of Compliance (or such later date as approved in writing by the Responsible Authority), all public open space areas, including, parklands, water retention areas, buffer zones, service corridors, community use areas and all streetscapes including road and plantation reserves must be landscaped and planted as shown on the approved landscape construction plans, (or bonded), to the satisfaction of the Responsible Authority.
- 48. Prior to the issue of a Statement of Compliance for any plan of subdivision under this permit that creates any public open space (where not otherwise provided for under the Clyde North

Date issued: 27 April 2017

Page 15 of 29



Permit No.

PlnA00048/16

Planning scheme

Casey Planning Scheme

Responsible authority

City of Casey

Development Contributions Plan) the owner must re-grade, top dress, landscape and otherwise embellish the land to the satisfaction of the Responsible Authority including the following works:

- (a) Removal of all existing disused structures, foundations, pipelines or stockpiles.
- (b) Cleared of rubbish and environmental weeds, levelled, topsoiled and grassed with warm climate grass (unless a conservation reserve).
- (c) Provision of water tapping.
- (d) Provision of planting and park furniture as identified on the approved landscape construction plans;
- (e) Vehicles exclusion devices (fence or other suitable method) with controlled access points.
- (f) Shared paths and / or footpaths as shown in the plans both endorsed and approved under this permit and the approved Precinct Structure Plan applying to the land.

Public Open Space

49. Before the Statement of Compliance is issued under the *Subdivision Act* 1988 for any stage, a public open space contribution must be provided in accordance with the Schedule to Clause 52.01 of the Casey Planning Scheme in a manner consistent with the Clyde North Precinct Structure Plan.

Filling and works

50. All filling on the site over 300mm must be carried out, supervised, completed and recorded in accordance with AS 3798 - 2007 (Guidelines on earthworks for commercial and residential developments) to specifications to the satisfaction of the Responsible Authority. The geotechnical authority responsible for supervision and testing under this condition must be independently engaged by the applicant and not be engaged by the contractor carrying out the works. Before the issue of a Statement of Compliance unless otherwise agreed in writing by the Responsible Authority, compaction test results and a report shall be provided to the satisfaction of the Responsible Authority.

Mandatory Conditions for Subdivision Permits – Clause 66.01-1

- 51. The owner of the land must enter into an agreement with:
 - (a) a telecommunications network or service provider for the provision of telecommunication services to each lot shown on the endorsed plan in accordance with the provider's requirements and relevant legislation at the time; and
 - (b) a suitably qualified person for the provision of fibre ready telecommunication facilities to each lot shown on the endorsed plan in accordance with any industry specifications or any standards set by the Australian Communications and Media Authority, unless the applicant can demonstrate that the land is in an area where the National Broadband Network will not be provided by optical fibre.

Date issued: 27 April 2017

Page 16 of 29

Signature for the responsible authority ...



Permit No.

PlnA00048/16

Planning scheme

Casey Planning Scheme

Responsible authority

City of Casey

- 52. Before the issue of a Statement of Compliance for any stage of the subdivision under the *Subdivision Act* 1988, the owner of the land must provide written confirmation from:
 - (a) a telecommunications network or service provider that all lots are connected to or are ready for connection to telecommunications services in accordance with the provider's requirements and relevant legislation at the time; and
 - (b) a suitably qualified person that fibre ready telecommunication facilities have been provided in accordance with any industry specifications or any standards set by the Australian Communications and Media Authority, unless the applicant can demonstrate that the land is in an area where the National Broadband Network will not be provided by optical fibre.

Referral Authority Conditions

- 53. Melbourne Water conditions require that:
 - (a) Prior to the issue of a Statement of Compliance, the Owner shall enter into and comply with an agreement with Melbourne Water Corporation for the acceptance of surface and storm water from the subject land directly or indirectly into Melbourne Water's drainage systems and waterways, the provision of drainage works and other matters in accordance with the statutory powers of Melbourne Water Corporation.
 - (b) Polluted and sediment laden runoff shall not be discharged directly or indirectly into Melbourne Water's drains or waterways.
 - (c) Prior to the certification of any stage of the development a drainage strategy must be submitted and approved by Melbourne Water, demonstrating the proposed alignment for the 1 in 5 year drainage infrastructure and overland flow paths directions for the 1 in 100 year ARI flood event. Details of the outlet connections (temporary and permanent), relevant calculations and treatment measures must be included. MUSIC models, design plans and approvals from the relevant authorities and downstream landowners must also be submitted. The development plan must be in accordance with the approved drainage strategy.
 - (d) Prior to certification, the development plan must show roads on either side of the of the drainage reserve corridor to the satisfaction of Council and Melbourne Water.
 - (e) Engineering plans of the subdivision (in electronic format) are to be forwarded to Melbourne Water for comment / approval.
 - (f) All new lots are to be filled to a minimum of either 300mm above the 1 in 100 year flood level associated with an existing or proposed Melbourne Water pipeline or 600mm above the 1 in 100 year flood level associated with an existing or proposed Melbourne Water waterway, wetland or retarding basin whichever one is greater.
 - (g) A Certified Survey plan is to be submitted for approval after the completion of filling, verifying that the specific fill levels have been achieved. This will require prior to the issue of a Statement of Compliance for the subdivision.
 - (h) The subdivision is to make provision for overland flows from the upstream catchment utilising roads and / or reserves. Alignment of roads and reserves with any adjoining estates must ensure continuity and provide uninterrupted conveyance of overland flows.

Date issued: 27 April 2017

Page 17 of 29

Signature for the responsible authority



Permit No.

PlnA00048/16

Planning scheme

Casey Planning Scheme

Responsible authority

City of Casey

- (i) Any road or access way intended to act as a stormwater overland flow path must be designed and constructed to comply with the floodway safety criteria outlined within Melbourne Water's Land Development Manual.
- (j) Prior to the commencement of works, a separate application, direct to Melbourne Water, must be made for any new or modified storm water connection to Melbourne Water drains or watercourses. Prior to accepting an application, evidence must be provided demonstrating that Council considers that it is not feasible to connect to the local drainage system. Contact the Asset Services Team on 9679 6614 for Melbourne Water's connection requirements, including payment of appropriate fees.
- (k) All new lots must achieve freeboard in relation to the local overland flow paths to Council's satisfaction.
- (I) Local drainage must be to the satisfaction of Council.
- (m) Prior to certification, the Plan of Subdivision must be referred to Melbourne Water, in accordance with Section 8 of the Subdivision Act 1988.

54. South East Water conditions require that:

- (a) The owner of the subject land must enter into an agreement with South East Water for the provision of potable water supply and fulfil all requirements to its satisfaction.
- (b) The owner of the subject land must enter into an agreement with South East Water for the provision of recycled water supply and fulfil all requirements to its satisfaction.
- (c) The owner of the subject land must enter into an agreement with South East Water for the provision of sewerage and fulfil all requirements to its satisfaction.
- (d) Prior to Certification, the Plan of Subdivision must be referred to South East Water, in accordance with Section 8 of the Subdivision Act 1988.

55. AusNet Electricity Services Pty Ltd require that:

- (a) The Plan of Subdivision submitted for certification must be referred to AusNet Electricity Services Pty Ltd in accordance with Section 8 of the Subdivision Act 1988.
- (b) The applicant must:
 - (i) Enter in an agreement with AusNet Electricity Services Pty Ltd for supply of electricity to each lot on the endorsed plan.
 - (ii) Enter into an agreement with AusNet Electricity Services Pty Ltd for the rearrangement of the existing electricity supply system.
 - (iii) Enter into an agreement with AusNet Electricity Services Pty Ltd for rearrangement of the points of supply to any existing installations affected by any private electric power line which would cross a boundary created by the subdivision, or by such means as may be agreed by AusNet Electricity Services Pty Ltd.
 - (iv) Provide easements satisfactory to AusNet Electricity Services Pty Ltd for the purpose of "Power Line" in the favour of "AusNet Electricity Services Pty Ltd" pursuant to Section 88 of the *Electricity Industry Act* 2000, where easements have not been otherwise provided, for all existing AusNet Electricity Services Pty Ltd

Date issued: 27 April 2017

Page 18 of 29

Signature for the responsible authority



Permit No.

PlnA00048/16

Planning scheme

Casey Planning Scheme

Responsible authority

City of Casey

electric power lines and for any new power lines required to service the lots on the endorsed plan and/or abutting land.

- (v) Obtain for the use of AusNet Electricity Services Pty Ltd any other easement required to service the lots.
- (vi) Adjust the position of any existing AusNet Electricity Services Pty Ltd easement to accord with the position of the electricity line(s) as determined by survey.
- (vii) Set aside on the plan of subdivision Reserves for the use of AusNet Electricity Services Pty Ltd for electric substations.
- (viii) Provide survey plans for any electric substations required by AusNet Electricity Services Pty Ltd and for associated power lines and cables and executes leases for a period of 30 years, at a nominal rental with a right to extend the lease for a further 30 years. AusNet Electricity Services Pty Ltd requires that such leases are to be noted on the title by way of a caveat or a notification under Section 88 (2) of the *Transfer of Land Act* prior to the registration of the plan of subdivision.
- (ix) Provide to AusNet Electricity Services Pty Ltd a copy of the plan of subdivision submitted for certification that shows any amendments that have been required.
- (x) Agree to provide alternative electricity supply to lot owners and/or each lot until such time as permanent supply is available to the development by AusNet Electricity Services Pty Ltd. Individual generators must be provided at each supply point. The generator for temporary supply must be installed in such a manner as to comply with the *Electricity Safety Act* 1998.
- (xi) Ensure that all necessary auditing is completed to the satisfaction AusNet Electricity Services Pty Ltd to allow the new network assets to be safely connected to the distribution network.

56. APT Group require that:

- (a) Easements in favour of 'Australian Gas Networks (VIC) Pty Ltd' must be created on the plan to the satisfaction of APT.
- (b) The plan of subdivision submitted for certification must be referred to APT O&M Services Pty Ltd, in accordance with Section 8 of the *Subdivision Act* 1988.

57. Country Fire Authority (CFA) conditions require that:

Water Supply

- (a) Operable below ground hydrants meeting the requirements of Australian Standard 3952 Water supply – Spring hydrant valve for waterworks purposes, must be provided to the satisfaction of CFA.
- (b) The fire hydrants must be installed to the satisfaction of CFA and must be located within 120 metres of the furthest edge of every building envelope (or in the absence of the building envelope, the rear lots) and must be no more than 200m apart.
- (c) Three copies of water reticulation drawings must be provided to CFA for approval.
- (d) Fire hydrants must be clearly identified as specified in the Fire Services Guideline

Date issued: 27 April 2017

Page 19 of 29

Signature for the responsible authority



Permit No.

PlnA00048/16

Planning scheme

Casey Planning Scheme

Responsible authority

City of Casey

"Identification of Street Hydrants for Firefighting Purposes".

Roads

- (a) Roads must be constructed to a standard so that they are accessible in all weather conditions and capable of accommodating a vehicle of 15 tonnes for the trafficable road width.
- (b) The amount and location of parking facilities should not impede access of emergency vehicles (off-street parking is therefore encouraged where possible).

58. **VicRoads** require that:

- (a) Unless otherwise agreed in writing by the Roads Corporation (VicRoads), before the certification of the relevant Plan of Subdivision under the Subdivision Act 1988 by the Responsible Authority that creates the intersections outlined below, the following must be submitted to the satisfaction of VicRoads:
 - (i) Functional layout plans (interim) showing Intersection 50-03 and 53-04 as per the Thompsons Road Precinct Structure Plan;
 - (ii) Functional layout plans (ultimate) showing intersections 53-03 and 53-04 as per the Thompsons Road Precinct Structure Plan.
- (b) Before the relevant Plan of Subdivision that creates the VicRoads intersections and road widening as outlined below is submitted to the Responsible Authority for certification under the Subdivision Act 1988, the following amendments to the plans submitted with the application must be made:
 - (i) Land required for the interim intersections 53-03 and 53-04 to Thompsons Road under this permit;
 - (ii) Land required for the ultimate intersections 53-03 and 53-04 to Thompsons Road including flaring and ultimate grade separation arrangement for Thompson Road including flaring and ultimate grade separation arrangement for Thompsons Road including the Thompsons Road. Bells Road intersection;
 - (iii) Any land set aside as Road must be labelled "ROAD" on the plan of subdivision;
 - (iv) All land to be vested as road or reserve, for which the Roads Corporation is to be responsible, must be vested in the name of the "ROADS CORPORATION". (not VicRoads);
 - (v) Any land to be set aside as Reserve for which the Roads Corporation is to be the responsible must be labelled "RESERVE FOR USE OF THE ROADS CORPORATION" on the plan of subdivision.
- (c) Subsequent to VicRoads approval of the functional layout plans the permit applicant is to submit to VicRoads for approval a functional state Road Safety Audit (RSA) and public lighting plan. The RSA must be undertaken by an independent VicRoads VicRoads pre-qualified road safety auditor and be conducted in accordance with Austroads Road Safety Audit (Second Edition, 2002) requirements. Any identified issues must be addressed to VicRoads satisfaction.

Date issued: 27 April 2017 Page 20 of 29

oril 2017 Signature for the responsible authority

(3)

Permit No.

PInA00048/16

Planning scheme

Casey Planning Scheme

Responsible authority

City of Casey

- (d) Subsequent to the approval of the functional layout plans, functional stage RSA's and public lighting plans, and prior to the commencement of any roadworks on Thompsons Road required by VicRoads, the applicant shall prepare detailed engineering plans of the road works consistent with the approved functional layout to the satisfaction of VicRoads and the Responsible Authority.
- (e) Unless otherwise agreed in writing with VicRoads, prior to the issues of a Statement of Compliance for any stage of the subdivision, all roadworks associated with the intersection works along Thompsons Road must be constructed in accordance with the approved detailed design plans to the satisfaction of the Responsible Authority and VicRoads and at no cost to VicRoads;
- (f) No work must be commended in on, under or over the road reserve without having first obtained all necessary approvals under the Road Management Act 2004, the Road Safety Act 1986 and any other relevant acts or regulations created under those Acts.

59. Public Transport Victoria conditions require that:

- (a) Unless otherwise agreed in writing with Public Transport Victoria prior to the issue of a Statement of Compliance for any subdivision stage which contains or abuts a road identified as a potential bus route in the Clyde North Precinct Structure Plan a concrete hard stand bus stop must be constructed.
 - (i) On either side of the road, in locations nominated in writing by Public Transport Victoria;
 - (ii) Compliant with the Disability Discrimination Act Disability Standards for Accessible Public Transport 2002;
 - (iii) With direct and safe pedestrian access to a shared / pedestrian path;
 - (iv) At the full cost of the permit holder.

To the satisfaction of the Public Transport Victoria.

(b) Pursuant to Section 8 (a) of the Subdivision Act 1988 only Plans of Subdivision which contain a bus route identified within the Clyde North Precinct Structure Plan must be referred to Public Transport Victoria for Certification.


60. APA VTS Australia (Operations) Pty Limited conditions require:

- (a) Buildings, structures, roadway, pavement, pipeline, cable, fence or any other improvement on or under the land within the gas transmission pipeline easement must not be constructed without prior consent in writing from the pipeline licensee/operator (APA VTS). No structure or vegetation will be permitted on the easement that prohibits maintenance of line of sight along the pipeline easement.
- (b) Prior to the development commencing, landscape plans depicting any planned landscaping, including the planting of vegetation, species details, surface treatments, furniture, structures or improvements on or immediately abutting the gas transmission pipeline easement must be submitted to and approved by the Responsible Authority. A three metre minimum clearance between the pipeline and any vegetation with a mature

Date issued: 27 April 2017

Page 21 of 29

Signature for the responsible authority...



Permit No.

PlnA00048/16

Planning scheme

Casey Planning Scheme

Responsible authority

City of Casey

height greater than 0.5 metres must be maintained. The Responsible Authority will seek the view of the pipeline licensee / operator APA VTS in this matter.

- (c) Prior to the commencement of any works within the transmission gas pipeline easement, the proponent must enter a Third Party Works Authorisation with the pipeline licensee/operator (APA VTS). Works within the easement must comply with any conditions attached to a third party works approval.
- (d) Prior to the commencement of any works, including demolition, within the easement or on land within 50 metres of the transmission gas pipeline easement, a Construction Management Plan must be submitted to and approved by the Responsible Authority. The plan must:
 - (i) Prohibit the use of rippers or horizontal directional drills unless otherwise agreed by the operator of the gas transmission pipeline.
 - (ii) Avoid significant vibration, heavy loadings stored over the pipeline and Heavy vehicle / plant crossings of the pipeline within the easement.
 - (iii) Be endorsed by the operator of the gas transmission pipeline where the works are within or crossing the relevant gas transmission easement.
 - (iv) Include any other relevant matter to the satisfaction of the Responsible Authority.

The Responsible Authority must be satisfied that the gas transmission pipeline licensee (APA VTS) has reviewed and approved the Construction Management Plan. The construction management plan must be implemented to the satisfaction of the Responsible Authority. The Construction Management Plan may be amended to the satisfaction of the Responsible Authority.

Final Construction Plans

- 61. Before the responsibility for the future care and maintenance of the works is transferred to Council, the developer must provide to the Responsible Authority:
 - (a) Copies of the "as constructed" engineering roads and drainage drawings in the format of one A1 tracing per drawing.
 - (b) Survey enhanced "as constructed" digital data for all assets that will become the responsibility of Council, in accordance with the relevant current A-Spec specification. These Specifications and supporting information are available from www.dspec.com.au. Council's preferred format for the submission of the data is "MapInfo Native Format". A secondary format is "MapInfo MID/MIF". Grid Coordiates must be MGA Zone 55 (GDA 94).
 - (c) Sketches of the details of the permanent survey marks.

Title Office Plans

62. The applicant must within four (4) weeks of the registration of the plans at the Land Titles Office send to the Responsible Authority:

Date issued: 27 April 2017

Page 22 of 29

Signature for the responsible authority



Permit No.

PlnA00048/16

Planning scheme

Casey Planning Scheme

Responsible authority

City of Casey

- (a) A Certificate of Title for all land vested in the Responsible Authority on the plan of subdivision.
- (b) A clear A3-size photocopy of the Title Office approved Plan of Subdivision.

Aboriginal Cultural Heritage

63. The recommendations within approved Cultural Heritage Management Plan No. 13622 by Archaeology at Tardis as approved by the Aboriginal Affairs Victoria on 4 December 2015 or any subsequent approved Plan, must be undertaken, prior to and during the construction of the development hereby approved.

Flora and Fauna

64. The Salvage and Translocation Protocol for Melbourne's Growth Corridors (Melbourne Strategic Assessment) (Department of Environment and Primary Industries, 2013) must be implemented in the carrying out of development to the satisfaction of the Secretary to the Department of Environment and Primary Industries.

Roads and Traffic

- 65. Streets must be named to the satisfaction of the Responsible Authority prior to the certification of the relevant Plan of Subdivision.
- 66. The developer must provide the allocated street number on the kerb in front of each lot. The kerbside numbers must be 100mm white lettering on a black background located on the front of the kerb at the property frontage to the satisfaction of the Responsible Authority.
- 67. Unless otherwise agreed in writing by the Responsible Authority, access to each lot created must be provided via a sealed road.
- 68. Land required for road widening including right of way flaring for the ultimate design of any intersection within an existing or proposed local road must be transferred to or vested as 'road' in the Roads Corporation (in the case of land for arterial roads under the Road Management Act 2004) or in Casey City Council (in the case of other roads) at no cost to the acquiring agency unless funded by the Clyde North Development Contributions Plan or unless that land is included within a Public Acquisition Overlay in the scheme. For the purpose of this clause road widening includes the widening of the road reserve required to provide right of way flaring for the ultimate design of any intersection with an existing or proposed arterial road to the satisfaction of the Roads Corporation.

Temporary Turning Areas

- 69. Any temporary turning areas to the land must be constructed in accordance with engineering construction plans approved by the Responsible Authority and maintained to the satisfaction of the Responsible Authority.
- 70. If the temporary turning area is to be retained after the relevant Statement of Compliance is issued, a bond of sufficient value to cover all reinstatement works must be lodged with the Responsible Authority before the Statement of Compliance is issued.

Date issued: 27 April 2017

Page 23 of 29

Signature for the responsible authority.



PI ANNING PFRMIT

Permit No.

PInA00048/16

Planning scheme

Casey Planning Scheme

Responsible authority City of Casey

- 71. All works undertaken for a temporary turning area must be removed and all affected road pavement, concrete works, nature strips and other land must be reinstated to the satisfaction of the Responsible Authority when the turning area is no longer required.
- 72. A sign of at least 1 square metre in area must be displayed in a prominent position near the temporary turning area whilst the temporary turning areas are in operation advising that they are temporary turning areas only. The sign must be removed after the temporary turning areas are removed.
- 73. Sale of lots affected by the temporary turnaround areas must be delayed until the road is reinstated

Environment Management

- 74. The land must be filled and constructed in a manner that does not:
 - Cause an unreasonable amount of dust to be carried onto nearby land; and (a)
 - Adversely affect the drainage of adjacent land.
- 75. Appropriate sediment control measures must be undertaken during construction to ensure that the development site is adequately managed in such a way that no mud, dirt, sand, soil, clay or stones are washed into or allowed to enter the stormwater drainage system.
- 76. All works must be undertaken in a manner that minimises soil erosion and adhere to Construction Techniques for Sediment Pollution Control, EPA 1991, and any exposed areas of soil must be stabilised to prevent soil erosion, to the satisfaction of the Responsible Authority.
- 77. All construction activities associated with the subdivision must be managed by the owner/developer so as to limit any inconvenience to existing residents in the vicinity of the works to the satisfaction of the Responsible Authority. The matters to be considered include but are not limited to site access, times of operation, dust, vibration, stormwater runoff etc.
- 78. The works must be managed so that the amenity of the area is not detrimentally affected, through the:
 - (a) Transport of materials, goods or commodities to and from the land.
 - Appearance of any building, works or materials. (b)
 - Emission of noise, artificial light, vibration, smell, fumes, smoke, vapour, steam, soot, (c) ash, dust, waste water, waste products, grit or oil.
- 79. Any construction stockpiles, fill and machinery must be placed away from the areas supporting native vegetation and drainage lines to the satisfaction of the Responsible Authority.
- 80. All green waste generated from the clearing of land during the construction phase must be mulched or transported from the site as appropriate. Green waste must not be burnt on site.

Date issued: 27 April 2017

Page 24 of 29

Signature for the responsible authority ...



Permit No.

PlnA00048/16

Planning scheme

Casey Planning Scheme

Responsible authority

City of Casey

Stormwater

81. Storm water must not be discharged from the site other than by means of an underground pipe drain discharged to an approved outlet to the satisfaction of the Responsible Authority.

- 82. Polluted drainage must not be discharged beyond the boundaries of the lot from which it emanates, or into a watercourse or easement drain, but must be treated and/or absorbed on that lot to the satisfaction of the Responsible Authority.
- 83. The proponent must construct the outfall drainage providing a legal point of stormwater discharge to each allotment.
- 84. Before the development commences, drainage construction plans to the satisfaction of the Responsible Authority must be submitted to and approved by the Responsible Authority. The plans must be drawn to scale with dimensions and three copies must be provided.
- 85. If construction works commence prior to the completion of the outfall drainage, stormwater must be retarded on the site for up to a 1 in 100 year storm event. The discharge from the site must not exceed the predevelopment flow to the satisfaction of the Responsible Authority. The developer shall be responsible for the ongoing maintenance of any temporary works.
- 86. Outfall drainage must be established from the site to the legal point of discharge prior to the commencement of any construction work

Reticulated Services

- 87. Reticulated water supply, drainage, sewerage facilities and underground electricity, gas and telecommunication services including fibre optic cable conduits must be provided to each lot shown on the endorsed plan.
- 88. Any fibre optic conduits and associated infrastructure must be protected from damage to the satisfaction of the Responsible Authority.
- 89. Unless otherwise agreed by the Responsible Authority, ownership of any fibre optic conduits must vest in Council.
- 90. Where a conduit crosses private land, an easement may be required in favour of the relevant authority.
- 91. Subject to South East Water agreeing to do so, the developer must enter into an agreement with South East Water requiring the subdivision to be reticulated with a dual pipe recycled water system to provide for the supply of recycled water from a suitable source or scheme to all lots and open space reserves within the subdivision.
- 92. Irrespective of whether the relevant water authority has entered into an agreement as contemplated, connection points for the third pipe are to be provided by the developer/landowner to all public open space at no cost to the relevant water authority or Council to facilitate irrigation of public open space using recycled water if it is to become available.

Date issued: 27 April 2017

Page 25 of 29

Signature for the responsible authority



PI ANNING **PFRMIT**

Permit No.

PlnA00048/16

Planning scheme

Casey Planning Scheme

Responsible authority City of Casey

93. All existing above ground electricity powerlines less than 66kv voltage on the land must be removed and replaced underground before the issue of any Statement of Compliance or the final Statement of Compliance if the land is to be developed in stages.

The design of electricity and other related infrastructure must provide for alternative electricity transmission through the new development so as to render any existing above ground assets less than 66kv voltage along existing roads on the same side of the road as the development redundant. All existing above ground electricity cables of less than 66kv voltage must be placed underground as part of the upgrade of existing roads at the cost of the developer unless funded by the Clyde Development Contributions Plan, all to the satisfaction of the Responsible Authority and relevant authority.

Public Open Space & Reserves

- 95. Land required for public open space as a local or district park, as set out in the Clyde North Precinct Structure Plan or the Clyde North Precinct Structure Plan Development Contributions Plan, must be transferred to or vested in Council at no cost to Council unless the land is funded by the Clyde North Precinct Structure Plan Development Contributions Plan.
- 96. Where a tree reserve is required to be created, the tree reserve must be shown as vesting in Casey City Council by a registered plan of subdivision at no cost to Council.
- 97. The developer must construct and paint or suitably finish all fences along the common boundary between any tree/plantation reserves and the abutting lots to the requirements and satisfaction of the Responsible Authority.
- 98. The landscaping constructed in accordance with the endorsed approved landscape construction plans must be maintained to the satisfaction of the Responsible Authority, for a period of 24 months, (or other period as approved in writing by the Responsible Authority), following the granting of Practical Completion of landscape construction works.

Substation / Kiosk Sites

99. Utility service substation/kiosk sites must not be located on any land identified as public open space or to be used for any Municipal purpose unless otherwise agreed by the Responsible Authority.

Permit expiry

100. This permit will expire if:

- The subdivision is not started within two (2) years of the date of this permit; or,
- The subdivision is not completed within five (5) years from the date of starting.

Where the subdivision is to be developed in stages, the time specified for the commencement of the first stage is two years from the date of the permit. The time specified for the commencement of any subsequent stage is ten years from the date of this permit and the time specified for the completion of each stage is five years from the date of its commencement.

Date issued: 27 April 2017

Page 26 of 29

Signature for the responsible authority ...



Permit No.

PInA00048/16

Planning scheme

Casey Planning Scheme

Responsible authority

City of Casey

The Responsible Authority may extend the periods referred to if a request is made in writing before the permit expires or within six months afterwards.

NOTES:

Council:

- o That portion of Soldiers Road which is to remain open to traffic is required to be renamed.
- Soldiers Road is required to be closed to traffic as illustrated on the endorsed subdivision master plan. The developer is required to initiate Road Closures processes at the appropriate time with Council Officers.
- o The Site EMP Kit is available on the City of Casey's website, www.casey.vic.gov.au
- The starting of a subdivision is regarded by Section 68(3A) of the Planning and Environment Act 1987 as the certification of a plan under Section 6 of the Subdivision Act 1988.
 Completion is regarded as registration of the subdivision.
- For further information with regard to the Telecommunications Conditions above, please refer to Advisory Note 49 – Telecommunications Services & Facilities in Subdivisions available from DEPI.
- For a copy of the allocated street numbers please contact Council's Subdivision Property Officer or download the numbering plan from SPEAR. The ongoing maintenance of the number will remain the obligation of the property owner.

South East Water

- The owner of the subject land is required to obtain a 'Notice of Agreement' from South East Water. All requirements must be fulfilled to its satisfaction prior to South East Water consenting to the issue of a Statement of Compliance.
- The following South East Water agreement options are available:
 - 1) Application to enter into a Development Deed-Works If South East Water reticulated sewer/water/recycled water (as applicable) is required to be extended to service lots within the development.
 - 2) Application for Notice of Agreement Subdivision-Non Works If South East Water reticulated sewer/water/recycled water (as applicable) is available to the development and the owner only required Statement of Compliance to release the titles (i.e. subdivision prior to building).
 - 3) Plumbing Industrial, Commercial, Units & Private Water application If South East Water reticulated sewer/water/recycled water (as applicable) is available to the development and the owner wishes to commence construction of the buildings (i.e. building prior to the subdivision).

To obtain a copy of the appropriate application form required please go to our website: www.southeastwater.com.au (Property Tab / Land Development).

Melbourne Water

 If further information is required in relation to Melbourne Water's permit conditions shown above, please contact Melbourne Water on telephone 9679 7517, quoting Melbourne Water's reference 268443.

Date issued: 27 April 2017

Page 27 of 29

Signature for the responsible authority.



Permit No.

PlnA00048/16

Planning scheme

Casey Planning Scheme

Responsible authority

City of Casey

VicRoads

The preparation of detailed engineering design and the construction and completion of all work must be undertaken in a manner consistent with current VicRoads policy, procedures and standard and at no cost to VicRoads. In order to meet VicRoads requirements for these tasks the applicant will be required to comply with the requirements documented as "Standard Requirements - Externally Funded Projects" and any other requirements considered necessary depending on the nature of work.

APA Group

o APA VTS (formally Gasnet) has gas transmission pipelines within the vicinity related to this referral and may have conditions they wish to apply.

· AusNet Electricity Services Pty Ltd:

- It is recommended that, at an early date the applicant commences negotiations with AusNet Electricity Services Pty Ltd for a supply of electricity in order that supply arrangements can be worked out in detail, so prescribed information can be issued without delay (the release to the municipality enabling a Statement of Compliance with the conditions be issued).
- Arrangements for the supply will be subject to obtaining the agreement of other Authorities and any landowners affected by routes of the electric power lines required to supply the lots and for any tree clearing.
- o Prospective purchasers of lots on this plan should contact this office to determine the availability of a supply of electricity. Financial contributions may be required.

APA VTS Australia (Operations) Pty Limited:

- If you are planning on undertaking any physical works on property containing or proximate to a pipeline, or are seeking details on the physical location of a pipeline, please contact Dial Before you Dig on 1100, or APA directly on APAprotection@apa.com.au
- An early works agreement from APA is required for any assessments/approvals that require greater than 3 days assessment or supervision. Lead in times for agreements can be up to 12 weeks. Please contact APA at APAprotection@apa.com.au or 1800 103 452 to discuss this issue.
- Any improvements within the transmission gas pipeline easement undertaken by third parties is at the risk of the proponent who will remain liable. APA will not be liable for any costs associated with the maintenance or reinstatement of any vegetation and/or infrastructure constructed on the easement.

Operation of Commonwealth Law:

On 5 September 2013 an approval under the Environment Protection and Biodiversity Conservation Act 1999 (EPBC Act) was issued by the Commonwealth Minister for Environment, Heritage and Water. The approval applies to all actions associated with urban development in growth corridors in the expanded Melbourne 2010 Urban Growth Boundary as described in page 4 in the Biodiversity Conservation Strategy for Melbourne's Growth Corridors (Department of Environment and Primary Industries, 2013). The Commonwealth approval has effect until 31 December 2060. The approval is subject to conditions specified at

Date issued: 27 April 2017 Page 28 of 29 Signature for the responsible authority ...



Permit No.

PlnA00048/16

Planning scheme

Casey Planning Scheme

Responsible authority

City of Casey

Annexure 1 of the approval.

 Provided the conditions of the EPBC Act approval are satisfied individual assessment and approval under the EPBC Act is not required.

CAN THE RESPONSIBLE AUTHORITY AMEND THIS PERMIT?

The responsible authority may amend this permit under Division 1A of Part 4 of the **Planning and Environment Act 1987**.

Applicant's Name & Address:

Frasers Property Australia (Residential)

C/- Reeds Consulting Pty Ltd

GPO Box 2240

MELBOURNE VIC 3001

Date issued: 27 April 2017

Page 29 of 29

Signature for the responsible authority



IMPORTANT INFORMATION ABOUT THIS PERMIT

WHAT HAS BEEN DECIDED?

The responsible authority has issued a permit.

(NOTE: This Is not a permit granted under Division 5 or 6 of Part 4 of the Planning and Environment Act 1987.)

The responsible authority may amend this permit under Division 1A of Part 4 of the **Planning and Environment Act** 1987.

WHEN DOES A PERMIT BEGIN?

A Permit operates:

- from the date specified in the permit, or
- if no date is specified, from:
 - (i) the date of the decision of the Victorian Civil and Administrative Tribunal, if the permit was issued at the direction of the Tribunal, or
 - (ii) the date on which it was issued in any other case.

WHEN DOES A PERMIT EXPIRE?

- A permit for the development of land expires if:-
 - the development or at any stage of it does not start within the time specified in the permit; or
 - the development requires the certification of a plan of subdivision or consolidation under the **Subdivisions Act**1988 and the plan is not certified within two years of the issue of the permit, unless the permit contains a different provision; or
 - the development or any stage is not completed within the time specified in the permit, or, if no time is specified, within two years after the issue of the permit or in the case of a subdivision or consolidation within 5 years of the certification of the plan of subdivision or consolidation under the **Subdivision Act 1988**.
- 2. A permit for the use of land expires if:-
 - the use does not start within the time specified in the permit, or if no time is specified, within two years after the issue of the permit; or
 - the use is discontinued for a period of two years.
- 3. A permit for the development and use of land expires if:-
 - the development or any stage of it does not start within the time specified in the permit; or
 - the development or any stage of it is not completed within the time specified in the permit, or if no time is specified, within two years after the issue of the permit; or
 - the use does not start within the time specified in the permit, or if no time is specified, within two years after the completion of the development; or
 - the use is discontinued for a period of two years.
- 4. If a permit for the use of land or the development and use of land or relating to any of the circumstances mentioned in Section 6A(2) of the **Planning and Environment Act 1987**, or to any combination of use, development or any of those circumstances requires the certification of a plan under the **Subdivision Act 1988**, unless the permit contains a different provision:-
 - the use or development of any stage is to be taken to have started when the plan is certified; and
 - the permit expires if the plan is not certified within two years of the issue of the permit.
- 5. The expiry of a permit does not affect the validity of anything done under that permit before the expiry.

WHAT ABOUT REVIEWS?

- The person who applied for the permit may apply for a review of any condition in the permit unless it was granted at the direction of the Victorian Civil and Administrative Tribunal, in which case no right of review exists.
- An application for review must be lodged within 60 days after the permit was issued, unless a Notice of Decision to Grant a Permit has been issued previously, in which case the application for review must be lodged within 60 days after the giving of that notice.
- An application for review is lodged with the Victorian Civil and Administrative Tribunal.
- An application for review must be made on the relevant form which can be obtained from the Victorian Civil and Administrative Tribunal, and be accompanied by the applicable fee.
- An application for review must state the grounds upon which it is based.
- A copy of an application for review must also be served on the responsible authority.
- Details about applications for review and fees payable can be obtained from the Victorian Civil and Administrative Tribunal.

03 9705 5200

NRS: 133 677 (for the deaf, hearing or speech impaired) TIS: 131 450 (Translating

and Interpreting Service)

caseycc@casey.vic.gov.au PO Box 1000 Narre Warren VIC 3805

ABN: 43 320 295 742

Customer Service Centres

Narre Warren Bunjil Place, Patrick Northeast Drive

Cranbourne Cranbourne Park Shopping Centre



04 March 2019

Frontlink Pty Ltd C/- Reeds Consulting Pty Ltd **GPO Box 2240** MELBOURNE VIC 3001

Dear Sir/Madam

Permit No.: PlnA00048/16

Address: Unit 1/1275 Pound Road CLYDE NORTH VIC 3978

Unit 2/1275 Pound Road CLYDE NORTH VIC 3978

Lot 1 TP 392956D

Permit Allows: Multi-Lot Subdivision in stages (up to 1000 lots)

> Construction and Carry Out Works Including Roadworks within an Urban Floodway Zone and Land Subject to Inundation

Overlav:

· Creation of Restrictions; and,

Creation of Access to a Road in a Road Zone Category 1.

I refer to your letter requesting an extension of the time limit on the above Planning Permit.

That the Responsible Authority extends the time by one (1) year and the subdivision authorised by the above permit must now be:

- Started by 27 April 2020; and
- Completed within five years from the date of certification of the plan of subdivision.

N.B. the starting of the subdivision is regarded by Section 68(3A) of the *Planning and* Environment Act 1987 as the certification of the plan under Section 6 of the Subdivision Act 1988. Completion is regarded as registration of the subdivision.

A copy of the planning permit is attached for your attention.

Please check your permit to ensure all applicable requirements/conditions have been met prior to the commencement of the development and/or building permit issued.

Drainage plans can be submitted via Council's website portal http://www.casey.vic.gov.au/building-planning/planning-permits/lodge-engineeringplans

All other plans can be submitted to casey.cvic.gov.au for the attention of the Statutory Planning department.

Please be aware that recent changes to the *Planning & Environment Act* 1987 have removed any appeal rights to the Victorian Civil & Administrative Tribunal where Council refuses to extend a permit that is received outside of the timeframes stipulated in section 69 of the Act. It is your responsibility to ensure that any future extension requests are received within these timeframes. Should your extension request be received outside of these timeframes, your request will be refused and you will be required to lodge a new planning permit application which will be assessed afresh against the City of Casey Planning Scheme, if you wish to proceed with your project.

Please contact **Nick Felstead** of Council's Planning Department on telephone 03 9709 9459 if you have any queries.

Yours faithfully

Nick Felstead

Nick Felstead Statutory Planning

f facebook.com/CityOfCasey



Planning Certificate

PROPER

PROPERTY DETAILS

Property Address: 1275S POUND ROAD CLYDE NORTH VIC 3978

Title Particulars: Vol 12448 Fol 793

Vendor: N/A
Purchaser: N/A

Certificate No: 118931460

 Date:
 08/06/2023

 Matter Ref:
 307372-00370

 Client:
 Russell Kennedy



MUNICIPALITY

CASEY



PLANNING SCHEME

CASEY PLANNING SCHEME



RESPONSIBLE AUTHORITY FOR ADMINISTERING AND ENFORCING THE SCHEME

CASEY CITY COUNCIL / THE MINISTER FOR PLANNING



ZONES

URBAN GROWTH ZONE - SCHEDULE 3



ABUTTAL TO A TRANSPORT ZONE / PUBLIC ACQUISITION OVERLAY FOR A PROPOSED ROAD OR ROAD WIDENING

NOT APPLICABLE



APPLICABLE OVERLAYS

DEVELOPMENT CONTRIBUTIONS PLAN OVERLAY - SCHEDULE 13

PART LAND SUBJECT TO INUNDATION OVERLAY

Dye & Durham Property Pty Ltd ACN 089 586 872. All rights reserved. Dye & Durham and the Dye & Durham logo are the property of Dye & Durham Limited.







PROPOSED PLANNING SCHEME AMENDMENTS

NOT APPLICABLE



ADDITIONAL INFORMATION

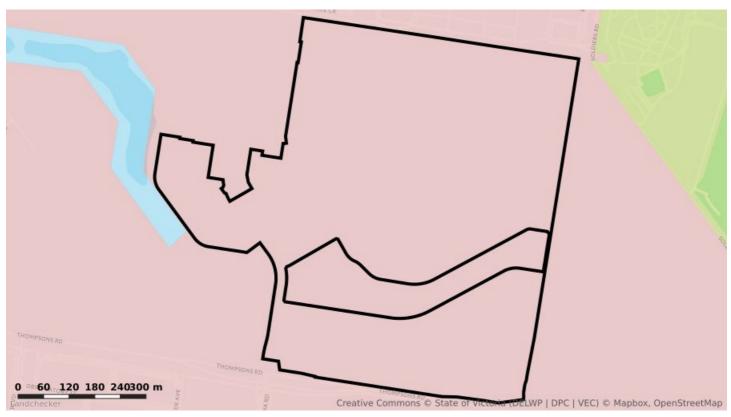
STATE-WIDE PROVISIONS IF AN APARTMENT DEVELOPMENT - SEE PLANNING SCHEME CLAUSE 55.07 AND CLAUSE 58

THIS LAND MAY BE SUBJECT TO A GROWTH AREAS INFRASTRUCTURE CONTRIBUTION. FURTHER INFORMATION CAN BE OBTAINED BY VISITING THE FOLLOWING SITES: https://vpa.vic.gov.au/greenfield/growth-area-infrastructure-contribution-gaic/ and https://www.planning.vic.gov.au/policy-and-strategy/planning-for-melbourne/melbournes-strategic-planning-history/melbourne-2030-a-planning-update-melbourne-@-5-million

Dye & Durham Property Pty Ltd ACN 089 586 872. All rights reserved. Dye & Durham and the Dye & Durham logo are the property of Dye & Durham Limited.







ZONING

- SUZ3 SPECIAL USE ZONE SCHEDULE 3
- UFZ URBAN FLOODWAY ZONE
- UGZ3 URBAN GROWTH ZONE SCHEDULE 3
- UGZ6 URBAN GROWTH ZONE SCHEDULE 6

This map extract is sourced from data maintained by the State of Victoria and is provided for information purposes only. No representation is made as to the accuracy of the content, and Dye & Durham Property Pty Ltd does not accept any liability to any person for the information provided.

 $Dye \& Durham \ Property \ Pty \ Ltd \ ACN \ 089 \ 586 \ 872. \ All \ rights \ reserved. \ Dye \& \ Durham \ and \ the \ Dye \& \ Durham \ logo \ are \ the \ property \ of \ Dye \& \ Durham \ Limited.$



Planning Certificate

PRO

PROPERTY DETAILS

Property Address: 630S BELLS ROAD CLYDE NORTH VIC 3978

Title Particulars: Vol 12393 Fol 974

Vendor: N/A
Purchaser: N/A

Certificate No: 119071917

 Date:
 16/06/2023

 Matter Ref:
 307372-00370

 Client:
 Russell Kennedy



MUNICIPALITY

CASEY



PLANNING SCHEME

CASEY PLANNING SCHEME



RESPONSIBLE AUTHORITY FOR ADMINISTERING AND ENFORCING THE SCHEME

CASEY CITY COUNCIL



ZONES

URBAN GROWTH ZONE - SCHEDULE 3



ABUTTAL TO A TRANSPORT ZONE / PUBLIC ACQUISITION OVERLAY FOR A PROPOSED ROAD OR ROAD WIDENING

NOT APPLICABLE



APPLICABLE OVERLAYS

DEVELOPMENT CONTRIBUTIONS PLAN OVERLAY - SCHEDULE 13

Dye & Durham Property Pty Ltd ACN 089 586 872. All rights reserved. Dye & Durham and the Dye & Durham logo are the property of Dye & Durham Limited.







PROPOSED PLANNING SCHEME AMENDMENTS

NOT APPLICABLE



ADDITIONAL INFORMATION

STATE-WIDE PROVISIONS IF AN APARTMENT DEVELOPMENT - SEE PLANNING SCHEME CLAUSE 55.07 AND CLAUSE 58

THIS LAND MAY BE SUBJECT TO A GROWTH AREAS INFRASTRUCTURE CONTRIBUTION. FURTHER INFORMATION CAN BE OBTAINED BY VISITING THE FOLLOWING SITES: https://vpa.vic.gov.au/greenfield/growth-area-infrastructure-contribution-gaic/ and https://www.planning.vic.gov.au/policy-and-strategy/planning-for-melbourne/melbournes-strategic-planning-history/melbourne-2030-a-planning-update-melbourne-@-5-million

Dye & Durham Property Pty Ltd ACN 089 586 872. All rights reserved. Dye & Durham and the Dye & Durham logo are the property of Dye & Durham Limited.







ZONING

- SUZ3 SPECIAL USE ZONE SCHEDULE 3
- UGZ3 URBAN GROWTH ZONE SCHEDULE 3
- UGZ6 URBAN GROWTH ZONE SCHEDULE 6

This map extract is sourced from data maintained by the State of Victoria and is provided for information purposes only. No representation is made as to the accuracy of the content, and Dye & Durham Property Pty Ltd does not accept any liability to any person for the information provided.

 $Dye \& Durham \ Property \ Pty \ Ltd \ ACN \ 089 \ 586 \ 872. \ All \ rights \ reserved. \ Dye \& \ Durham \ and \ the \ Dye \& \ Durham \ logo \ are \ the \ property \ of \ Dye \& \ Durham \ Limited.$



Planning Certificate

命

PROPERTY DETAILS

Property Address: 2001S THOMPSONS ROAD CLYDE NORTH VIC 3978

Title Particulars: Vol 12393 Fol 975

Vendor: N/A
Purchaser: N/A

Certificate No: 119072048

 Date:
 16/06/2023

 Matter Ref:
 307372-00370

 Client:
 Russell Kennedy



MUNICIPALITY

CASEY



PLANNING SCHEME

CASEY PLANNING SCHEME



RESPONSIBLE AUTHORITY FOR ADMINISTERING AND ENFORCING THE SCHEME

CASEY CITY COUNCIL



ZONES

URBAN GROWTH ZONE - SCHEDULE 3



ABUTTAL TO A TRANSPORT ZONE / PUBLIC ACQUISITION OVERLAY FOR A PROPOSED ROAD OR ROAD WIDENING

NOT APPLICABLE



APPLICABLE OVERLAYS

DEVELOPMENT CONTRIBUTIONS PLAN OVERLAY - SCHEDULE 13

Dye & Durham Property Pty Ltd ACN 089 586 872. All rights reserved. Dye & Durham and the Dye & Durham logo are the property of Dye & Durham Limited.





PROPOSED PLANNING SCHEME AMENDMENTS

NOT APPLICABLE



ADDITIONAL INFORMATION

STATE-WIDE PROVISIONS IF AN APARTMENT DEVELOPMENT - SEE PLANNING SCHEME CLAUSE 55.07 AND CLAUSE 58


THIS LAND MAY BE SUBJECT TO A GROWTH AREAS INFRASTRUCTURE CONTRIBUTION. FURTHER INFORMATION CAN BE OBTAINED BY VISITING THE FOLLOWING SITES: https://vpa.vic.gov.au/greenfield/growth-area-infrastructure-contribution-gaic/ and https://www.planning.vic.gov.au/policy-and-strategy/planning-for-melbourne/melbournes-strategic-planning-history/melbourne-2030-a-planning-update-melbourne-@-5-million

Dye & Durham Property Pty Ltd ACN 089 586 872. All rights reserved. Dye & Durham and the Dye & Durham logo are the property of Dye & Durham Limited.





PLANNING ZONES MAP



ZONING

- UGZ3 URBAN GROWTH ZONE SCHEDULE 3
- UGZ6 URBAN GROWTH ZONE SCHEDULE 6

This map extract is sourced from data maintained by the State of Victoria and is provided for information purposes only. No representation is made as to the accuracy of the content, and Dye & Durham Property Pty Ltd does not accept any liability to any person for the information provided.

 $Dye \& Durham \ Property \ Pty \ Ltd \ ACN \ 089 \ 586 \ 872. \ All \ rights \ reserved. \ Dye \& \ Durham \ and \ the \ Dye \& \ Durham \ logo \ are \ the \ property \ of \ Dye \& \ Durham \ Limited.$

03 9705 5200

NRS: 133 677 (for the deaf, hearing or speech impaired)

TIS: 131 450 (Translating and Interpreting Service)


caseycc@casey.vic.gov.au PO Box 1000 Narre Warren VIC 3805

ABN: 43 320 295 742

Customer Service Centres

Narre Warren Bunjil Place, Patrick Northeast Drive

Cranbourne
Cranbourne Park Shopping Centre



LAND INFORMATION CERTIFICATE

SECTION 229 LOCAL GOVERNMENT ACT 1989

Certificate Number: wCerR/C046979 Issue Date: 09 June 2023

Your Reference: 307372-00370

Dye & Durham - Rates Web Certificates

L 3 550 Bourke St

MELBOURNE VIC 3000

Property Number:	170755
Property Address:	1275S Pound Road CLYDE NORTH VIC 3978
Property Description:	Lot G PS 812433Q
Land Area:	522700 sqm

Valuation Date	15/02/2023	Effective Date	01/03/2023
Site Value	\$114,450,000		
Capital Improved Value	\$114,450,000		
Net Annual Value	\$5,722,500		

This certificate provides information regarding valuation, rates, charges, other moneys owing and any orders and notices made under the **Local Government Act 1989**, or under a local law of the Council and specified flood level by the Council (if any). This certificate is not required to include information regarding planning, building, health, land fill, land slip, flooding information or service easements. Information regarding these matters may be available from Council or the relevant authority. A fee may be charged for such information.

Details for financial year ending 30th June 2023

Rate Category		
Current Year`s General Rates	82,770.39	
Reapportioned Rates/Receipts	97,037.57	
Current Year's Fire Service Levy	4,444.65	
Current Rates Year's Charges - SUB TOTAL		184,252.61
Current Rates Year Adjust\Payments - SUB TOTAL		0.00
Scheme Charges		
Scheme Charges - TOTAL		0.00
TOTAL BALANCE OUTSTANDING		\$184,252.61

PLEASE NOTE: In accordance with section 175(1) of the Local Government Act 1989, the purchaser must pay all overdue rates and charges at the time that person becomes the owner of the land. All other amounts must be paid by their due dates to avoid penalty interest at 10.00% p.a. Full rate payments are due by 15/02/2023.

03 9705 5200

NRS: 133 677 (for the deaf, hearing or speech impaired)

TIS: 131 450 (Translating and Interpreting Service)

caseycc@casey.vic.gov.au PO Box 1000 Narre Warren VIC 3805

ABN: 43 320 295 742

Customer Service Centres

Narre Warren Bunjil Place, Patrick Northeast <u>Drive</u>

Cranbourne
Cranbourne Park Shopping Centre



PLEASE NOTE: Council will only give verbal updates to the applicant within 60 days of this certificate and it should be noted that Council will only be held responsible for information given in writing, i.e. a new certificate, and not information provided or confirmed verbally. For further information contact Council's Rate Department.

PLEASE NOTE: If property is assessed as a Part Lot (PT) - multiple notices may be required, contact council for further information.

Should you have any queries regarding this Certificate, please contact City of Casey and quote reference **wCerR/C046979**.

Trevor Riches

Team Leader Rates and Valuations

PLEASE NOTE:

Interest continues to accrue at 10.0% on any overdue balances until paid in full.

This account has been nominated for quarterly instalment payments. To avoid interest, payments for instalments are payable on or before due date.

This property has been assessed as vacant land. Any improvements made to the property, may be subject to supplementary rate and valuation.

Electronic Payments



Biller Code: **8995** Ref: 01707557

Telephone & Internet Banking - BPAY®
Contact your bank or financial institution to make this payment from your cheque, savings, debit, credit card or transaction account.
More info: www.bpay.com.au

03 9705 5200

NRS: 133 677 (for the deaf, hearing or speech impaired)

TIS: 131 450 (Translating and Interpreting Service)


caseycc@casey.vic.gov.au PO Box 1000 Narre Warren VIC 3805

ABN: 43 320 295 742

Customer Service Centres

Narre Warren Bunjil Place, Patrick Northeast Drive

Cranbourne Cranbourne Park Shopping Centre



LAND INFORMATION CERTIFICATE

SECTION 229 LOCAL GOVERNMENT ACT 1989

Certificate Number: wCerR/C047216 Issue Date: 19 June 2023

Your Reference: 307372-00370

Dye & Durham - Rates Web Certificates

L 3 550 Bourke St

MELBOURNE VIC 3000

Property Number:	174300
Property Address:	630S Bells Road CLYDE NORTH VIC 3978
Property Description:	Lot B PS 809748G
Land Area:	130200 sqm

Valuation Date	14/09/2022	Effective Date	01/10/2022
Site Value	\$35,300,000		
Capital Improved Value	\$35,300,000		
Net Annual Value	\$1,765,000		

This certificate provides information regarding valuation, rates, charges, other moneys owing and any orders and notices made under the Local Government Act 1989, or under a local law of the Council and specified flood level by the Council (if any). This certificate is not required to include information regarding planning, building, health, land fill, land slip, flooding information or service easements. Information regarding these matters may be available from Council or the relevant authority. A fee may be charged for such information.

Details for financial year ending 30th June 2023

Rate Category		
Current Year`s General Rates	57,126.38	
Reapportioned Rates/Receipts	2,260.25	
Current Year`s Fire Service Levy	1,542.24	
Current Rates Year's Charges - SUB TOTAL		60,928.87
Interest	496.32	
Current Rates Year Adjust\Payments - SUB TOTAL		496.32
Scheme Charges		
Scheme Charges - TOTAL		0.00
TOTAL BALANCE OUTSTANDING		\$61,425.19

PLEASE NOTE: In accordance with section 175(1) of the Local Government Act 1989, the purchaser must pay all overdue rates and charges at the time that person becomes the owner of the land. All other amounts must be paid by their due dates to avoid penalty interest at 10.00% p.a. Full rate payments are due by 15/02/2023.

Page 1 of 2

03 9705 5200

NRS: 133 677 (for the deaf, hearing or speech impaired)

TIS: 131 450 (Translating and Interpreting Service)

casey.cc@casey.vic.gov.au PO Box 1000 Narre Warren VIC 3805

ABN: 43 320 295 742

Customer Service Centres

Narre Warren Bunjil Place, Patrick Northeast Drive

Cranbourne
Cranbourne Park Shopping Centre



PLEASE NOTE: Council will only give verbal updates to the applicant within 60 days of this certificate and it should be noted that Council will only be held responsible for information given in writing, i.e. a new certificate, and not information provided or confirmed verbally. For further information contact Council's Rate Department.

PLEASE NOTE: If property is assessed as a Part Lot (PT) - multiple notices may be required, contact council for further information.

Should you have any queries regarding this Certificate, please contact City of Casey and quote reference **wCerR/C047216**.

Trevor Riches

Team Leader Rates and Valuations

PLEASE NOTE:

Interest continues to accrue at 10.0% on any overdue balances until paid in full.

This account has been nominated for quarterly instalment payments. To avoid interest, payments for instalments are payable on or before due date.

This property has been assessed as vacant land. Any improvements made to the property, may be subject to supplementary rate and valuation.

Electronic Payments



Biller Code: **8995** Ref: 01743008

Telephone & Internet Banking - BPAY® Contact your bank or financial institution to make this payment from your cheque, savings, debit, credit card or transaction account. More info: www.bpay.com.au

03 9705 5200

NRS: 133 677 (for the deaf, hearing or speech impaired)

TIS: 131 450 (Translating and Interpreting Service)

caseycc@casey.vic.gov.au PO Box 1000 Narre Warren VIC 3805

ABN: 43 320 295 742

Customer Service Centres

Narre Warren Bunjil Place, Patrick Northeast Drive

Cranbourne Cranbourne Park Shopping Centre



LAND INFORMATION CERTIFICATE

SECTION 229 LOCAL GOVERNMENT ACT 1989

Certificate Number: wCerR/C047217 Issue Date: 19 June 2023

Your Reference: 307372-00370

Dye & Durham - Rates Web Certificates

L 3 550 Bourke St

MELBOURNE VIC 3000

Property Number:	174301
Property Address:	2001S Thompsons Road CLYDE NORTH VIC 3978
Property Description:	Lot C PS 809748G
Land Area:	13990 sqm

Valuation Date	14/09/2022	Effective Date	01/10/2022
Site Value	\$925,000		
Capital Improved Value	\$925,000		
Net Annual Value	\$46,250		

This certificate provides information regarding valuation, rates, charges, other moneys owing and any orders and notices made under the Local Government Act 1989, or under a local law of the Council and specified flood level by the Council (if any). This certificate is not required to include information regarding planning, building, health, land fill, land slip, flooding information or service easements. Information regarding these matters may be available from Council or the relevant authority. A fee may be charged for such information.

Details for financial year ending 30th June 2023

Rate Category		
Current Year`s General Rates	1,496.94	
Reapportioned Rates/Receipts	59.23	
Current Year's Fire Service Levy	220.32	
Current Rates Year's Charges - SUB TOTAL		1,776.49
Payments received	-1,776.49	
Current Rates Year Adjust\Payments - SUB TOTAL		-1,776.49
Scheme Charges		
Scheme Charges - TOTAL		0.00
TOTAL BALANCE OUTSTANDING		\$0.00

PLEASE NOTE: In accordance with section 175(1) of the Local Government Act 1989, the purchaser must pay all overdue rates and charges at the time that person becomes the owner of the land. All other amounts must be paid by their due dates to avoid penalty interest at 10.00% p.a. Full rate payments are due by 15/02/2023.

Page 1 of 2

03 9705 5200

NRS: 133 677 (for the deaf, hearing or speech impaired)

TIS: 131 450 (Translating and Interpreting Service)

caseycc@casey.vic.gov.au PO Box 1000 Narre Warren VIC 3805

ABN: 43 320 295 742

Customer Service Centres

Narre Warren Bunjil Place, Patrick Northeast Drive

Cranbourne Cranbourne Park Shopping Centre



PLEASE NOTE: Council will only give verbal updates to the applicant within 60 days of this certificate and it should be noted that Council will only be held responsible for information given in writing, i.e. a new certificate, and not information provided or confirmed verbally. For further information contact Council's Rate Department.

PLEASE NOTE: If property is assessed as a Part Lot (PT) - multiple notices may be required, contact council for further information.

Should you have any queries regarding this Certificate, please contact City of Casey and quote reference wCerR/C047217.

Trevor Riches

Team Leader Rates and Valuations

PLEASE NOTE:

Interest continues to accrue at 10.0% on any overdue balances until paid in full.

This property has been assessed as vacant land. Any improvements made to the property, may be subject to supplementary rate and valuation.

Electronic Payments



Biller Code: 8995 Ref: 01743016

Telephone & Internet Banking - BPAY® Contact your bank or financial institution to make this payment from your cheque, savings, debit, credit card or transaction account. More info: www.bpay.com.au



INFORMATION STATEMENT

STATEMENT UNDER SECTION 158, WATER ACT 1989

Dye and Durham Property Pty Ltd E-mail: property.certificates@dyedurham.com

Statement for property: LOT G 1275S POUND ROAD CLYDE NORTH 3978 G PS 812433

REFERENCE NO.

530//14329/00163

YOUR REFERENCE

79815907:118931464

DATE OF ISSUE

13 JUNE 2023

CASE NUMBER

44255192

1. Statement of Fees Imposed

The property is classified as a serviced property with respect to charges which as listed below in the Statement of Fees.

(a) By Other Authorities

(b) By South East Water

TOTAL UNPAID BALANCE

\$0.00

- Financial Updates (free service) are only available online please go to (type / copy the complete address shown below): https://secureapp.southeastwater.com.au/PropertyConnect/#/order/info/update
- * Please Note: if usage charges appear above, the amount shown includes one or more of the following:

Water Usage, Recycled Water Usage, Sewage Disposal, Fire Service Usage and Trade Waste Volumetric Fees.

Interest may accrue on the South East Water charges listed in this statement if they are not paid by the due date as set out in the bill.

- The total annual service fees and volumetric fees for water usage and sewerage disposal for each class of property are set out at www.southeastwater.com.au.
- Updates of rates and other charges will only be provided for up to six months from the date of this statement.
- If this property has recently been subdivided from a "parent" title, there may be service or other charges owing on the "parent" which will be charged to this property, once sold, that do not appear on this statement. You must contact us to see if there are any such charges as they may be charged to this property on sale and should therefore be adjusted with the owner of the parent title beforehand.
- If the property is sold, the vendor is liable to pay all fees incurred in relation to the property until the vendor gives South East Water a Notice of Disposition of Land required by the Water (Disposition of Land) Regulations 2010. Please include the Reference Number set out above in that Notice.
- Fees relating to the property may change from year-to-year in accordance with the Essential Service Commission's Price Determination for South East Water.

AUTHORISED OFFICER:

CUSTOMER & COMMUNITY ENGAGEMENT

MIKALA HEHIR GENERAL MANAGER South East Water Information Statement Applications

PO Box 2268, Seaford, VIC 3198



INFORMATION STATEMENT

STATEMENT UNDER SECTION 158, WATER ACT 1989

- Every fee referred to above is a charge against the property and will be recovered from a purchaser of the property if it is not paid by the vendor.
- Information about when and how outstanding fees may be paid, collected and recovered is set out in the Essential Services Commission's Customer Service Code, Urban Water Businesses.
- If this Statement only sets out rates and fees levied by Parks Victoria and Melbourne Water, the property may not be connected to South East Water's works. To find out whether the property is, or could be connected upon payment of the relevant charges, or whether it is separately metered, telephone 131 694.
- For a new connection to our water or sewer services, fees / charges will be levied.

2. Encumbrance Summary

Where available, the location of sewers is shown on the attached plan. Please ensure where manholes appear, that they remain accessible at all times "DO NOT COVER". Where driveways/paving is proposed to be constructed over easements for water supply/sewerage purposes, or within 1 metre of a South East Water asset, the owner will be responsible for all costs associated with any demolition and or re-instatement works, necessary to allow maintenance and or repair of the asset effected. Where changes to the surface levels requires maintenance shafts/holes to be altered, all works must be carried out by South East Water approved contractors only. For information call 131694. For all other works, prior consent is required from south East Water for any construction over easements for water supply/sewerage purposes, or within 1 metre of a South East Water asset.

Information available at Melbourne Water indicates that this property is not subject to flooding from Melbourne Water's drainage system, based on a flood level that has a probability of occurrence of 1% in any one year.

ENCUMBRANCE ENQUIRY EMAIL infostatements@sew.com.au

If no plan is attached to this Statement, South East Water is not aware of any works belonging to South East Water being present on the property.

If a plan is attached to this Statement, it indicates the nature of works belonging to South East Water, their approximate location, and the approximate location of any easement relating to those works.

Important Warnings

The map base for any attached plan is not created by South East Water which cannot and does not guarantee the accuracy, adequacy or completeness of any information in the plan, especially the exact location of any of South East Water's works, which may have changes since the attached plan was prepared. Their location should therefore be proven by hand before any works are commenced on the land.

Unless South East Water's prior written approval is obtained, it is an offence to cause any structure to be built or any filling to be placed on a South East Water easement or within 1 metre laterally of any of its works or to permit any structure to be built above or below any such area.

Any work that requires any South East Water manhole or maintenance shaft to be altered may only be done by a contractor approved by South East Water at the property owner's cost.

If the owner builds or places filling in contravention of that requirement, the owner will be required to pay the cost of any demolition or re-instatement of work that South East Water considers necessary, in order to maintain, repair or replace its asset.

This Statement does not include any information about current or outstanding consent issued for plumbing works on at the property.

AUTHORISED OFFICER:

South East Water Information Statement Applications

PO Box 2268, Seaford, VIC 3198

MIKALA HEHIR GENERAL MANAGER CUSTOMER & COMMUNITY ENGAGEMENT



INFORMATION STATEMENT

STATEMENT UNDER SECTION 158, WATER ACT 1989

3. Disclaimer

This Statement does not contain all the information about the property that a prospective purchaser may wish to know. Accordingly, appropriate enquiries should be made of other sources and information.

South East Water has prepared the information in this Statement with due care and diligence. It cannot and does not accept liability for any loss or damage arising from reliance on the information given, beyond the extent set out in section 155 of the Water Act 1989 and sections 18 and 29 of the Australian Consumer Law.

AUTHORISED OFFICER:

MIKALA HEHIR GENERAL MANAGER

CUSTOMER & COMMUNITY ENGAGEMENT

South East Water Information Statement Applications

PO Box 2268, Seaford, VIC 3198

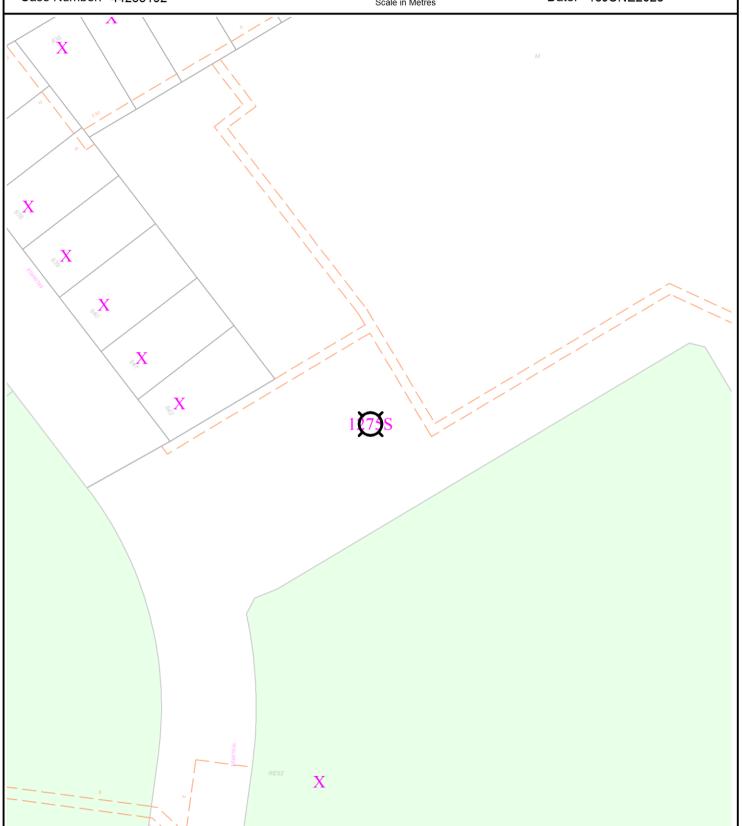
ASSET INFORMATION - SEWER & DRAINAGE South East : Property: Lot G 1275S POUND ROAD CLYDE NORTH 3978 Date: 13JUNE2023 Case Number: 44255192 Scale in Metres WARNING: This plan is issued solely for the purpose of assisting you in identifying South East Water's and Melbourne Water's specified assets through further investigation only. It is not to be used for any other purpose, including to identify any other assets, property boundaries or dimensions. Accordingly, the location of all assets should be proven by hand on site prior to the commencement of any work. (Refer to attached letter for further details). Assets labelled AC may contain asbestos and therefore works on these assets must be undertaken in accordance with OH&S Regulations. Abandoned and currently unused assets are shown in orange. Title/Road Boundary Subject Property Maintenance Hole Proposed Title/Road Sewer Main & Property Connections Inspection Shaft Direction of Flow <1.0> Easement Offset from Boundary Melbourne Water Assets Natural Waterway Sewer Main Underground Drain Underground Drain M.H. Maintenance Hole Channel Drain

ASSET INFORMATION - WATER South East

Property: Lot G 1275S POUND ROAD CLYDE NORTH 3978



Case Number: 44255192 Date: 13JUNE2023 Scale in Metres



WARNING: This plan is issued solely for the purpose of assisting you in identifying South East Water's and Melbourne Water's specified assets through further investigation only. It is not to be used for any other purpose, including to identify any other assets, property boundaries or dimensions. Accordingly, the location of all assets should be proven by hand on site prior to the commencement of any work. (Refer to attached letter for further details). Assets labelled AC may contain asbestos and therefore works on these assets must be undertaken in accordance with OH&S Regulations. Abandoned and currently unused assets are shown in orange.

LEGEND Title/Road Boundary Proposed Title/Road Easement



Subject Property

Water Main Valve

Water Main & Services





~ 1.0

Fireplug/Washout


Offset from Boundary

South East

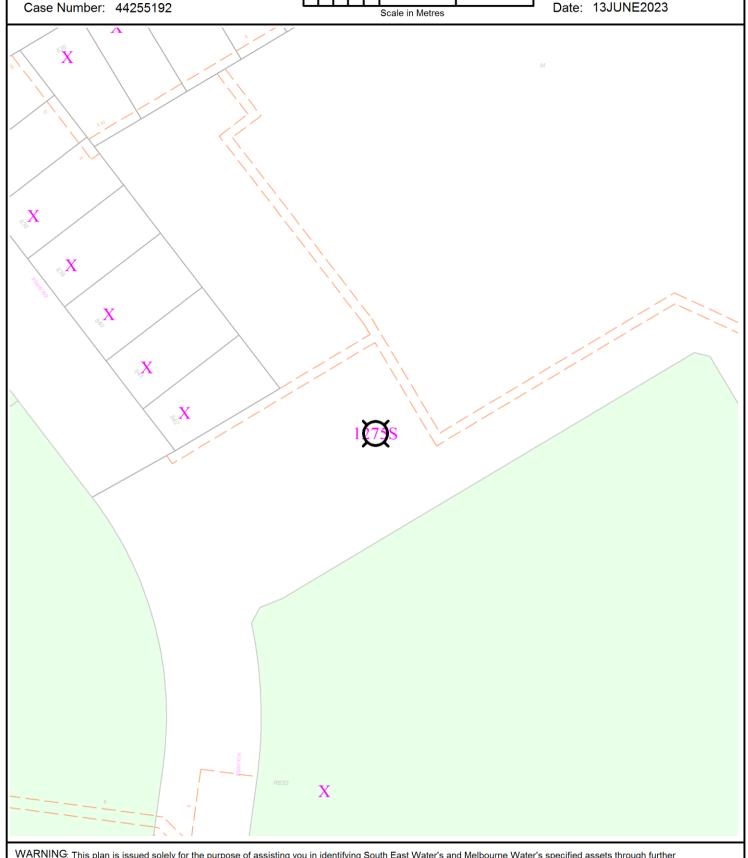
ASSET INFORMATION - RECYCLED WATER

(RECYCLE WATER WILL APPEAR IF IT'S AVAILABLE)

Property: Lot G 1275S POUND ROAD CLYDE NORTH 3978





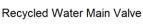


WARNING: This plan is issued solely for the purpose of assisting you in identifying South East Water's and Melbourne Water's specified assets through further investigation only. It is not to be used for any other purpose, including to identify any other assets, property boundaries or dimensions. Accordingly, the location of all assets should be proven by hand on site prior to the commencement of any work. (Refer to attached letter for further details). Assets labelled AC may contain asbestos and therefore works on these assets must be undertaken in accordance with OH&S Regulations. Abandoned and currently unused assets are shown in orange.

LEGEND Title/Road Boundary Proposed Title/Road Easement



Subject Property



Recycled Water Main & Services



Hydrant



Fireplug/Washout

Offset from Boundary



STATEMENT UNDER SECTION 158, WATER ACT 1989

SAI GLOBAL - PSP E-mail: property.certificates@dyedurham.com

Statement for property: LOT B SOLDIERS ROAD CLYDE NORTH 3978 B PS 809748

REFERENCE NO.

53C//12997/00025

YOUR REFERENCE

79927856:119071921

DATE OF ISSUE

16 JUNE 2023

CASE NUMBER

44291223

1. Statement of Fees Imposed

The property is classified as a serviced property with respect to charges which as listed below in the Statement of Fees.

(a) By Other Authorities		
Parks Victoria - Parks Service Charge 3	30/06/2023 to 30/06/2023	\$2.59
Melbourne Water Corporation Total Service Charges 0	01/04/2023 to 30/06/2023	\$27.42
(b) By South East Water		
Subtotal Service Charges	-	\$30.01
Arrears		\$24.79
TOTA	AL LINPAID BALANCE	\$54.80

- Financial Updates (free service) are only available online please go to (type / copy the complete address shown below): https://secureapp.southeastwater.com.au/PropertyConnect/#/order/info/update
- * Please Note: if usage charges appear above, the amount shown includes one or more of the following:

Water Usage, Recycled Water Usage, Sewage Disposal, Fire Service Usage and Trade Waste Volumetric Fees.

Interest may accrue on the South East Water charges listed in this statement if they are not paid by the due date as set out in the bill.

- The total annual service fees and volumetric fees for water usage and sewerage disposal for each class of property are set out at www.southeastwater.com.au.
- Updates of rates and other charges will only be provided for up to six months from the date of this statement.
- If this property has recently been subdivided from a "parent" title, there may be service or other charges owing on the "parent" which will be charged to this property, once sold, that do not appear on this statement. You must contact us to see if there are any such charges as they may be charged to this property on sale and should therefore be adjusted with the owner of the parent title beforehand.

AUTHORISED OFFICER:

South East Water Information Statement Applications

PO Box 2268, Seaford, VIC 3198

MIKALA HEHIR GENERAL MANAGER CUSTOMER & COMMUNITY ENGAGEMENT



STATEMENT UNDER SECTION 158, WATER ACT 1989

- If the property is sold, the vendor is liable to pay all fees incurred in relation to the property until the vendor gives South East Water a Notice of Disposition of Land required by the Water (Disposition of Land) Regulations 2010. Please include the Reference Number set out above in that Notice.
- Fees relating to the property may change from year-to-year in accordance with the Essential Service Commission's Price Determination for South East Water.
- Every fee referred to above is a charge against the property and will be recovered from a purchaser of the property if it is not paid by the vendor.
- Information about when and how outstanding fees may be paid, collected and recovered is set out in the Essential Services Commission's Customer Service Code, Urban Water Businesses.
- If this Statement only sets out rates and fees levied by Parks Victoria and Melbourne Water, the property may not be connected to South East Water's works. To find out whether the property is, or could be connected upon payment of the relevant charges, or whether it is separately metered, telephone 131 694.
- For a new connection to our water or sewer services, fees / charges will be levied.

Encumbrance Summary

Where available, the location of sewers is shown on the attached plan. Please ensure where manholes appear, that they remain accessible at all times "DO NOT COVER". Where driveways/paving is proposed to be constructed over easements for water supply/sewerage purposes, or within 1 metre of a South East Water asset, the owner will be responsible for all costs associated with any demolition and or re-instatement works, necessary to allow maintenance and or repair of the asset effected. Where changes to the surface levels requires maintenance shafts/holes to be altered, all works must be carried out by South East Water approved contractors only. For information call 131694. For all other works, prior consent is required from south East Water for any construction over easements for water supply/sewerage purposes, or within 1 metre of a South East Water asset.

Melbourne Water provides main drainage services to this property, consistent with the standards that applied at the time the Melbourne Water drainage system was constructed. In the event of a storm exceeding the design capacity of the underground / open drain, this property could be affected by overland flows. Please contact Melbourne Water's Waterways and Drainage Group for information available to Melbourne Water on the effect of overland flows on this property. (Telephone 9679-7517)

ENCUMBRANCE ENQUIRY EMAIL infostatements@sew.com.au

If no plan is attached to this Statement, South East Water is not aware of any works belonging to South East Water being present on the property.

If a plan is attached to this Statement, it indicates the nature of works belonging to South East Water, their approximate location, and the approximate location of any easement relating to those works.

Important Warnings

The map base for any attached plan is not created by South East Water which cannot and does not guarantee the accuracy, adequacy or completeness of any information in the plan, especially the exact location of any of South East Water's works, which may have changes since the attached plan was prepared. Their location should therefore be proven by hand before any works are commenced on the land.

AUTHORISED OFFICER:

CUSTOMER & COMMUNITY ENGAGEMENT

MIKALA HEHIR GENERAL MANAGER

South East Water Information Statement Applications

PO Box 2268, Seaford, VIC 3198



STATEMENT UNDER SECTION 158, WATER ACT 1989

Unless South East Water's prior written approval is obtained, it is an offence to cause any structure to be built or any filling to be placed on a South East Water easement or within 1 metre laterally of any of its works or to permit any structure to be built above or below any such area.

Any work that requires any South East Water manhole or maintenance shaft to be altered may only be done by a contractor approved by South East Water at the property owner's cost.

If the owner builds or places filling in contravention of that requirement, the owner will be required to pay the cost of any demolition or re-instatement of work that South East Water considers necessary, in order to maintain, repair or replace its asset.

This Statement does not include any information about current or outstanding consent issued for plumbing works on at the property.

3. Disclaimer

This Statement does not contain all the information about the property that a prospective purchaser may wish to know. Accordingly, appropriate enquiries should be made of other sources and information.

South East Water has prepared the information in this Statement with due care and diligence. It cannot and does not accept liability for any loss or damage arising from reliance on the information given, beyond the extent set out in section 155 of the Water Act 1989 and sections 18 and 29 of the Australian Consumer Law.

AUTHORISED OFFICER:


GENERAL MANAGER

CUSTOMER & COMMUNITY ENGAGEMENT

South East Water Information Statement Applications

PO Box 2268, Seaford, VIC 3198

ASSET INFORMATION - SEWER & DRAINAGE South East :: Water:: Property: Lot B LOT B SOLDIERS ROAD CLYDE NORTH 3978



Direction of Flow

Underground Drain

Channel Drain

Melbourne Water Assets

<1.0>

Offset from Boundary

Underground Drain M.H.

Natural Waterway

Easement

Sewer Main

Maintenance Hole

South East Water

LEGEND

Title/Road Boundary

Proposed Title/Road

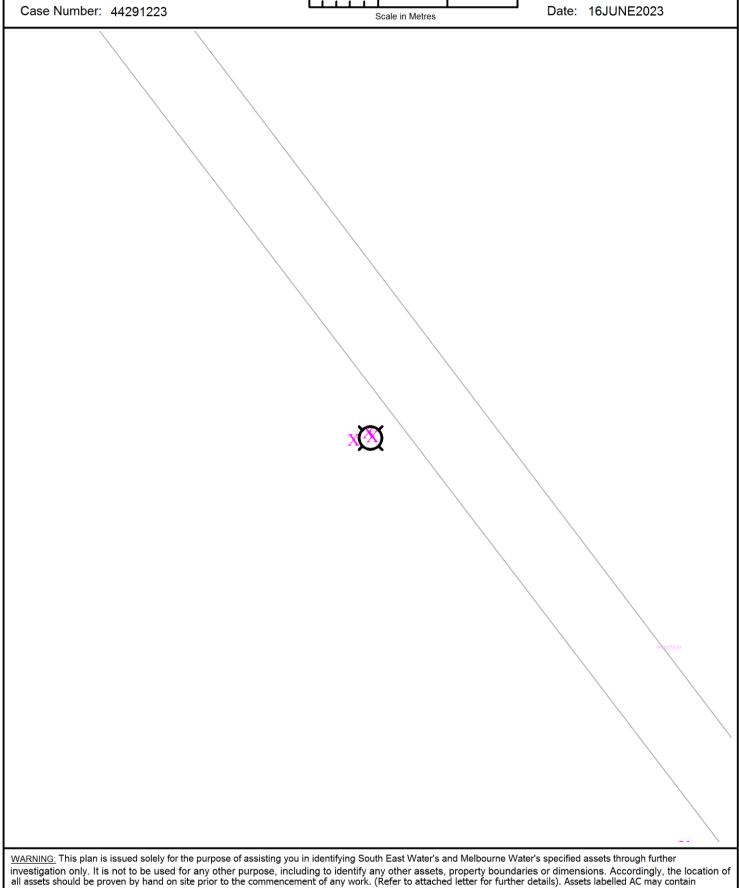
____ Easement

ASSET INFORMATION - WATER

Property: Lot B LOT B SOLDIERS ROAD CLYDE NORTH 3978

Ņ

20 0 20 40 L L L L L L L ľ



asbestos and therefore works on these assets must be undertaken in accordance with OH&S Regulations. Abandoned and currently unused assets are shown in orange.

Subject Property

Water Main Valve

Water Main & Services

Hydrant

~ 1.0

Fireplug/Washout

Offset from Boundary

South East:

LEGEND

Title/Road Boundary

Proposed Title/Road

Easement

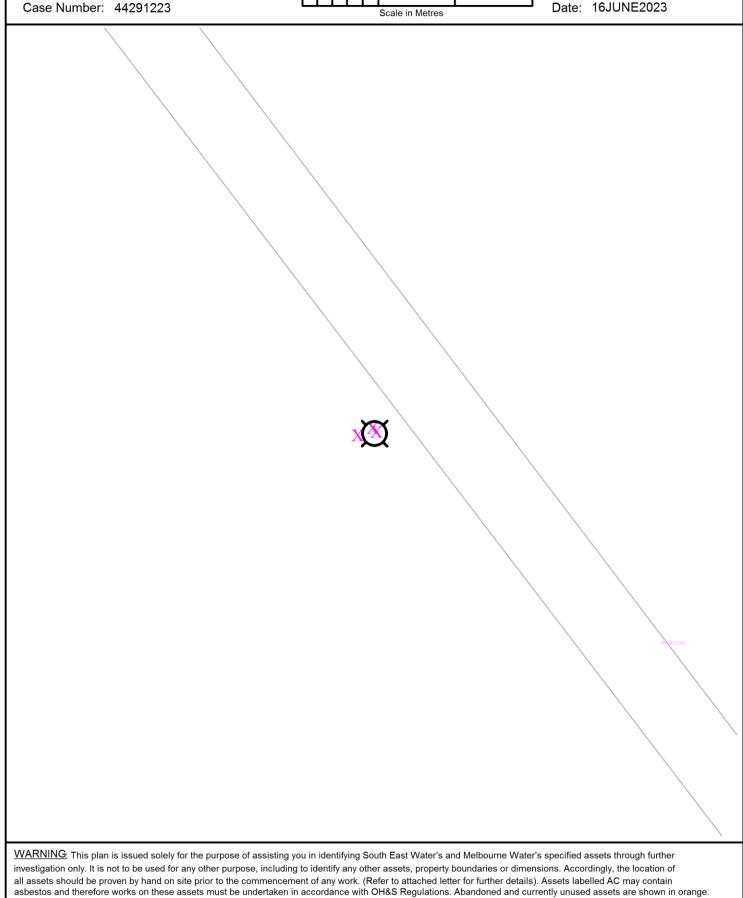
ASSET INFORMATION - RECYCLED WATER

(RECYCLE WATER WILL APPEAR IF IT'S AVAILABLE)

Property: Lot B LOT B SOLDIERS ROAD CLYDE NORTH 3978

Date: 16JUNE2023





Subject Property

Recycled Water Main Valve

Recycled Water Main & Services

Hydrant

Fireplug/Washout

Offset from Boundary



STATEMENT UNDER SECTION 158, WATER ACT 1989

SAI GLOBAL - PSP E-mail: property.certificates@dyedurham.com

Statement for property: LOT C THOMPSONS ROAD BEACONSFIELD 3807 C PS 809748

REFERENCE NO.

53C//12998/6

YOUR REFERENCE

79928013:119072053

DATE OF ISSUE

16 JUNE 2023

CASE NUMBER

44290585

1. Statement of Fees Imposed

The property is classified as a serviced property with respect to charges which as listed below in the Statement of Fees.

(a) By Other Authorities

(b) By South East Water

TOTAL UNPAID BALANCE

\$0.00

- Financial Updates (free service) are only available online please go to (type / copy the complete address shown below): https://secureapp.southeastwater.com.au/PropertyConnect/#/order/info/update
- * Please Note: if usage charges appear above, the amount shown includes one or more of the following:

Water Usage, Recycled Water Usage, Sewage Disposal, Fire Service Usage and Trade Waste Volumetric Fees.

Interest may accrue on the South East Water charges listed in this statement if they are not paid by the due date as set out in the bill.

- The total annual service fees and volumetric fees for water usage and sewerage disposal for each class of property are set out at www.southeastwater.com.au.
- Updates of rates and other charges will only be provided for up to six months from the date of this statement.
- If this property has recently been subdivided from a "parent" title, there may be service or other charges owing on the "parent" which will be charged to this property, once sold, that do not appear on this statement. You must contact us to see if there are any such charges as they may be charged to this property on sale and should therefore be adjusted with the owner of the parent title beforehand.
- If the property is sold, the vendor is liable to pay all fees incurred in relation to the property until the vendor gives South East Water a Notice of Disposition of Land required by the Water (Disposition of Land) Regulations 2010. Please include the Reference Number set out above in that Notice.
- Fees relating to the property may change from year-to-year in accordance with the Essential Service Commission's Price Determination for South East Water.

AUTHORISED OFFICER:

South East Water Information Statement Applications

PO Box 2268, Seaford, VIC 3198

MIKALA HEHIR GENERAL MANAGER CUSTOMER & COMMUNITY ENGAGEMENT



STATEMENT UNDER SECTION 158, WATER ACT 1989

- Every fee referred to above is a charge against the property and will be recovered from a purchaser of the property if it is not paid by the vendor.
- Information about when and how outstanding fees may be paid, collected and recovered is set out in the Essential Services Commission's Customer Service Code, Urban Water Businesses.
- If this Statement only sets out rates and fees levied by Parks Victoria and Melbourne Water, the property may not be connected to South East Water's works. To find out whether the property is, or could be connected upon payment of the relevant charges, or whether it is separately metered, telephone 131 694.
- For a new connection to our water or sewer services, fees / charges will be levied.

2. Encumbrance Summary

Where available, the location of sewers is shown on the attached plan. Please ensure where manholes appear, that they remain accessible at all times "DO NOT COVER". Where driveways/paving is proposed to be constructed over easements for water supply/sewerage purposes, or within 1 metre of a South East Water asset, the owner will be responsible for all costs associated with any demolition and or re-instatement works, necessary to allow maintenance and or repair of the asset effected. Where changes to the surface levels requires maintenance shafts/holes to be altered, all works must be carried out by South East Water approved contractors only. For information call 131694. For all other works, prior consent is required from south East Water for any construction over easements for water supply/sewerage purposes, or within 1 metre of a South East Water asset.

Melbourne Water provides main drainage services to this property, consistent with the standards that applied at the time the Melbourne Water drainage system was constructed. In the event of a storm exceeding the design capacity of the underground / open drain, this property could be affected by overland flows. Please contact Melbourne Water's Waterways and Drainage Group for information available to Melbourne Water on the effect of overland flows on this property. (Telephone 9679-7517)

ENCUMBRANCE ENQUIRY EMAIL infostatements@sew.com.au

If no plan is attached to this Statement, South East Water is not aware of any works belonging to South East Water being present on the property.

If a plan is attached to this Statement, it indicates the nature of works belonging to South East Water, their approximate location, and the approximate location of any easement relating to those works.

Important Warnings

The map base for any attached plan is not created by South East Water which cannot and does not guarantee the accuracy, adequacy or completeness of any information in the plan, especially the exact location of any of South East Water's works, which may have changes since the attached plan was prepared. Their location should therefore be proven by hand before any works are commenced on the land.

Unless South East Water's prior written approval is obtained, it is an offence to cause any structure to be built or any filling to be placed on a South East Water easement or within 1 metre laterally of any of its works or to permit any structure to be built above or below any such area.

Any work that requires any South East Water manhole or maintenance shaft to be altered may only be done by a contractor approved by South East Water at the property owner's cost.

AUTHORISED OFFICER:

CUSTOMER & COMMUNITY ENGAGEMENT

MIKALA HEHIR GENERAL MANAGER Information Statement Applications PO Box 2268, Seaford, VIC 3198

South East Water



STATEMENT UNDER SECTION 158, WATER ACT 1989

If the owner builds or places filling in contravention of that requirement, the owner will be required to pay the cost of any demolition or re-instatement of work that South East Water considers necessary, in order to maintain, repair or replace its asset.

This Statement does not include any information about current or outstanding consent issued for plumbing works on at the property.

3. Disclaimer

This Statement does not contain all the information about the property that a prospective purchaser may wish to know. Accordingly, appropriate enquiries should be made of other sources and information.

South East Water has prepared the information in this Statement with due care and diligence. It cannot and does not accept liability for any loss or damage arising from reliance on the information given, beyond the extent set out in section 155 of the Water Act 1989 and sections 18 and 29 of the Australian Consumer Law.

AUTHORISED OFFICER:

CUSTOMER & COMMUNITY ENGAGEMENT

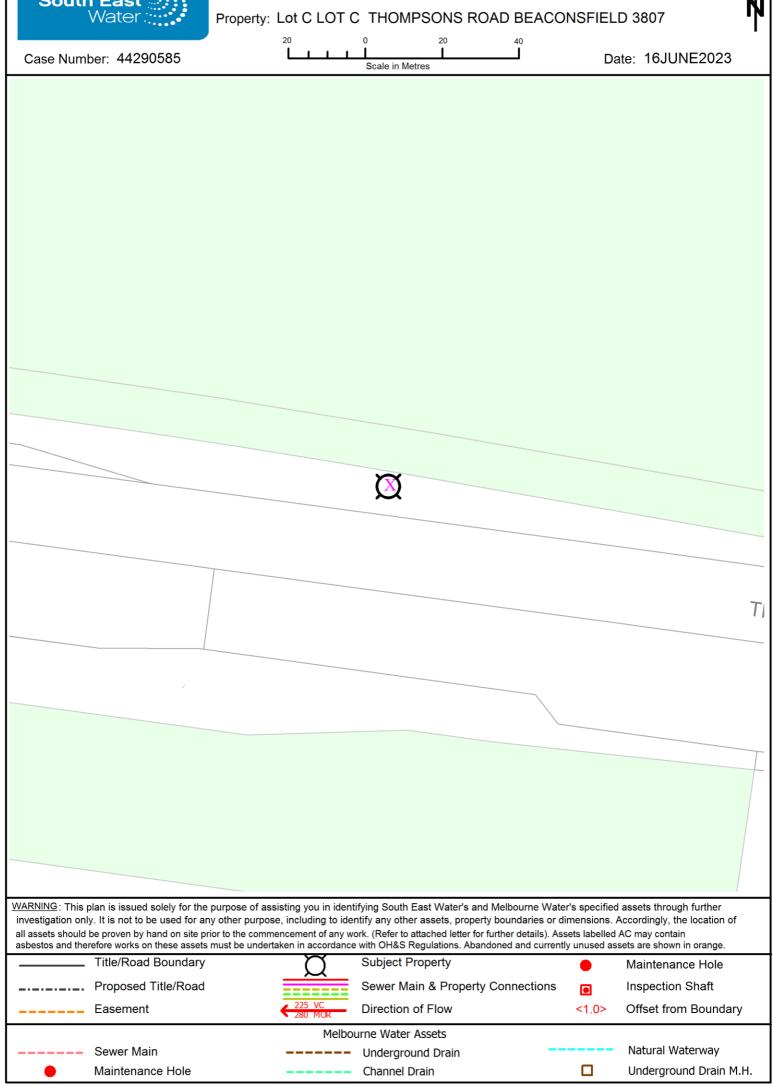
MIKALA HEHIR GENERAL MANAGER

South East Water Information Statement Applications

PO Box 2268, Seaford, VIC 3198

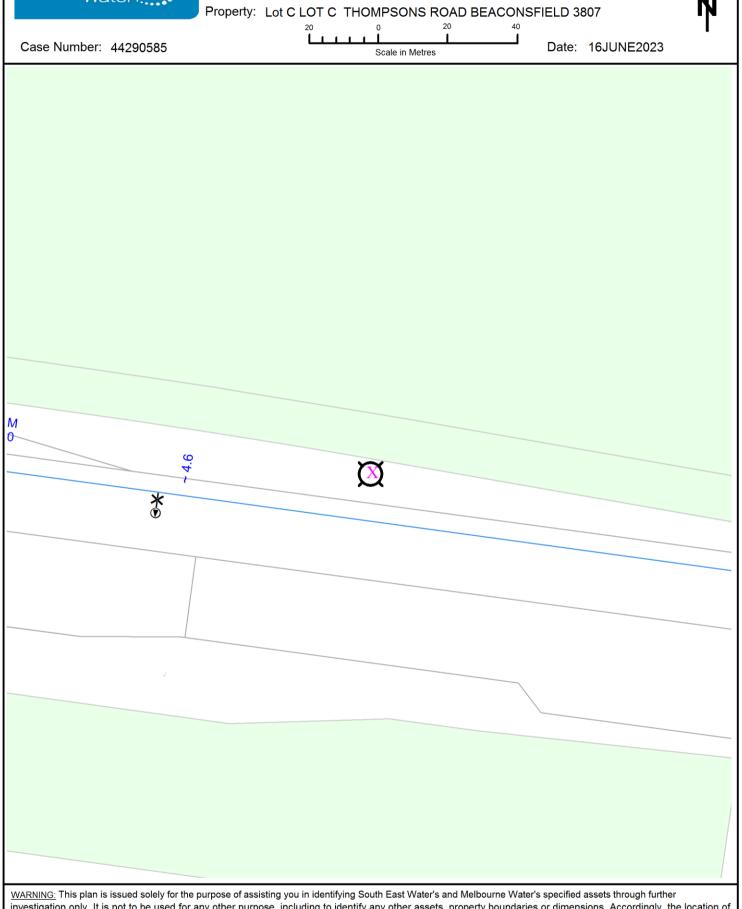
South East Case Number: 44290585

ASSET INFORMATION - SEWER & DRAINAGE

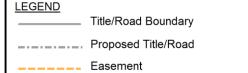


South East

ASSET INFORMATION - WATER



investigation only. It is not to be used for any other purpose, including to identify any other assets, property boundaries or dimensions. Accordingly, the location of all assets should be proven by hand on site prior to the commencement of any work. (Refer to attached letter for further details). Assets labelled AC may contain asbestos and therefore works on these assets must be undertaken in accordance with OH&S Regulations. Abandoned and currently unused assets are shown in orange.





Subject Property

Water Main & Services





Hydrant



Fireplug/Washout

~ 1.0

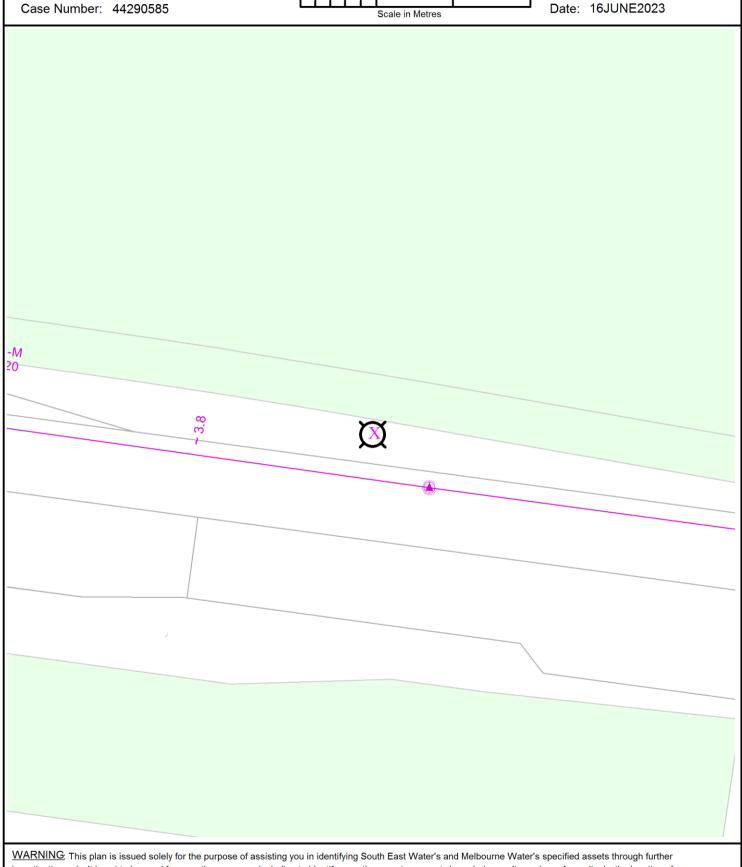
Offset from Boundary

South East:

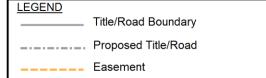
ASSET INFORMATION - RECYCLED WATER

(RECYCLE WATER WILL APPEAR IF IT'S AVAILABLE)

Property: Lot C LOT C THOMPSONS ROAD BEACONSFIELD 3807



investigation only. It is not to be used for any other purpose, including to identify any other assets, property boundaries or dimensions. Accordingly, the location of all assets should be proven by hand on site prior to the commencement of any work. (Refer to attached letter for further details). Assets labelled AC may contain asbestos and therefore works on these assets must be undertaken in accordance with OH&S Regulations. Abandoned and currently unused assets are shown in orange.





Subject Property







Fireplug/Washout

Recycled Water Main & Services

Recycled Water Main Valve

Offset from Boundary

Taxation Administration Act 1997



RUSSELL KENNEDY VIA DYE & DURHAM PROPERTY PTY LTD LEVEL 20, 535 BOURKE STREET MELBOURNE VIC 3000

Your Reference: 79815907:118931463 **Certificate No:** 65647039 Issue Date:

09 JUN 2023

Enquiries: AXT8

1275 POUND ROAD CLYDE NORTH VIC 3978 Land Address:

Land Id Volume Folio Tax Payable Lot Plan

REFER TO ATTACHMENT

Vendor: FRONTLINK PTY LTD

Purchaser: FOR INFORMATION PURPOSES

Current Land Tax Year Taxable Value Proportional Tax Penalty/Interest Total

REFER TO ATTACHMENT

Comments: Refer to attachment

Current Vacant Residential Land Tax Year **Taxable Value Proportional Tax** Penalty/Interest Total

REFER TO ATTACHMENT

Comments:

Arrears of Land Tax Proportional Tax Penalty/Interest **Total** Year

CAPITAL IMP VALUE:

This certificate is subject to the notes that appear on the reverse. The applicant should read these notes carefully.

Refer to attachment

Paul Broderick

Commissioner of State Revenue

\$112,209,030 SITE VALUE: \$112,209,030 **AMOUNT PAYABLE:** \$5,381,846.22



Notes to Certificates Under Section 95AA of the Taxation Administration Act 1997

Certificate No: 65647039

Power to issue Certificate

1. The Commissioner of State Revenue can issue a Property Clearance Certificate (Certificate) to an owner, mortgagee or bona fide purchaser of land who makes an application specifying the land for which the Certificate is sought and pays the application fee.

Amount shown on Certificate

- 2. The Certificate shows any land tax (including Vacant Residential Land Tax, interest and penalty tax) that is due and unpaid on the land described in the Certificate at the date of issue. In addition, it may show
 - Land tax that has been assessed but is not yet due,
 - Land tax for the current tax year that has not yet been assessed, and
 - Any other information that the Commissioner sees fit to include, such as the amount of land tax applicable to the land on a single holding basis and other debts with respect to the property payable to the Commissioner

Land tax is a first charge on land

3. Unpaid land tax (including Vacant Residential Land Tax, interest and penalty tax) is a first charge on the land to which it relates. This means it has priority over any other encumbrances on the land, such as a mortgage, and will continue as a charge even if ownership of the land is transferred. Therefore, a purchaser may become liable for any such unpaid land tax.

Information for the purchaser

4. If a purchaser of the land described in the Certificate has applied for and obtained a Certificate, the amount recoverable from the purchaser cannot exceed the 'amount payable' shown. A purchaser cannot rely on a Certificate obtained by the vendor.

Information for the vendor

5. Despite the issue of a Certificate, the Commissioner may recover a land tax liability from a vendor, including any amount identified on this Certificate.

General information

- 6. A Certificate showing no liability for the land does not mean that the land is exempt from land tax. It means that there is nothing to pay at the date of the Certificate.
- 7. An updated Certificate may be requested free of charge via our website, if:
 - The request is within 90 days of the original Certificate's issue date, and
 - There is no change to the parties involved in the transaction for which the Certificate was originally requested.

For Information Only

LAND TAX CALCULATION BASED ON SINGLE OWNERSHIP Land Tax = \$2,812,805.29

Taxable Value = \$112,209,030

Calculated as \$27,975 plus (\$112,209,030 - \$3,000,000) multiplied by 2.550 cents.

Property Clearance Certificate - Payment Options

BPAY

Biller Code: 5249 Ref: 65647039

Telephone & Internet Banking - BPAY®

Contact your bank or financial institution to make this payment from your cheque, savings, debit or transaction account.

www.bpay.com.au

CARD Ref: 65647039 Visa or Mastercard

Pay via our website or phone 13 21 61. A card payment fee applies.

sro.vic.gov.au/paylandtax

Taxation Administration Act 1997

Certificate No: 65647039

Land Id	Lot	Plan	Volume F	olio		Tax Payable
19911210	G	812433		793		\$659,980.5
Land Tax Details		Year	Taxable Value	Proportional Tax	Penalty/Interest	Tota
FRONTLINK PTY	LTD	2019	\$11,475,265	\$252,377.31	\$0.00	\$252,374.78
FRONTLINK PTY	LTD	2018	\$5,027,148	\$109,245.45	\$0.00	\$109,245.45
FRONTLINK PTY	LTD	2017	\$5,027,148	\$109,420.28	\$0.00	\$109,420.28
FRONTLINK PTY	LTD	2016	\$4,509,904	\$97,326.57	\$0.00	\$97,326.57
FRONTLINK PTY	LTD	2015	\$4,509,904	\$97,759.75	\$0.00	\$91,613.46
Comments:						
Vacant Residenti	al Land Tax Details	Year	Taxable Value	Tax Liability	Penalty/Interest	Tota
Comments:						
		Total Amo	ount Payable for	Property:	19911210	\$659,980.5
Land Address:	1275 POUND R	OAD CLYDE	NORTH VIC 397	8		
	1275 POUND R	OAD CLYDE I		8 olio		Tax Payable
Land Id			Volume F			
Land Id 19911228	Lot G	Plan	Volume F 12448 7	olio 793	Penalty/Interest	\$3,285.6
Land Id 19911228 Land Tax Details	Lot G	Plan 812433	Volume F 12448 7	olio	Penalty/Interest \$0.00	\$3,285.6 Tot a
Land Id 19911228 Land Tax Details FRONTLINK PTY	Lot G LTD	Plan 812433 Year	Volume F 12448 7 Taxable Value	olio 793 Proportional Tax	-	\$3,285.6 Tota \$1,256.87
Land Id 19911228 Land Tax Details FRONTLINK PTY	Lot G LTD LTD	Plan 812433 Year 2019	Volume F 12448 7 Taxable Value \$57,149	olio 793 Proportional Tax \$1,256.88	\$0.00	\$3,285.6 Tota \$1,256.87 \$547.28
Land Id 19911228 Land Tax Details FRONTLINK PTY FRONTLINK PTY FRONTLINK PTY	Lot G LTD LTD LTD	Plan 812433 Year 2019 2018	Volume F 12448 7 Taxable Value \$57,149 \$25,184	olio 793 Proportional Tax \$1,256.88 \$547.28	\$0.00 \$0.00	\$3,285.6 Tota \$1,256.87 \$547.28 \$548.15
Land Address: Land Id 19911228 Land Tax Details FRONTLINK PTY FRONTLINK PTY FRONTLINK PTY FRONTLINK PTY	Lot G LTD LTD LTD LTD	Plan 812433 Year 2019 2018 2017	Volume F 12448 7 Taxable Value \$57,149 \$25,184 \$25,184	olio 793 Proportional Tax \$1,256.88 \$547.28 \$548.15	\$0.00 \$0.00 \$0.00	\$3,285.64 Tota \$1,256.87 \$547.28 \$548.15 \$480.78
Land Id 19911228 Land Tax Details FRONTLINK PTY FRONTLINK PTY FRONTLINK PTY FRONTLINK PTY FRONTLINK PTY	Lot G LTD LTD LTD LTD	Plan 812433 Year 2019 2018 2017 2016	Volume F 12448 7 Taxable Value \$57,149 \$25,184 \$25,184 \$22,278	olio 793 Proportional Tax \$1,256.88 \$547.28 \$548.15 \$480.78	\$0.00 \$0.00 \$0.00 \$0.00	\$3,285.6 Tota \$1,256.87 \$547.28 \$548.15
Land Id 19911228 Land Tax Details FRONTLINK PTY FRONTLINK PTY FRONTLINK PTY FRONTLINK PTY FRONTLINK PTY FRONTLINK PTY	Lot G LTD LTD LTD LTD	Plan 812433 Year 2019 2018 2017 2016 2015	Volume F 12448 7 Taxable Value \$57,149 \$25,184 \$25,184 \$22,278	olio 793 Proportional Tax \$1,256.88 \$547.28 \$548.15 \$480.78	\$0.00 \$0.00 \$0.00 \$0.00 \$0.00	\$3,285.6 Tota \$1,256.87 \$547.28 \$548.15 \$480.78 \$452.56
Land Id 19911228 Land Tax Details FRONTLINK PTY FRONTLINK PTY FRONTLINK PTY FRONTLINK PTY FRONTLINK PTY FRONTLINK PTY	Lot G LTD LTD LTD LTD LTD LTD	Plan 812433 Year 2019 2018 2017 2016 2015	Volume F 12448 7 Taxable Value \$57,149 \$25,184 \$25,184 \$22,278 \$22,278	olio 793 Proportional Tax \$1,256.88 \$547.28 \$548.15 \$480.78 \$482.92	\$0.00 \$0.00 \$0.00 \$0.00 \$0.00	Tax Payable \$3,285.6 Tota \$1,256.87 \$547.28 \$548.15 \$480.78 \$452.56

Total: \$5,381,846.22

Taxation Administration Act 1997

Certificate No: 65647039

Land Address:	1275 POUND R	OAD CLYDE	NORTH VIC	3978			
Land Id	Lot	Plan	Volume	Folio			Tax Payable
47149871	G	812433	12448	793			\$1,107,141.6
Land Tax Details		Year	Taxable Val	ue Proportion	nal Tax	Penalty/Interest	Tota
FRONTLINK PTY	LTD	2021	\$27,749,	605 \$612	,308.16	\$0.00	\$612,308.16
FRONTLINK PTY	LTD	2020	\$22,495,	757 \$494	,833.45	\$0.00	\$494,833.45
Comments:							
Vacant Residentia	al Land Tax Details	Year	Taxable Va	ılue Tax L	_iability	Penalty/Interest	Tota
Comments:							
		Total Amo	ount Payable	for Property	: 4	17149871	\$1,107,141.6
Land Address:	1275 POUND R	OAD CLYDE	NORTH VIC	3978			
Land Id	Lot	Plan	Volume	Folio			Tax Payable
48660985	G	812433	12448	793			\$773,324.1
Land Tax Details		Year	Taxable Val	ue Proportio	nal Tax	Penalty/Interest	Tota
FRONTLINK PTY	LTD	2022	\$30,950,	189 \$773	,866.17	\$0.00	\$773,324.17
Comments:							
Vacant Residentia	al Land Tax Details	Year	Taxable Va	ilue Tax l	_iability	Penalty/Interest	Tota
Comments:							
		Total Amo	ount Payable	for Property	: 4	18660985	\$773,324.1
Land Address:	1275 POUND R	OAD CLYDE	NORTH VIC	3978			
Land Id	Lot	Plan	Volume	Folio			Tax Payable
49291153	G	812433	12448	793			\$2,838,114.2
Land Tax Details		Year	Taxable Val	ue Proportion	nal Tax	Penalty/Interest	Tota
FRONTLINK PTY	LTD	2023	\$112,209,	030 \$2,838	,114.26	\$0.00	\$2,838,114.26
Comments: Lar	nd Tax will be payat	ole but is not ye	t due - please	see notes on r	everse.		
Vacant Residentia	al Land Tax Details	Year	Taxable Va	ilue Tax L	_iability	Penalty/Interest	Tota
Comments:							
		Total Amo	ount Payable	for Property	. 2	19291153	\$2,838,114.2

Total: \$5,381,846.22

Land Tax



RUSSELL KENNEDY VIA DYE & DURHAM PROPERTY PTY LTD LEVEL 20, 535 BOURKE STREET MELBOURNE VIC 3000

Your Reference: 79927856:119071920

Certificate No: 65878054

Issue Date: 20 JUN 2023

Enquiries: AXW2

630S BELLS ROAD CLYDE NORTH VIC 3978 Land Address:

Land Id Volume Folio Tax Payable Lot Plan

REFER TO ATTACHMENT

Vendor: FRONTLINK PTY LTD

Purchaser: FOR INFORMATION PURPOSES

Current Land Tax Year Taxable Value Proportional Tax Penalty/Interest Total

REFER TO ATTACHMENT

Comments: Refer to attachment

Current Vacant Residential Land Tax Year **Taxable Value Proportional Tax** Penalty/Interest Total

REFER TO ATTACHMENT

Comments: Refer to attachment

Arrears of Land Tax Proportional Tax Penalty/Interest **Total** Year

This certificate is subject to the notes that appear on the reverse. The applicant should read these notes carefully.

Paul Broderick

Commissioner of State Revenue

CURRENT LAND TAX CHARGE: \$1,526,467.83

CAPITAL IMPROVED VALUE:

SITE VALUE:



\$35,300,000

\$35,300,000

Notes to Certificate - Land Tax

Certificate No: 65878054

Power to issue Certificate

 Pursuant to section 95AA of the Taxation Administration Act 1997, the Commissioner of State Revenue must issue a Property Clearance Certificate (Certificate) to an owner, mortgagee or bona fide purchaser of land who makes an application specifying the land for which the Certificate is sought and pays the application fee.

Amount shown on Certificate

- The Certificate shows any land tax (including Vacant Residential Land Tax, interest and penalty tax) that is due and unpaid on the land described in the Certificate at the date of issue. In addition, it may show:
 - Land tax that has been assessed but is not yet due,
 - Land tax for the current tax year that has not yet been assessed, and
 - Any other information that the Commissioner sees fit to include, such as the amount of land tax applicable to the land on a single holding basis and other debts with respect to the property payable to the Commissioner

Land tax is a first charge on land

3. Unpaid land tax (including Vacant Residential Land Tax, interest and penalty tax) is a first charge on the land to which it relates. This means it has priority over any other encumbrances on the land, such as a mortgage, and will continue as a charge even if ownership of the land is transferred. Therefore, a purchaser may become liable for any such unpaid land tax.

Information for the purchaser

4. Pursuant to section 96 of the Land Tax Act 2005, if a purchaser of the land described in the Certificate has applied for and obtained a certificate, the amount recoverable from the purchaser cannot exceed the amount set out in the certificate, described as the "Current Land Tax Charge" overleaf. A purchaser cannot rely on a Certificate obtained by the vendor.

Information for the vendor

Despite the issue of a Certificate, the Commissioner may recover a land tax liability from a vendor, including any amount identified on this Certificate.

General information

- A Certificate showing no liability for the land does not mean that the land is exempt from land tax. It means that there is nothing to pay at the date of the Certificate.
- An updated Certificate may be requested free of charge via our website, if:
 - The request is within 90 days of the original Certificate's issue date, and
 - There is no change to the parties involved in the transaction for which the Certificate was originally requested.

For Information Only

LAND TAX CALCULATION BASED ON SINGLE OWNERSHIP Land Tax = \$851,625.00

Taxable Value = \$35,300,000

Calculated as \$27,975 plus (\$35,300,000 - \$3,000,000) multiplied by 2.550 cents.

Land Tax - Payment Options

BPAY



Biller Code: 5249 Ref: 65878054

Telephone & Internet Banking - BPAY®

Contact your bank or financial institution to make this payment from your cheque, savings, debit or transaction account.

www.bpay.com.au

CARD



Ref: 65878054

Visa or Mastercard

Pay via our website or phone 13 21 61. A card payment fee applies.

sro.vic.gov.au/paylandtax

Land Tax

Certificate No: 65878054

Land Id	Lot	Plan	Volume	-olio		Tax Payable
19911210	В	809748	12393	974		\$164,395.3
Land Tax Details		Year	Taxable Value	Proportional Tax	Penalty/Interest	Tota
FRONTLINK PTY	LTD	2019	\$2,858,388		\$0.00	\$62,864.35
FRONTLINK PTY	LTD	2018	\$1,252,219	\$27,212.09	\$0.00	\$27,212.09
FRONTLINK PTY	LTD	2017	\$1,252,219	\$27,255.63	\$0.00	\$27,255.63
FRONTLINK PTY	LTD	2016	\$1,123,378	\$24,243.20	\$0.00	\$24,243.20
FRONTLINK PTY	LTD	2015	\$1,123,378	\$24,351.10	\$0.00	\$22,820.11
Comments:						
Vacant Residentia	al Land Tax Details	Year	Taxable Value	Tax Liability	Penalty/Interest	Tota
Comments:						
		(Current Land Ta	ax Charge:	19911210	\$164,395.3
				•		
Land Address:	630S BELLS RO	AD CLYDE N	IORTH VIC 397			
	630S BELLS RO	AD CLYDE N				Tax Payable
Land Id				3		
Land Id 19911228	Lot	Plan	Volume 12393	3 Folio 974	Penalty/Interest	\$818.4
Land Id 19911228 Land Tax Details	Lot B	Plan 809748	Volume 12393	3 Folio 974 Proportional Tax	Penalty/Interest \$0.00	\$818.4 Tot a
Land Id 19911228 Land Tax Details FRONTLINK PTY	Lot B	Plan 809748 Year	Volume 12393 Taxable Value	Folio 974 Proportional Tax \$313.08		\$818.42 Tota \$313.07
Land Id 19911228 Land Tax Details FRONTLINK PTY FRONTLINK PTY	Lot B LTD LTD	Plan 809748 Year 2019	Volume 12393 Taxable Value \$14,235	Proportional Tax \$313.08 \$136.32	\$0.00	\$818.42 Tota \$313.07 \$136.32
Land Id 19911228 Land Tax Details FRONTLINK PTY FRONTLINK PTY	Lot B LTD LTD LTD	Plan 809748 Year 2019 2018	Volume 12393 Taxable Value \$14,235 \$6,273	Folio 974 Proportional Tax \$313.08 \$136.32 \$136.54	\$0.00 \$0.00	\$818.45 Tota \$313.07 \$136.32 \$136.54
Land Address: Land Id 19911228 Land Tax Details FRONTLINK PTY FRONTLINK PTY FRONTLINK PTY FRONTLINK PTY FRONTLINK PTY	Lot B LTD LTD LTD LTD	Plan 809748 Year 2019 2018 2017	Volume 12393 Taxable Value \$14,235 \$6,273	Proportional Tax \$313.08 \$136.32 \$136.54 \$119.76	\$0.00 \$0.00 \$0.00	Tax Payable \$818.42 Tota \$313.07 \$136.32 \$136.54 \$119.76 \$112.73
Land Id 19911228 Land Tax Details FRONTLINK PTY FRONTLINK PTY FRONTLINK PTY	Lot B LTD LTD LTD LTD	Plan 809748 Year 2019 2018 2017 2016	Volume 12393 Taxable Value \$14,235 \$6,273 \$6,273 \$5,549	Proportional Tax \$313.08 \$136.32 \$136.54 \$119.76	\$0.00 \$0.00 \$0.00 \$0.00	\$818.42 Tota \$313.07 \$136.32 \$136.54 \$119.76
Land Id 19911228 Land Tax Details FRONTLINK PTY FRONTLINK PTY FRONTLINK PTY FRONTLINK PTY FRONTLINK PTY FRONTLINK PTY	Lot B LTD LTD LTD LTD	Plan 809748 Year 2019 2018 2017 2016	Volume 12393 Taxable Value \$14,235 \$6,273 \$6,273 \$5,549	Proportional Tax \$313.08 \$136.32 \$136.54 \$119.76 \$120.29	\$0.00 \$0.00 \$0.00 \$0.00	\$818.45 Tota \$313.07 \$136.32 \$136.54 \$119.76 \$112.73
Land Id 19911228 Land Tax Details FRONTLINK PTY FRONTLINK PTY FRONTLINK PTY FRONTLINK PTY FRONTLINK PTY FRONTLINK PTY	Lot B LTD LTD LTD LTD LTD LTD	Plan 809748 Year 2019 2018 2017 2016 2015	Volume 12393 Taxable Value \$14,235 \$6,273 \$6,273 \$5,549 \$5,549	Proportional Tax \$313.08 \$136.32 \$136.54 \$119.76 \$120.29	\$0.00 \$0.00 \$0.00 \$0.00 \$0.00	\$818.42 Tota \$313.07 \$136.32 \$136.54 \$119.76

Total: \$1,526,467.83

Land Tax

Certificate No: 65878054

Lamal Id	1 - 4	DI c.:	Malana	Falls.		T D
L and Id 47149871	Lot B	Plan 809748	Volume 12393	Folio 974		Tax Payable \$275,779.3
77 1 1007 1	J	0007 10	12000			ψ210,710.0
Land Tax Details		Year	Taxable Valu	ue Proportional Ta	x Penalty/Interest	Tota
FRONTLINK PTY	LTD	2021	\$6,912,1	\$152,520.6	\$0.00	\$152,520.61
FRONTLINK PTY	LTD	2020	\$5,603,4	196 \$123,258.6	59 \$0.00	\$123,258.69
Comments:						
√acant Residentia	al Land Tax Details	Year	Taxable Val	ue Tax Liabili	ity Penalty/Interest	Tota
Comments:						
			Current Land	Tax Charge:	47149871	\$275,779.3
Land Address:	630S BELLS RO	DAD CLYDE N	NORTH VIC 39	978		
Land Id	Lot	Plan	Volume	Folio		Tax Payable
48660985	В	809748	12393	974		\$192,628.2
_and Tax Details		Year	Taxable Valu	ue Proportional Ta	x Penalty/Interest	Tota
FRONTLINK PTY	LTD	2022	\$7,709,4	\$192,763.3	30 \$0.00	\$192,628.29
Comments:						
Vacant Residentia	al Land Tax Details	Year	Taxable Val	ue Tax Liabili	ity Penalty/Interest	Tota
Comments:						
		A.	Current Land	Tax Charge:	48660985	\$192,628.2
Land Address:	630S BELLS RO	DAD CLYDE N	IORTH VIC 39	978		
_and Id	Lot	Plan	Volume	Folio		Tax Payable
19285607	В	809748	12393	974		\$892,846.4
_and Tax Details		Voor	Tayahla Val	us Droportional Ta	ov Donalty/Interest	Tota
FRONTLINK PTY	LTD	Year 2023	\$35,300,0		x Penalty/Interest \$0.00	\$892,846.44
				see notes on reverse		\$30 <u>2,</u> 040.4
Vacant Residenti	al Land Tax Details	Year	Taxable Val	ue Tax Liabili	ity Penalty/Interest	Tota
Comments:	ui Laiid Tax Delaiis	i cai	I WYONIC A GI	ao ian Liabili	- Charty/Interest	TOLA
Jonnients.						
			Current Land	Tay Charge	49285607	\$892,846.4

Total: \$1,526,467.83

Land Tax



RUSSELL KENNEDY VIA DYE & DURHAM PROPERTY PTY LTD LEVEL 20, 535 BOURKE STREET MELBOURNE VIC 3000

Your Reference: 79928013:119072052

Certificate No: 65894165

Issue Date: 21 JUN 2023

Enquiries: AXT8

2001S THOMPSONS ROAD CLYDE NORTH VIC 3978 Land Address:

Land Id Tax Payable Lot Plan Volume Folio 49285615 809748 12393 975 \$23,396.12

Vendor: FRONTLINK PTY LTD

Purchaser: FOR INFORMATION PURPOSES

Current Land Tax Year Taxable Value Proportional Tax Penalty/Interest Total

FRONTLINK PTY LTD 2023 \$925,000 \$23,396.12 \$0.00 \$23,396.12

Comments: Land Tax will be payable but is not yet due - please see notes on reverse.

Current Vacant Residential Land Tax Year Taxable Value Proportional Tax Penalty/Interest Total

Comments:

Arrears of Land Tax Proportional Tax Penalty/Interest **Total** Year

This certificate is subject to the notes that appear on the reverse. The applicant should read these notes carefully.

Paul Broderick

Commissioner of State Revenue

CAPITAL IMPROVED VALUE: \$925,000

SITE VALUE: \$925,000

CURRENT LAND TAX CHARGE: \$23,396.12



Notes to Certificate - Land Tax

Certificate No: 65894165

Power to issue Certificate

 Pursuant to section 95AA of the Taxation Administration Act 1997, the Commissioner of State Revenue must issue a Property Clearance Certificate (Certificate) to an owner, mortgagee or bona fide purchaser of land who makes an application specifying the land for which the Certificate is sought and pays the application fee.

Amount shown on Certificate

- The Certificate shows any land tax (including Vacant Residential Land Tax, interest and penalty tax) that is due and unpaid on the land described in the Certificate at the date of issue. In addition, it may show:
 - Land tax that has been assessed but is not yet due,
 - Land tax for the current tax year that has not yet been assessed, and
 - Any other information that the Commissioner sees fit to include, such as the amount of land tax applicable to the land on a single holding basis and other debts with respect to the property payable to the Commissioner

Land tax is a first charge on land

3. Unpaid land tax (including Vacant Residential Land Tax, interest and penalty tax) is a first charge on the land to which it relates. This means it has priority over any other encumbrances on the land, such as a mortgage, and will continue as a charge even if ownership of the land is transferred. Therefore, a purchaser may become liable for any such unpaid land tax.

Information for the purchaser

4. Pursuant to section 96 of the Land Tax Act 2005, if a purchaser of the land described in the Certificate has applied for and obtained a certificate, the amount recoverable from the purchaser cannot exceed the amount set out in the certificate, described as the "Current Land Tax Charge" overleaf. A purchaser cannot rely on a Certificate obtained by the vendor.

Information for the vendor

Despite the issue of a Certificate, the Commissioner may recover a land tax liability from a vendor, including any amount identified on this Certificate.

General information

- A Certificate showing no liability for the land does not mean that the land is exempt from land tax. It means that there is nothing to pay at the date of the Certificate.
- An updated Certificate may be requested free of charge via our website, if:
 - The request is within 90 days of the original Certificate's issue date, and
 - There is no change to the parties involved in the transaction for which the Certificate was originally requested.

For Information Only

LAND TAX CALCULATION BASED ON SINGLE OWNERSHIP Land Tax = \$2,600.00

Taxable Value = \$925,000

Calculated as \$975 plus (\$925,000 - \$600,000) multiplied by 0.500 cents.

Land Tax - Payment Options

BPAY



Biller Code: 5249 Ref: 65894165

Telephone & Internet Banking - BPAY®

Contact your bank or financial institution to make this payment from your cheque, savings, debit or transaction account.

www.bpay.com.au

CARD



Ref: 65894165

Visa or Mastercard

Pay via our website or phone 13 21 61. A card payment fee applies.

sro.vic.gov.au/paylandtax

03 9705 5200

NRS: 133 677 (for the deaf, hearing or speech impaired) TIS: 131 450 (Translating and Interpreting Service) caseycc@casey.vic.gov.au PO Box 1000 Narre Warren VIC 3805

ABN: 43 320 295 742

Customer Service Centres

Narre Warren Bunjil Place, Patrick Northeast Drive

CranbourneCranbourne Park Shopping Centre



PROPERTY INFORMATION REQUEST

BUILDING SURVEYING SERVICES Building Regulations 2018– Part 51 (1)

Search Date: 13 June 2023

Dye & Durham - Rates Web Certificates L 3 550 Bourke St MELBOURNE VIC 3000

<u>Certificate Number:</u> CerB/W019956 Your Reference: 307372-00370

In response to your request for property information, please find as follows:-

PROPERTY DETAILS

Property Address	1275S Pound Road CLYDE NORTH VIC 3978
Legal Description	Lot G PS 812433Q

Part 51 (1)

In reply to your request for Building Permit particulars under Regulation 51 (1) of the Building Regulations 2018, I wish to advise you that Council records for the last ten years indicate as follows:-

Building	Permit	Date	Description of	Final Cert/Occ	Occupancy
No.		Issued	Works	Permit Issued	Permit No.
BS-U	1026	30/08/2022	RETAINING WALL	Council has not	
45460249	938542*			yet received a	
				Final Certificate.	

^{*}This building permit has been issued by a private building surveyor - Archicert (Vic) Pty Ltd (Tel: 03 5941 4411).

 The property is not subject to any notices and / or orders or the like under the Building Act 1993.

NOTE:

- 1. The above information has been provided to the City of Casey by third parties, and as such, the City of Casey cannot guarantee its accuracy.
- 2. <u>Is there a Pool or Spa on the property?</u>
 It is the responsibility of the owner to ensure that any swimming pool and spa

is registered with Council as required by the Building Regulations.

All owners that have registered their pool or spa will have received written

All owners that have registered their pool or spa will have received written
confirmation from council confirming registration. Please refer to council
web site for further information www.casey.vic.gov.au

Building Surveying Services	Date	13 June 2023	

03 9705 5200

NRS: 133 677 (for the deaf, hearing or speech impaired) TIS: 131 450 (Translating and Interpreting Service) caseycc@casey.vic.gov.au PO Box 1000 Narre Warren VIC 3805

ABN: 43 320 295 742

Customer Service Centres

Narre Warren Bunjil Place, Patrick Northeast Drive

CranbourneCranbourne Park Shopping Centre



PROPERTY INFORMATION REQUEST

BUILDING SURVEYING SERVICES Building Regulations 2018– Part 51 (1)

Search Date: 19 June 2023

Dye & Durham - Rates Web Certificates L 3 550 Bourke St MELBOURNE VIC 3000

<u>Certificate Number:</u> CerB/W020286 Your Reference: 307372-00370

In response to your request for property information, please find as follows:-

PROPERTY DETAILS

Property Address	630S Bells Road CLYDE NORTH VIC 3978
Legal Description	Lot B PS 809748G

Part 51 (1)

In reply to your request for Building Permit particulars under Regulation 51 (1) of the Building Regulations 2018, I wish to advise you that Council records for the last ten years indicate as follows:-

Building Permit No.	Date Issued	Description of Works	Final Permit	Occupancy Permit No.

Council has no record of any Building Permit having been issued for this property within the last 10 years.

 The property is not subject to any notices and / or orders or the like under the Building Act 1993.

NOTE:

- 1. The above information has been provided to the City of Casey by third parties, and as such, the City of Casey cannot guarantee its accuracy.
- 2. Is there a Pool or Spa on the property?

It is the responsibility of the owner to ensure that any swimming pool and spa is registered with Council as required by the Building Regulations.

All owners that have registered their pool or spa will have received written confirmation from council confirming registration. Please refer to council's web site for further information www.casey.vic.gov.au

03 9705 5200

NRS: 133 677 (for the deaf, hearing or speech impaired) TIS: 131 450 (Translating and Interpreting Service) caseycc@casey.vic.gov.au PO Box 1000 Narre Warren VIC 3805

ABN: 43 320 295 742

Customer Service Centres

Narre Warren Bunjil Place, Patrick Northeast Drive

CranbourneCranbourne Park Shopping Centre



PROPERTY INFORMATION REQUEST

BUILDING SURVEYING SERVICES Building Regulations 2018– Part 51 (1)

Search Date: 19 June 2023

Dye & Durham - Rates Web Certificates L 3 550 Bourke St MELBOURNE VIC 3000

<u>Certificate Number:</u> CerB/W020278 Your Reference: 307372-00370

In response to your request for property information, please find as follows:-

PROPERTY DETAILS

Property Address	2001S Thompsons Road CLYDE NORTH VIC 3978
Legal Description	Lot C PS 809748G

Part 51 (1)

In reply to your request for Building Permit particulars under Regulation 51 (1) of the Building Regulations 2018, I wish to advise you that Council records for the last ten years indicate as follows:-

Building Permit No.	Date Issued	Description of Works		Occupancy Permit No.
i emili ivo.	133060	VVOIRS	i emit issued	i cilliti ivo.

Council has no record of any Building Permit having been issued for this property within the last 10 years.

 The property is not subject to any notices and / or orders or the like under the Building Act 1993.

NOTE:

- 1. The above information has been provided to the City of Casey by third parties, and as such, the City of Casey cannot guarantee its accuracy.
- 2. Is there a Pool or Spa on the property?

It is the responsibility of the owner to ensure that any swimming pool and spa is registered with Council as required by the Building Regulations.

All owners that have registered their pool or spa will have received written confirmation from council confirming registration. Please refer to council's web site for further information www.casey.vic.gov.au

Building Surveying Services	Date	19 June 2023	
-----------------------------	------	--------------	--

03 9705 5200

NRS: 133 677 (for the deaf, hearing or speech impaired) TIS: 131 450 (Translating and Interpreting Service) caseycc@casey.vic.gov.au PO Box 1000 Narre Warren VIC 3805

ABN: 43 320 295 742

Customer Service Centres

Narre Warren Bunjil Place, Patrick Northeast Drive

CranbourneCranbourne Park Shopping Centre



PROPERTY INFORMATION REQUEST

BUILDING SURVEYING SERVICES

Building Regulations 2018 – BR 51 (2)

Search Date: 13 June 2023

Dye & Durham - Rates Web Certificates L 3 550 Bourke St MELBOURNE VIC 3000

Certificate Number: CerB/W019955

Your Reference: 307372-00370

In response to your request for property information, please find as follows:-

PROPERTY DETAILS

Property Address	1275S Pound Road CLYDE NORTH VIC 3978
Council Property Number	170755
Legal Description	Lot G PS 812433Q

Part 51 (2)

Land Liable to Flooding prone. Reg 153	Yes	Designated land or works. BR 154	No
Designated as subject to Attack by Termites. Reg 151	Yes	Designated as subject to Significant Snowfalls. BR 152	No

Designated Bushfire Prone areas. Reg 155	Refer to Land Channel website https://mapshare.vic.gov.au/vicplan/
	If your property is in a designated bushfire prone area you may create a report with VicPlan. The report includes property details, bushfire prone area status and a map showing the bushfire prone area relative to the property.
Bushfire Attack Level specified in	NB: These have not yet been specified in
Planning Scheme Reg. 156	Councils Planning Scheme

03 9705 5200

NRS: 133 677 (for the deaf, hearing or speech impaired)

TIS: 131 450 (Translating and Interpreting Service)

caseycc@casey.vic.gov.au PO Box 1000 Narre Warren VIC 3805

ABN: 43 320 295 742

Customer Service Centres

Narre Warren Bunjil Place, Patrick Northeast Drive

Cranbourne
Cranbourne Park Shopping Centre



NOTES

- 1. The information supplied here is correct as at the abovementioned date.
- 2. A street address may change where applications for Property Information Certificates are requested prior to Title release. The Property Legal Description remains unchanged. Requests for amended certificates will require a new application and full fee.
- 3. Requests for information on Planning, Engineering, Drainage and Health Department matters should be referred directly to those departments.
- 4. City of Casey cannot warrant the accuracy of information provided in respect of BR 231 (2) and BR 64 (1), as it relies on information provided to it by others. It is noted that the Owner may choose to obtain a complete record of the building permit documentation from Council (subject to availability of records and payment of applicable application fee) or by contacting the relevant building surveyor that was engaged for the issue of the building permit.
- 5. The above information has been provided to the City of Casey by third parties, and as such, the City of Casey cannot guarantee its accuracy.
- Is there a Pool or Spa on the property?
 It is the responsibility of the owner to ensure that any swimming pool and spa is registered with Council as required by the Building Regulations.

All owners that have registered their pool or spa will have received written confirmation from council confirming registration. Please refer to council's web site for further information www.casey.vic.gov.au

Building Surveying Services	Date	13 June 2023	

03 9705 5200

NRS: 133 677 (for the deaf, hearing or speech impaired) TIS: 131 450 (Translating and Interpreting Service) caseycc@casey.vic.gov.au PO Box 1000 Narre Warren VIC 3805

ABN: 43 320 295 742

Customer Service Centres

Narre Warren Bunjil Place, Patrick Northeast Drive

CranbourneCranbourne Park Shopping Centre



PROPERTY INFORMATION REQUEST

BUILDING SURVEYING SERVICES

Building Regulations 2018 – BR 51 (2)

Search Date: 19 June 2023

Dye & Durham - Rates Web Certificates L 3 550 Bourke St MELBOURNE VIC 3000

Certificate Number: CerB/W020287

Your Reference: 307372-00370

In response to your request for property information, please find as follows:-

PROPERTY DETAILS

Property Address	630S Bells Road CLYDE NORTH VIC 3978
Council Property Number	174300
Legal Description	Lot B PS 809748G

Part 51 (2)

Land Liable to Flooding prone. Reg 153	Yes	Designated land or works. BR 154	Yes
Designated as subject to Attack by Termites. Reg 151	Yes	Designated as subject to Significant Snowfalls. BR 152	No

Designated Bushfire Prone areas. Reg 155	Refer to Land Channel website https://mapshare.vic.gov.au/vicplan/
	If your property is in a designated bushfire prone area you may create a report with VicPlan. The report includes property details, bushfire prone area status and a map showing the bushfire prone area relative to the property.
Bushfire Attack Level specified in	NB: These have not yet been specified in
Planning Scheme Reg. 156	Councils Planning Scheme

03 9705 5200

NRS: 133 677 (for the deaf, hearing or speech impaired)

TIS: 131 450 (Translating and Interpreting Service)

caseycc@casey.vic.gov.au PO Box 1000 Narre Warren VIC 3805

ABN: 43 320 295 742

Customer Service Centres

Narre Warren Bunjil Place, Patrick Northeast Drive

CranbourneCranbourne Park Shopping Centre



NOTES

- 1. The information supplied here is correct as at the abovementioned date.
- A street address may change where applications for Property Information Certificates are requested prior to Title release. The Property Legal Description remains unchanged. Requests for amended certificates will require a new application and full fee.
- 3. Requests for information on Planning, Engineering, Drainage and Health Department matters should be referred directly to those departments.
- 4. City of Casey cannot warrant the accuracy of information provided in respect of BR 231 (2) and BR 64 (1), as it relies on information provided to it by others. It is noted that the Owner may choose to obtain a complete record of the building permit documentation from Council (subject to availability of records and payment of applicable application fee) or by contacting the relevant building surveyor that was engaged for the issue of the building permit.
- 5. The above information has been provided to the City of Casey by third parties, and as such, the City of Casey cannot guarantee its accuracy.
- Is there a Pool or Spa on the property?
 It is the responsibility of the owner to ensure that any swimming pool and spa is registered with Council as required by the Building Regulations.

All owners that have registered their pool or spa will have received written confirmation from council confirming registration. Please refer to council's web site for further information www.casey.vic.gov.au

Building Surveying Services	Date	19 June 2023	

03 9705 5200

NRS: 133 677 (for the deaf, hearing or speech impaired) TIS: 131 450 (Translating and Interpreting Service) caseycc@casey.vic.gov.au PO Box 1000 Narre Warren VIC 3805

ABN: 43 320 295 742

Customer Service Centres

Narre Warren Bunjil Place, Patrick Northeast Drive

CranbourneCranbourne Park Shopping Centre



PROPERTY INFORMATION REQUEST

BUILDING SURVEYING SERVICES

Building Regulations 2018 – BR 51 (2)

Search Date: 19 June 2023

Dye & Durham - Rates Web Certificates L 3 550 Bourke St MELBOURNE VIC 3000

Certificate Number: CerB/W020279

Your Reference: 307372-00370

In response to your request for property information, please find as follows:-

PROPERTY DETAILS

Property Address	2001S Thompsons Road CLYDE NORTH VIC 3978
Council Property Number	174301
Legal Description	Lot C PS 809748G

Part 51 (2)

Land Liable to Flooding prone. Reg 153	Yes	Designated land or works. BR 154	No
Designated as subject to Attack by Termites. Reg 151	Yes	Designated as subject to Significant Snowfalls. BR 152	No

Designated Bushfire Prone areas. Reg 155	Refer to Land Channel website https://mapshare.vic.gov.au/vicplan/
	If your property is in a designated bushfire prone area you may <u>create a report with VicPlan</u> . The report includes property details, bushfire prone area status and a map showing the bushfire prone area relative to the property.
Bushfire Attack Level specified in	NB: These have not yet been specified in
Planning Scheme Reg. 156	Councils Planning Scheme

Contact City of Casey

03 9705 5200

NRS: 133 677 (for the deaf, hearing or speech impaired)

TIS: 131 450 (Translating and Interpreting Service)

caseycc@casey.vic.gov.au PO Box 1000 Narre Warren VIC 3805

ABN: 43 320 295 742

Customer Service Centres

Narre Warren Bunjil Place, Patrick Northeast Drive

CranbourneCranbourne Park Shopping Centre



NOTES

- 1. The information supplied here is correct as at the abovementioned date.
- A street address may change where applications for Property Information Certificates are requested prior to Title release. The Property Legal Description remains unchanged. Requests for amended certificates will require a new application and full fee.
- 3. Requests for information on Planning, Engineering, Drainage and Health Department matters should be referred directly to those departments.
- 4. City of Casey cannot warrant the accuracy of information provided in respect of BR 231 (2) and BR 64 (1), as it relies on information provided to it by others. It is noted that the Owner may choose to obtain a complete record of the building permit documentation from Council (subject to availability of records and payment of applicable application fee) or by contacting the relevant building surveyor that was engaged for the issue of the building permit.
- 5. The above information has been provided to the City of Casey by third parties, and as such, the City of Casey cannot guarantee its accuracy.
- Is there a Pool or Spa on the property?
 It is the responsibility of the owner to ensure that any swimming pool and spa is registered with Council as required by the Building Regulations.

All owners that have registered their pool or spa will have received written confirmation from council confirming registration. Please refer to council's web site for further information www.casey.vic.gov.au

Building Surveying Services	Date	19 June 2023	

ROADS PROPERTY CERTIFICATE

The search results are as follows:

Dye and Durham Dye and Durham gpo box 2746 brisbane 4001 BRISBANE 4001

Client Reference: 79815907 118931461

NO PROPOSALS. As at the 9th June 2023, VicRoads has no approved proposals requiring any part of the property described in your application. You are advised to check your local Council planning scheme regarding land use zoning of the property and surrounding area.

This certificate was prepared solely on the basis of the Applicant-supplied address described below, and electronically delivered by ${\tt LANDATA}^{@}$.

1275S POUND ROAD, CLYDE NORTH 3978 CITY OF CASEY

This certificate is issued in respect of a property identified above. VicRoads expressly disclaim liability for any loss or damage incurred by any person as a result of the Applicant incorrectly identifying the property concerned.

Date of issue: 9th June 2023

Telephone enquiries regarding content of certificate: 13 11 71

ROADS PROPERTY CERTIFICATE

The search results are as follows:

Dye and Durham Property level 20, 535 bourke street MELBOURNE 3000

Client Reference: 79927856 119071918

NO PROPOSALS. As at the 16th June 2023, VicRoads has no approved proposals requiring any part of the property described in your application. You are advised to check your local Council planning scheme regarding land use zoning of the property and surrounding area.

This certificate was prepared solely on the basis of the Applicant-supplied address described below, and electronically delivered by ${\tt LANDATA}^{@}$.

6081 BELLS ROAD, CLYDE NORTH 3978 CITY OF CASEY

This certificate is issued in respect of a property identified above. VicRoads expressly disclaim liability for any loss or damage incurred by any person as a result of the Applicant incorrectly identifying the property concerned.

Date of issue: 16th June 2023

Telephone enquiries regarding content of certificate: 13 11 71

ROADS PROPERTY CERTIFICATE

The search results are as follows:

Dye and Durham Property level 20, 535 bourke street MELBOURNE 3000

Client Reference: 79927856 119071918

NO PROPOSALS. As at the 16th June 2023, VicRoads has no approved proposals requiring any part of the property described in your application. You are advised to check your local Council planning scheme regarding land use zoning of the property and surrounding area.

This certificate was prepared solely on the basis of the Applicant-supplied address described below, and electronically delivered by ${\tt LANDATA}^{@}$.

2001S THOMPSONS ROAD, CLYDE NORTH 3978 CITY OF CASEY

This certificate is issued in respect of a property identified above. VicRoads expressly disclaim liability for any loss or damage incurred by any person as a result of the Applicant incorrectly identifying the property concerned.

Date of issue: 16th June 2023

Telephone enquiries regarding content of certificate: 13 11 71

EPA Priority Sites Register Extract



Client: Russell Kennedy Client Ref: 307372-00370 DX: 494 Melbourne

Certificate No: 79815907:118931467

Property Inquiry Details:

Street Address: 1275 POUND Road

Suburb: CLYDE NORTH

Map Reference: Melways Edition 39, Map No:131, Grid Letter: E, Grid Number: 11

Date of Search: 08/06/2023

Priority Sites Register Report:

A search of the Priority Sites Register for the above map reference, has indicated that this site is not listed on, and is not in the vicinity of a site listed on the Priority Sites Register at the date last notified by the EPA.

Priority Sites Register

Information as at 31 July 2021

The Priority Sites Register is updated monthly and the information on it may not be accurate, current or complete and may be subject to change without notice.

Land contaminated by former waste disposal, industrial and similar activities is frequently discovered during changes to land use - for example, from industrial to residential use. In most cases these can be managed at the time that the change of land use occurs. Some sites however, present a potential risk to human health or to the environment and must be dealt with as a priority. Such sites are typically subject to clean-up and/or management under FPA directions.

What are priority sites?

Priority Sites are sites for which EPA has issued a:

- Clean Up Notice pursuant to section 62A) of the Environment Protection Act 1970
- Pollution Abatement Notice pursuant to section 31A or 31B (relevant to land and/or groundwater) of the Environment Protection Act 1970
- Environment Action Notice pursuant to Section 274 of the Environment Protection Act 2017
- Site Management Order (related to land and groundwater) pursuant to Section 275 of the Environment Protection Act 2017
- Improvement Notice (related to land and groundwater) pursuant to Section 271 of the Environment Protection Act 2017
- Prohibition Notices (related to land and groundwater) pursuant to Section 272 of the Environment Protection Act 2017

On the occupier or controller of the site to require active management of these sites, or where EPA believes it is in the community interest to be notified of a potential contaminated site and this cannot be communicated by any other legislative means. Sites are removed from the Priority Sites Register once all conditions of a Notice have been complied with.

Typically these are sites where pollution of land and/or groundwater presents a potential risk to human health or to the environment. The condition of these sites is not compatible with the current or approved use of the site without active management to reduce the risk to human health and the environment. Such management can include clean up, monitoring and/or institutional controls.

The Priority Sites Register does not list all sites that are known to be contaminated in Victoria. A site should not be presumed to be free of contamination just because it does not appear on the Priority Sites Register. Persons intending to enter into property transactions should be aware that many properties may have been contaminated by past land uses and EPA ay not be aware of the presence of contamination. Council and other planning authorities hold information about previous land uses, and it is advisable that such sources of information should also be consulted.

The Environment Protection Authority does not warrant the accuracy or completeness of information in this Extract and any person using or relying upon such information does so on the basis that the Environment Protection Authority shall bear no responsibility or liability whatsoever for any errors, faults, defects or omissions in the information.

Users of this site accept all risks and responsibilities for losses, damages, costs and other consequences resulting directly or indirectly from use of this site and information from it.

To the maximum permitted by law, the EPA excludes all liability to any person directly or indirectly from using this site and information from it.

Further Information

Additional information is available from: **EPA Victoria** 200 Victoria Street, Carlton VIC 3053 1300 EPA VIC (1300 372 842) http://www.epa.vic.gov.au contact@epa.vic.gov.au

EPA Priority Sites Register Extract



Client: Russell Kennedy Client Ref: 307372-00370

DX: 494 Melbourne Certificate No: 79927856:119071924

Property Inquiry Details:

Street Address: 630S BELLS Road

Suburb: CLYDE NORTH

Map Reference: Melways Edition 39, Map No:131, Grid Letter: H, Grid Number: 11

Date of Search: 16/06/2023

Priority Sites Register Report:

A search of the Priority Sites Register for the above map reference, has indicated that this site is not listed on, and is not in the vicinity of a site listed on the Priority Sites Register at the date last notified by the EPA.

Priority Sites Register

Information as at 31 July 2021

The Priority Sites Register is updated monthly and the information on it may not be accurate, current or complete and may be subject to change without notice.

Land contaminated by former waste disposal, industrial and similar activities is frequently discovered during changes to land use - for example, from industrial to residential use. In most cases these can be managed at the time that the change of land use occurs. Some sites however, present a potential risk to human health or to the environment and must be dealt with as a priority. Such sites are typically subject to clean-up and/or management under FPA directions

What are priority sites?

Priority Sites are sites for which EPA has issued a:

- Clean Up Notice pursuant to section 62A) of the Environment Protection Act 1970
- Pollution Abatement Notice pursuant to section 31A or 31B (relevant to land and/or groundwater) of the Environment Protection Act 1970
- Environment Action Notice pursuant to Section 274 of the Environment Protection Act 2017
- Site Management Order (related to land and groundwater) pursuant to Section 275 of the Environment Protection Act 2017
- Improvement Notice (related to land and groundwater) pursuant to Section 271 of the Environment Protection Act 2017
- Prohibition Notices (related to land and groundwater) pursuant to Section 272 of the Environment Protection Act 2017

On the occupier or controller of the site to require active management of these sites, or where EPA believes it is in the community interest to be notified of a potential contaminated site and this cannot be communicated by any other legislative means. Sites are removed from the Priority Sites Register once all conditions of a Notice have been complied with.

Typically these are sites where pollution of land and/or groundwater presents a potential risk to human health or to the environment. The condition of these sites is not compatible with the current or approved use of the site without active management to reduce the risk to human health and the environment. Such management can include clean up, monitoring and/or institutional controls.

The Priority Sites Register does not list all sites that are known to be contaminated in Victoria. A site should not be presumed to be free of contamination just because it does not appear on the Priority Sites Register. Persons intending to enter into property transactions should be aware that many properties may have been contaminated by past land uses and EPA ay not be aware of the presence of contamination. Council and other planning authorities hold information about previous land uses, and it is advisable that such sources of information should also be consulted.

Disclaimer

The Environment Protection Authority does not warrant the accuracy or completeness of information in this Extract and any person using or relying upon such information does so on the basis that the Environment Protection Authority shall bear no responsibility or liability whatsoever for any errors, faults, defects or omissions in the information.

Users of this site accept all risks and responsibilities for losses, damages, costs and other consequences resulting directly or indirectly from use of this site and information from it.

To the maximum permitted by law, the EPA excludes all liability to any person directly or indirectly from using this site and information from it.

Further Information

Additional information is available from: EPA Victoria
200 Victoria Street, Carlton VIC 3053
1300 EPA VIC (1300 372 842)
http://www.epa.vic.gov.au
contact@epa.vic.gov.au

EPA Priority Sites Register Extract



Client: Russell Kennedy Client Ref: 307372-00370

DX: 494 Melbourne Certificate No: 79928013:119072056

Property Inquiry Details:

Street Address: 2001S THOMPSONS Road

Suburb: CLYDE NORTH

Map Reference: Melways Edition 39, Map No:131, Grid Letter: H, Grid Number: 12

Date of Search: 16/06/2023

Priority Sites Register Report:

A search of the Priority Sites Register for the above map reference, has indicated that this site is not listed on, and is not in the vicinity of a site listed on the Priority Sites Register at the date last notified by the EPA.

Priority Sites Register

Information as at 31 July 2021

The Priority Sites Register is updated monthly and the information on it may not be accurate, current or complete and may be subject to change without notice.

Land contaminated by former waste disposal, industrial and similar activities is frequently discovered during changes to land use - for example, from industrial to residential use. In most cases these can be managed at the time that the change of land use occurs. Some sites however, present a potential risk to human health or to the environment and must be dealt with as a priority. Such sites are typically subject to clean-up and/or management under FPA directions

What are priority sites?

Priority Sites are sites for which EPA has issued a:

- Clean Up Notice pursuant to section 62A) of the Environment Protection Act 1970
- Pollution Abatement Notice pursuant to section 31A or 31B (relevant to land and/or groundwater) of the Environment Protection Act 1970
- Environment Action Notice pursuant to Section 274 of the Environment Protection Act 2017
- Site Management Order (related to land and groundwater) pursuant to Section 275 of the Environment Protection Act 2017
- Improvement Notice (related to land and groundwater) pursuant to Section 271 of the Environment Protection Act 2017
- Prohibition Notices (related to land and groundwater) pursuant to Section 272 of the Environment Protection Act 2017

On the occupier or controller of the site to require active management of these sites, or where EPA believes it is in the community interest to be notified of a potential contaminated site and this cannot be communicated by any other legislative means. Sites are removed from the Priority Sites Register once all conditions of a Notice have been complied with.

Typically these are sites where pollution of land and/or groundwater presents a potential risk to human health or to the environment. The condition of these sites is not compatible with the current or approved use of the site without active management to reduce the risk to human health and the environment. Such management can include clean up, monitoring and/or institutional controls.

The Priority Sites Register does not list all sites that are known to be contaminated in Victoria. A site should not be presumed to be free of contamination just because it does not appear on the Priority Sites Register. Persons intending to enter into property transactions should be aware that many properties may have been contaminated by past land uses and EPA ay not be aware of the presence of contamination. Council and other planning authorities hold information about previous land uses, and it is advisable that such sources of information should also be consulted.

Disclaimer

The Environment Protection Authority does not warrant the accuracy or completeness of information in this Extract and any person using or relying upon such information does so on the basis that the Environment Protection Authority shall bear no responsibility or liability whatsoever for any errors, faults, defects or omissions in the information.

Users of this site accept all risks and responsibilities for losses, damages, costs and other consequences resulting directly or indirectly from use of this site and information from it.

To the maximum permitted by law, the EPA excludes all liability to any person directly or indirectly from using this site and information from it.

Further Information

Additional information is available from: EPA Victoria
200 Victoria Street, Carlton VIC 3053
1300 EPA VIC (1300 372 842)
http://www.epa.vic.gov.au
contact@epa.vic.gov.au



From www.planning.vic.gov.au at 08 June 2023 12:48 PM

PROPERTY DETAILS

Lot and Plan Number: Lot G PS812433

Address: 1275S POUND ROAD CLYDE NORTH 3978

Standard Parcel Identifier (SPI): G\PS812433

Local Government Area (Council): CASEY www.casey.vic.gov.au

Council Property Number: 170755

Planning Scheme - Casey Planning Scheme: Casey

Directory Reference: **Melway 131 E11**

UTILITIES STATE ELECTORATES

Rural Water Corporation: **Southern Rural Water** Legislative Council: **SOUTH-EASTERN METROPOLITAN**

Melbourne Water Retailer: South East Water Legislative Assembly: **BERWICK**

Melbourne Water: Inside drainage boundary

Power Distributor: **AUSNET OTHER**

Registered Aboriginal Party: Bunurong Land Council Aboriginal

Corporation

View location in VicPlan

Note

This land is in an area added to the Urban Growth Boundary after 2005. It may be subject to the Growth Area Infrastructure Contribution.

For more information about this project go to $\underline{\text{Victorian Planning Authority}}$

Copyright ® - State Government of Victoria
Disclaimer: This content is provided for information purposes only. No claim is made as to the accuracy or authenticity of the content. The Victorian Government does not accept any liability to any person for the information provided.

Read the full disclaimer at https://www.delwp.vic.gov.au/disclaimer

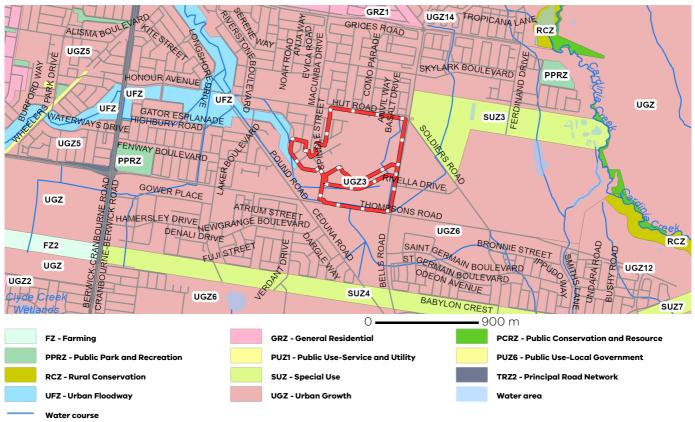
Notwithstanding this disclaimer, a vendor may rely on the information in this report for the purpose of a statement that land is in a bushfire prone area as required by section 32C (b) of the Sale of Land 1962 (Vic).



Planning Zones

URBAN GROWTH ZONE (UGZ) (CASEY)

URBAN GROWTH ZONE - SCHEDULE 3 (UGZ3) (CASEY)



Note: labels for zones may appear outside the actual zone - please compare the labels with the legend

Copyright ® - State Government of Victoria
Disclaimer: This content is provided for information purposes only. No claim is made as to the accuracy or authenticity of the content. The Victorian Government does not accept any liability to any person for the information provided.

Read the full disclaimer at https://www.delwp.vic.gov.au/disclaimer



Planning Overlays

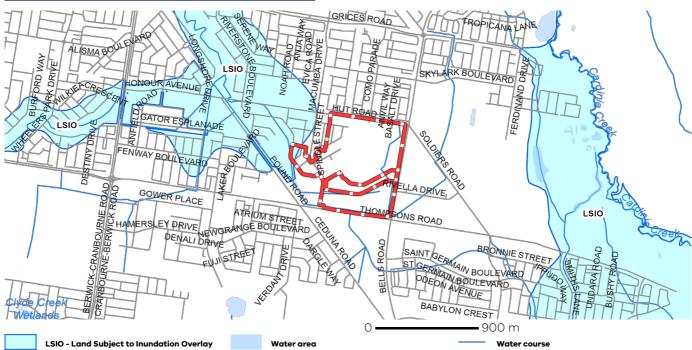
DEVELOPMENT CONTRIBUTIONS PLAN OVERLAY (DCPO) (CASEY)

DEVELOPMENT CONTRIBUTIONS PLAN OVERLAY - SCHEDULE 13 (DCPO13) (CASEY)



LAND SUBJECT TO INUNDATION OVERLAY (LSIO) (CASEY)

LAND SUBJECT TO INUNDATION OVERLAY SCHEDULE (LSIO) (CASEY)



Note: due to overlaps, some overlays may not be visible, and some colours may not match those in the legend

Copyright © - State Government of Victoria
Disclaimer: This content is provided for information purposes only. No claim is made as to the accuracy or authenticity of the content. The Victorian Government does not accept any liability to any person for the information provided.

Read the full disclaimer at https://www.delwp.vic.gov.au/disclaimer

Notwithstanding this disclaimer, a vendor may rely on the information in this report for the purpose of a statement that land is in a bushfire prone area as required by section 32C (b) of the Sale of Land 1962 (Vic).



Planning Overlays

OTHER OVERLAYS

Other overlays in the vicinity not directly affecting this land

ENVIRONMENTAL AUDIT OVERLAY (EAO) (CASEY)

ENVIRONMENTAL SIGNIFICANCE OVERLAY (ESO) (CASEY)

FLOODWAY OVERLAY (FO) (CARDINIA)

HERITAGE OVERLAY (HO) (CARDINIA)

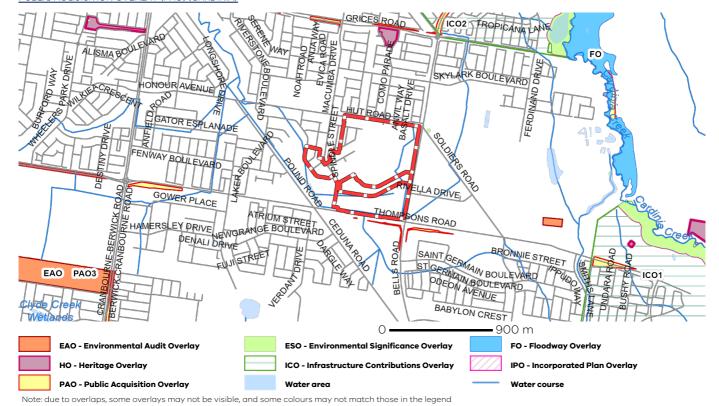
HERITAGE OVERLAY (HO) (CASEY)

INFRASTRUCTURE CONTRIBUTIONS OVERLAY (ICO) (CASEY)

INCORPORATED PLAN OVERLAY (IPO) (CASEY)

PUBLIC ACQUISITION OVERLAY (PAO) (CASEY)

PUBLIC ACQUISITION OVERLAY (PAO) (CARDINIA)



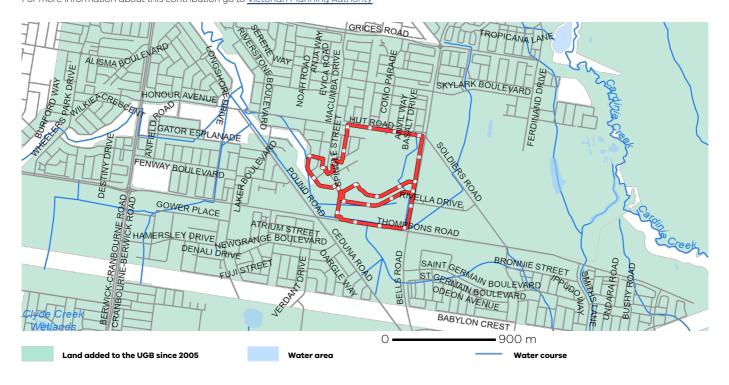
Copyright ® - State Government of Victoria
Disclaimer: This content is provided for information purposes only. No claim is made as to the accuracy or authenticity of the content. The Victorian Government does not accept any liability to any person for the information provided.

Read the full disclaimer at https://www.delwp.vic.gov.au/disclaimer



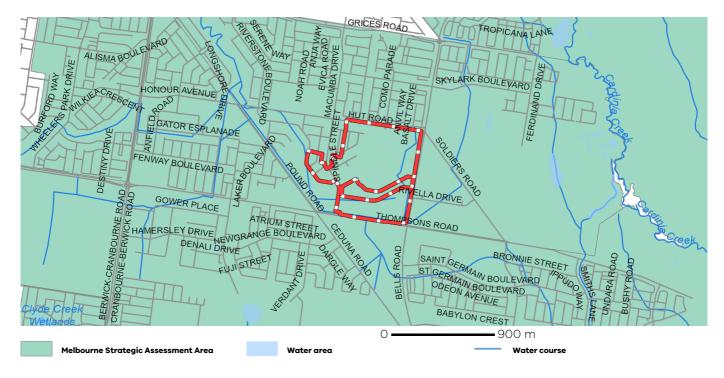
Growth Area Infrastructure Contribution

This parcel is in an area added to the Urban Growth Boundary after 2005. It may be subject to the Growth Area Infrastructure Contribution. For more information about this contribution go to Victorian Planning Authority



Melbourne Strategic Assessment

This parcel may be located within the Melbourne Strategic Assessment program area. Actions associated with urban development are subject to requirements of the Commonwealth Environment Protection and Biodiversity Conservation Act 1999. Follow the link for more details: $\underline{\text{https://nvim.delwp.vic.gov.au/BCS}}$



Copyright © - State Government of Victoria
Disclaimer: This content is provided for information purposes only. No claim is made as to the accuracy or authenticity of the content. The Victorian Government does not accept any liability to any person for the information provided.

Read the full disclaimer at https://www.delwp.vic.gov.au/disclaimer

Notwithstanding this disclaimer, a vendor may rely on the information in this report for the purpose of a statement that land is in a bushfire prone area as required by section 32C (b) of the Sale of Land 1962 (Vic).



Areas of Aboriginal Cultural Heritage Sensitivity

All or part of this parcel is an 'area of cultural heritage sensitivity'.

'Areas of cultural heritage sensitivity' are defined under the Aboriginal Heritage Regulations 2018, and include registered Aboriginal cultural heritage places and land form types that are generally regarded as more likely to contain Aboriginal cultural heritage.

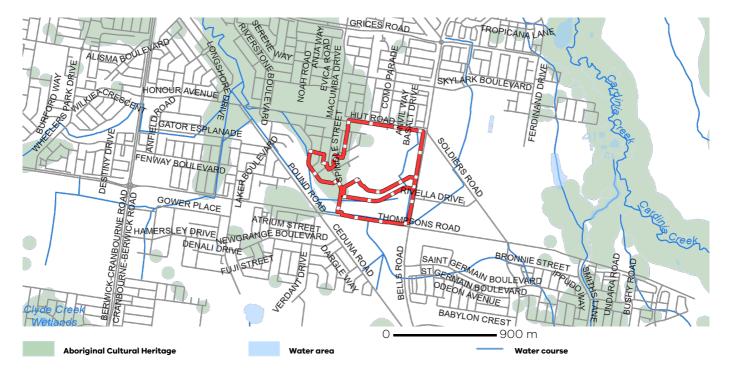
Under the Aboriginal Heritage Regulations 2018, 'areas of cultural heritage sensitivity' are one part of a two part trigger which require a 'cultural heritage management plan' be prepared where a listed 'high impact activity' is proposed.

If a significant land use change is proposed (for example, a subdivision into 3 or more lots), a cultural heritage management plan may be triggered. One or two dwellings, works ancillary to a dwelling, services to a dwelling, alteration of buildings and minor works are examples of works exempt from this requirement.

Under the Aboriginal Heritage Act 2006, where a cultural heritage management plan is required, planning permits, licences and work authorities cannot be issued unless the cultural heritage management plan has been approved for the activity.

For further information about whether a Cultural Heritage Management Plan is required go to http://www.aav.nrms.net.au/aavQuestion1.aspx

 $More\ information, including\ links\ to\ both\ the\ Aboriginal\ Heritage\ Act\ 2006\ and\ the\ Aboriginal\ Heritage\ Regulations\ 2018,$ can also be found here - https://www.aboriginalvictoria.vic.gov.au/aboriginal-heritage-legislation



Copyright © - State Government of Victoria
Disclaimer: This content is provided for information purposes only. No claim is made as to the accuracy or authenticity of the content. The Victorian Government does not accept any liability to any

Notwithstanding this disclaimer, a vendor may rely on the information in this report for the purpose of a statement that land is in a bushfire prone area as required by section 32C (b) of the Sale of Land 1962 (Vic).



Further Planning Information

Planning scheme data last updated on 7 June 2023.

A planning scheme sets out policies and requirements for the use, development and protection of land. This report provides information about the zone and overlay provisions that apply to the selected land. Information about the State and local policy, particular, general and operational provisions of the local planning scheme that may affect the use of this land can be obtained by contacting the local council or by visiting https://www.planning.vic.gov.au

This report is NOT a Planning Certificate issued pursuant to Section 199 of the Planning and Environment Act 1987. It does not include information about exhibited planning scheme amendments, or zonings that may abut the land. To obtain a Planning Certificate go to Titles and Property Certificates at Landata - https://www.landata.vic.gov.au

For details of surrounding properties, use this service to get the Reports for properties of interest.

To view planning zones, overlay and heritage information in an interactive format visit https://mapshare.maps.vic.gov.au/vicplan

For other information about planning in Victoria visit https://www.planning.vic.gov.au

Copyright ® - State Government of Victoria
Disclaimer: This content is provided for information purposes only. No claim is made as to the accuracy or authenticity of the content. The Victorian Government does not accept any liability to any person for the information provided.

Read the full disclaimer at https://www.delwp.vic.gov.au/disclaimer

Notwithstanding this disclaimer, a vendor may rely on the information in this report for the purpose of a statement that land is in a bushfire prone area as required by section 32C (b) of the Sale of Land 1962 (Vic).

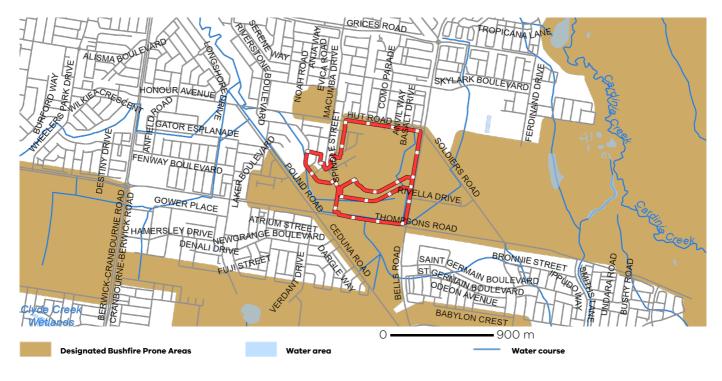


Designated Bushfire Prone Areas

This parcel is in a designated bushfire prone area. Special bushfire construction requirements apply to the part of the property mapped as a designated bushfire prone area (BPA). Planning provisions may apply.

Where part of the property is mapped as BPA, if no part of the building envelope or footprint falls within the BPA area, the BPA construction requirements

Note: the relevant building surveyor determines the need for compliance with the bushfire construction requirements.



Designated BPA are determined by the Minister for Planning following a detailed review process. The Building Regulations 2018, through adoption of the Building Code of Australia, apply bushfire protection standards for building works in designated BPA.

Designated BPA maps can be viewed on VicPlan at https://mapshare.vic.gov.au/vicplan/ or at the relevant local council.

Create a BPA definition plan in VicPlan to measure the BPA.

Information for lot owners building in the BPA is available at https://www.planning.vic.gov.au.

Further information about the building control system and building in bushfire prone areas can be found on the Victorian Building Authority website https://www.vba.vic.gov.au. Copies of the Building Act and Building Regulations are available from http://www.legislation.vic.gov.au. For Planning Scheme Provisions in bushfire areas visit https://www.planning.vic.gov.au

Copyright © - State Government of Victoria
Disclaimer: This content is provided for information purposes only. No claim is made as to the accuracy or authenticity of the content. The Victorian Government does not accept any liability to any



From www.planning.vic.gov.au at 15 June 2023 11:37 AM

PROPERTY DETAILS

Address: 630S BELLS ROAD CLYDE NORTH 3978

Lot B PS809748 Lot and Plan Number: Standard Parcel Identifier (SPI): B\PS809748

Local Government Area (Council): CASEY www.casev.vic.aov.au

Council Property Number: 181298

Planning Scheme - Casey Planning Scheme: Casey

Directory Reference: **Melway 131 H11**

UTILITIES STATE ELECTORATES

Rural Water Corporation: **Southern Rural Water** Legislative Council: **SOUTH-EASTERN METROPOLITAN**

Melbourne Water Retailer: South East Water Legislative Assembly: **BERWICK**

Melbourne Water: Inside drainage boundary

Power Distributor: **AUSNET OTHER**

Registered Aboriginal Party: Bunurong Land Council Aboriginal

Corporation

View location in VicPlan

Note

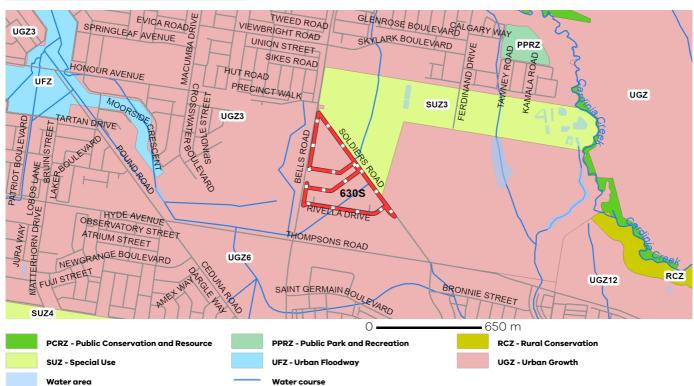
This land is in an area added to the Urban Growth Boundary after 2005. It may be subject to the Growth Area Infrastructure Contribution.

For more information about this project go to Victorian Planning Authority

Planning Zones

URBAN GROWTH ZONE (UGZ) (CASEY)

URBAN GROWTH ZONE - SCHEDULE 3 (UGZ3) (CASEY)



Note: labels for zones may appear outside the actual zone - please compare the labels with the legend.

Copyright © - State Government of Victoria
Disclaimer: This content is provided for information purposes only. No claim is made as to the accuracy or authenticity of the content. The Victorian Government does not accept any liability to any

Notwithstanding this disclaimer, a vendor may rely on the information in this report for the purpose of a statement that land is in a bushfire prone area as required by section 32C (b) of the Sale of Land 1962 (Vic).

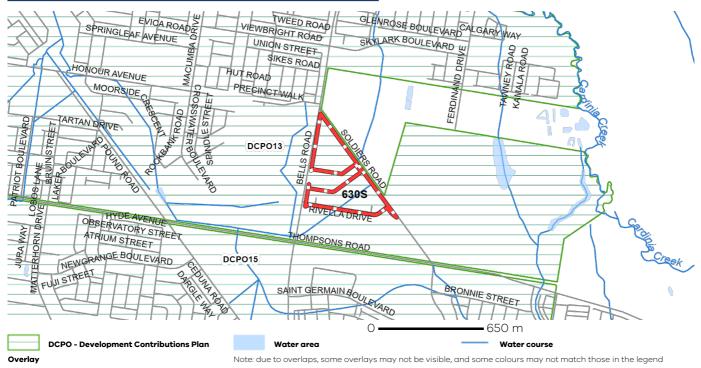
PLANNING PROPERTY REPORT: 630S BELLS ROAD CLYDE NORTH 3978



Planning Overlays

DEVELOPMENT CONTRIBUTIONS PLAN OVERLAY (DCPO) (CASEY)

DEVELOPMENT CONTRIBUTIONS PLAN OVERLAY - SCHEDULE 13 (DCPO13) (CASEY)



Copyright © - State Government of Victoria
Disclaimer: This content is provided for information purposes only. No claim is made as to the accuracy or authenticity of the content. The Victorian Government does not accept any liability to any person for the information provided.

Read the full disclaimer at https://www.delwp.vic.gov.au/disclaimer



OTHER OVERLAYS

Other overlays in the vicinity not directly affecting this land

ENVIRONMENTAL AUDIT OVERLAY (EAO) (CASEY)

ENVIRONMENTAL SIGNIFICANCE OVERLAY (ESO) (CASEY)

FLOODWAY OVERLAY (FO) (CARDINIA)

HERITAGE OVERLAY (HO) (CARDINIA)

HERITAGE OVERLAY (HO) (CASEY)

INFRASTRUCTURE CONTRIBUTIONS OVERLAY (ICO) (CASEY)

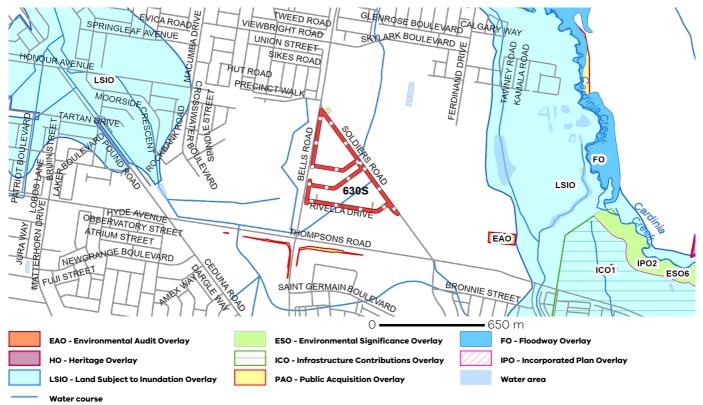
INCORPORATED PLAN OVERLAY (IPO) (CASEY)

LAND SUBJECT TO INUNDATION OVERLAY (LSIO) (CASEY)

LAND SUBJECT TO INUNDATION OVERLAY (LSIO) (CARDINIA)

PUBLIC ACQUISITION OVERLAY (PAO) (CASEY)

PUBLIC ACQUISITION OVERLAY (PAO) (CARDINIA)



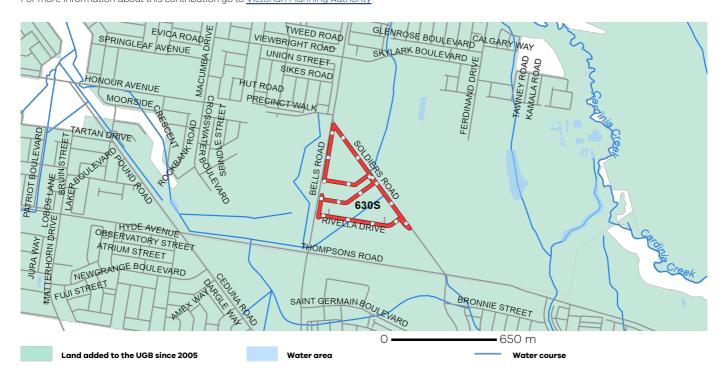
Note: due to overlaps, some overlays may not be visible, and some colours may not match those in the legend

Copyright © - State Government of Victoria
Disclaimer: This content is provided for information purposes only. No claim is made as to the accuracy or authenticity of the content. The Victorian Government does not accept any liability to any



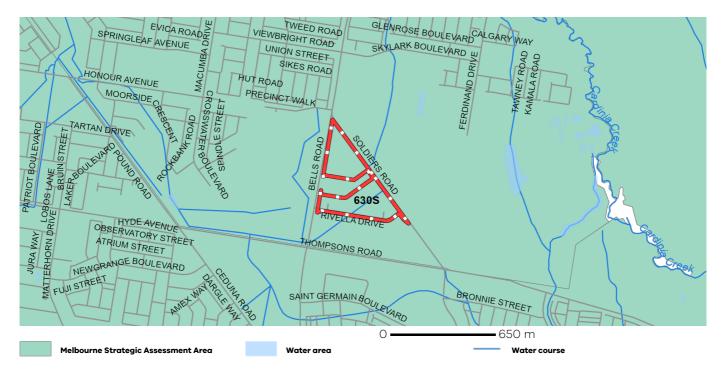
Growth Area Infrastructure Contribution

This property is in an area added to the Urban Growth Boundary after 2005. It may be subject to the Growth Area Infrastructure Contribution. For more information about this contribution go to Victorian Planning Authority



Melbourne Strategic Assessment

This property may be located within the Melbourne Strategic Assessment program area. Actions associated with urban development are subject to requirements of the Commonwealth Environment Protection and Biodiversity Conservation Act 1999. Follow the link for more details: https://nvim.delwp.vic.gov.au/BCS



Copyright © - State Government of Victoria
Disclaimer: This content is provided for information purposes only. No claim is made as to the accuracy or authenticity of the content. The Victorian Government does not accept any liability to any person for the information provided.

Read the full disclaimer at https://www.delwp.vic.gov.au/disclaimer

Notwithstanding this disclaimer, a vendor may rely on the information in this report for the purpose of a statement that land is in a bushfire prone area as required by section 32C (b) of the Sale of Land 1962 (Vic).

PLANNING PROPERTY REPORT: 630S BELLS ROAD CLYDE NORTH 3978



Further Planning Information

Planning scheme data last updated on 8 June 2023.

A planning scheme sets out policies and requirements for the use, development and protection of land. This report provides information about the zone and overlay provisions that apply to the selected land. Information about the State and local policy, particular, general and operational provisions of the local planning scheme that may affect the use of this land can be obtained by contacting the local council or by visiting https://www.planning.vic.gov.au

This report is NOT a Planning Certificate issued pursuant to Section 199 of the Planning and Environment Act 1987. It does not include information about exhibited planning scheme amendments, or zonings that may abut the land. To obtain a Planning Certificate go to Titles and Property Certificates at Landata - https://www.landata.vic.gov.au

For details of surrounding properties, use this service to get the Reports for properties of interest.

To view planning zones, overlay and heritage information in an interactive format visit https://mapshare.maps.vic.gov.au/vicplan

For other information about planning in Victoria visit https://www.planning.vic.gov.au

Copyright ® - State Government of Victoria
Disclaimer: This content is provided for information purposes only. No claim is made as to the accuracy or authenticity of the content. The Victorian Government does not accept any liability to any person for the information provided.

Read the full disclaimer at https://www.delwp.vic.gov.au/disclaimer

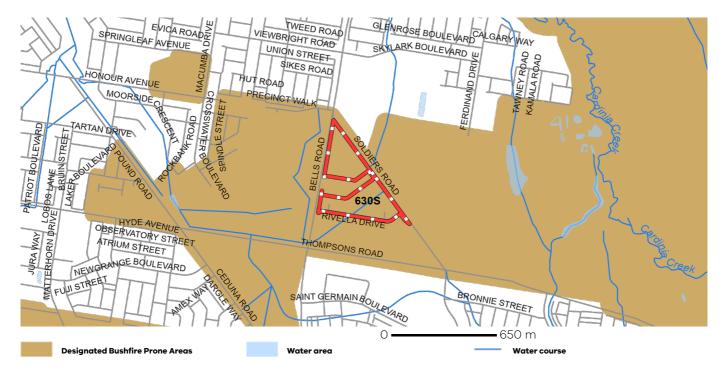


Designated Bushfire Prone Areas

This property is in a designated bushfire prone area. Special bushfire construction requirements apply to the part of the property mapped as a designated bushfire prone area (BPA). Planning provisions may apply.

Where part of the property is mapped as BPA, if no part of the building envelope or footprint falls within the BPA area, the BPA construction requirements

Note: the relevant building surveyor determines the need for compliance with the bushfire construction requirements.



Designated BPA are determined by the Minister for Planning following a detailed review process. The Building Regulations 2018, through adoption of the Building Code of Australia, apply bushfire protection standards for building works in designated BPA.

Designated BPA maps can be viewed on VicPlan at https://mapshare.vic.gov.au/vicplan/ or at the relevant local council.

Create a BPA definition plan in VicPlan to measure the BPA.

Information for lot owners building in the BPA is available at https://www.planning.vic.gov.au.

Further information about the building control system and building in bushfire prone areas can be found on the Victorian Building Authority website https://www.vba.vic.gov.au. Copies of the Building Act and Building Regulations are available from http://www.legislation.vic.gov.au. For Planning Scheme Provisions in bushfire areas visit https://www.planning.vic.gov.au

Copyright © - State Government of Victoria
Disclaimer: This content is provided for information purposes only. No claim is made as to the accuracy or authenticity of the content. The Victorian Government does not accept any liability to any



From www.planning.vic.gov.au at 15 June 2023 11:39 AM

PROPERTY DETAILS

Address: 2001S THOMPSONS ROAD CLYDE NORTH 3978

Lot and Plan Number: Lot C PS809748 Standard Parcel Identifier (SPI): C\PS809748

Local Government Area (Council): CASEY www.casev.vic.aov.au

Council Property Number: 174301

Planning Scheme - Casey Planning Scheme: Casey

Directory Reference: **Melway 131 H12**

UTILITIES STATE ELECTORATES

Rural Water Corporation: **Southern Rural Water** Legislative Council: **SOUTH-EASTERN METROPOLITAN**

Legislative Assembly: Melbourne Water Retailer: South East Water **BERWICK**

Melbourne Water: Inside drainage boundary

Power Distributor: **AUSNET OTHER**

Registered Aboriginal Party: Bunurong Land Council Aboriginal

Corporation

View location in VicPlan

Note

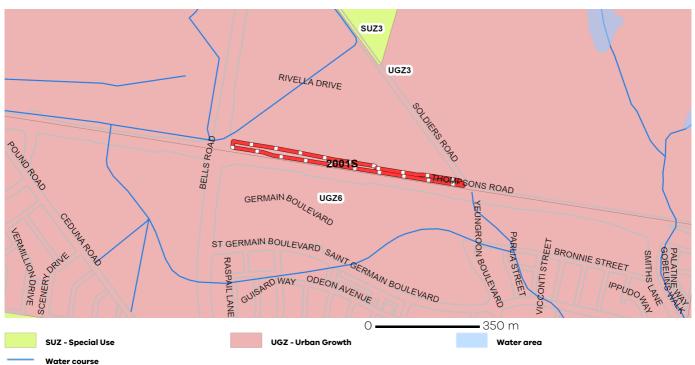
This land is in an area added to the Urban Growth Boundary after 2005. It may be subject to the Growth Area Infrastructure Contribution.

For more information about this project go to Victorian Planning Authority

Planning Zones

URBAN GROWTH ZONE (UGZ)

URBAN GROWTH ZONE - SCHEDULE 3 (UGZ3)



Note: labels for zones may appear outside the actual zone - please compare the labels with the legend

Copyright ® - State Government of Victoria
Disclaimer: This content is provided for information purposes only. No claim is made as to the accuracy or authenticity of the content. The Victorian Government does not accept any liability to any person for the information provided.

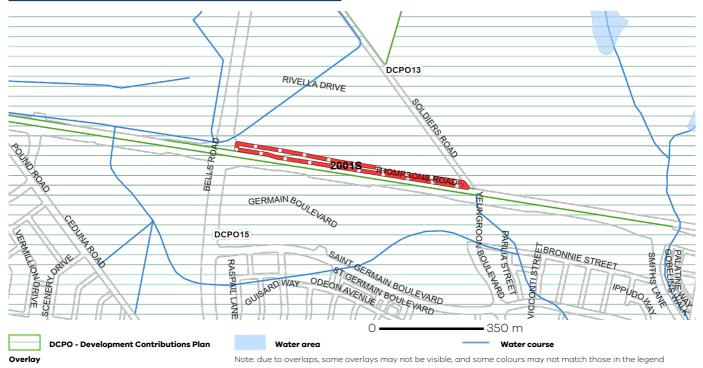
Read the full disclaimer at https://www.delwp.vic.gov.au/disclaimer



Planning Overlays

DEVELOPMENT CONTRIBUTIONS PLAN OVERLAY (DCPO)

DEVELOPMENT CONTRIBUTIONS PLAN OVERLAY - SCHEDULE 13 (DCPO13)



OTHER OVERLAYS

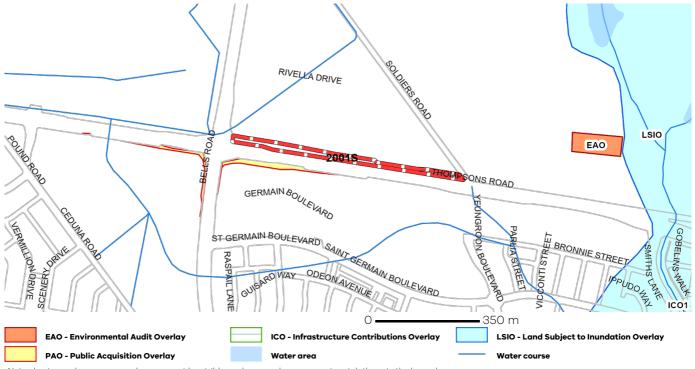
Other overlays in the vicinity not directly affecting this land

ENVIRONMENTAL AUDIT OVERLAY (EAO)

INFRASTRUCTURE CONTRIBUTIONS OVERLAY (ICO)

LAND SUBJECT TO INUNDATION OVERLAY (LSIO)

PUBLIC ACQUISITION OVERLAY (PAO)



Note: due to overlaps, some overlays may not be visible, and some colours may not match those in the legend

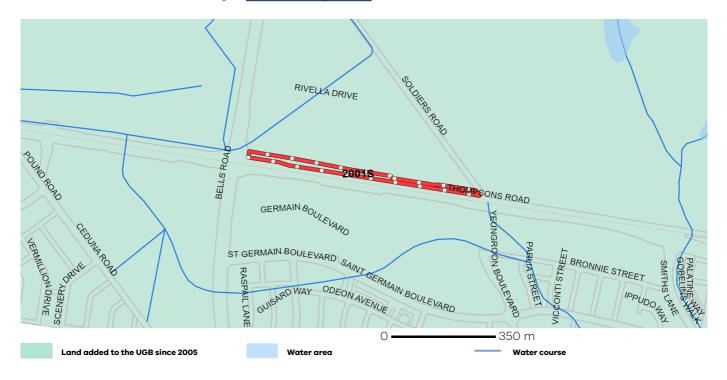
Copyright ® - State Government of Victoria
Disclaimer: This content is provided for information purposes only. No claim is made as to the accuracy or authenticity of the content. The Victorian Government does not accept any liability to any person for the information provided.

Read the full disclaimer at https://www.delwp.vic.gov.au/disclaimer



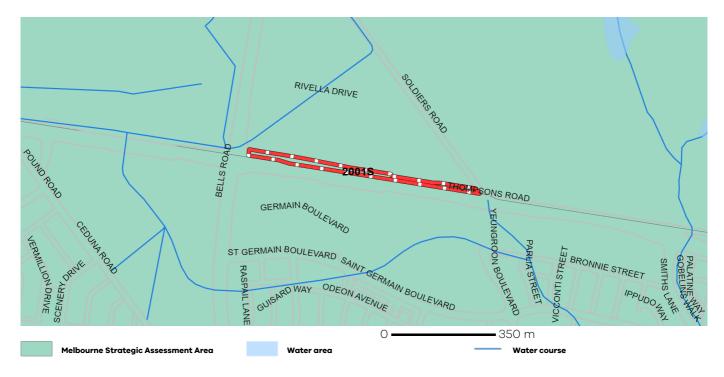
Growth Area Infrastructure Contribution

This property is in an area added to the Urban Growth Boundary after 2005. It may be subject to the Growth Area Infrastructure Contribution. For more information about this contribution go to Victorian Planning Authority



Melbourne Strategic Assessment

This property may be located within the Melbourne Strategic Assessment program area. Actions associated with urban development are subject to requirements of the Commonwealth Environment Protection and Biodiversity Conservation Act 1999. Follow the link for more details: https://nvim.delwp.vic.gov.au/BCS



Copyright © - State Government of Victoria
Disclaimer: This content is provided for information purposes only. No claim is made as to the accuracy or authenticity of the content. The Victorian Government does not accept any liability to any person for the information provided.

Read the full disclaimer at https://www.delwp.vic.gov.au/disclaimer



Further Planning Information

Planning scheme data last updated on 8 June 2023.

A planning scheme sets out policies and requirements for the use, development and protection of land. This report provides information about the zone and overlay provisions that apply to the selected land. Information about the State and local policy, particular, general and operational provisions of the local planning scheme that may affect the use of this land can be obtained by contacting the local council or by visiting https://www.planning.vic.gov.au

This report is NOT a Planning Certificate issued pursuant to Section 199 of the Planning and Environment Act 1987. It does not include information about exhibited planning scheme amendments, or zonings that may abut the land. To obtain a Planning Certificate go to Titles and Property Certificates at Landata - https://www.landata.vic.gov.au

For details of surrounding properties, use this service to get the Reports for properties of interest.

To view planning zones, overlay and heritage information in an interactive format visit https://mapshare.maps.vic.gov.au/vicplan

For other information about planning in Victoria visit https://www.planning.vic.gov.au

Copyright ® - State Government of Victoria
Disclaimer: This content is provided for information purposes only. No claim is made as to the accuracy or authenticity of the content. The Victorian Government does not accept any liability to any person for the information provided.

Read the full disclaimer at https://www.delwp.vic.gov.au/disclaimer

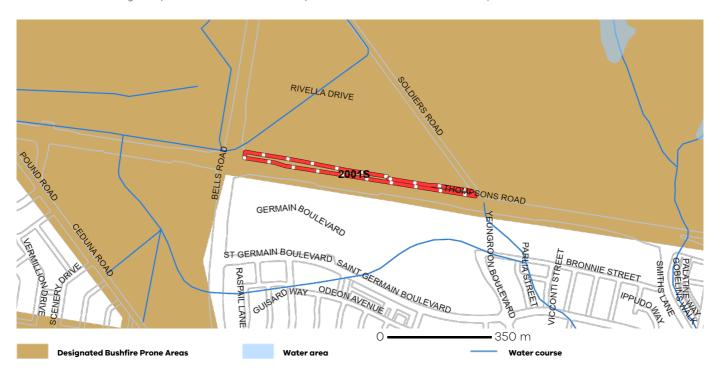


Designated Bushfire Prone Areas

This property is in a designated bushfire prone area. Special bushfire construction requirements apply to the part of the property mapped as a designated bushfire prone area (BPA). Planning provisions may apply.

Where part of the property is mapped as BPA, if no part of the building envelope or footprint falls within the BPA area, the BPA construction requirements do not apply.

Note: the relevant building surveyor determines the need for compliance with the bushfire construction requirements.



Designated BPA are determined by the Minister for Planning following a detailed review process. The Building Regulations 2018, through adoption of the Building Code of Australia, apply bushfire protection standards for building works in designated BPA.

Designated BPA maps can be viewed on VicPlan at https://mapshare.vic.gov.au/vicplan/ or at the relevant local council.

Create a BPA definition plan in VicPlan to measure the BPA.

Information for lot owners building in the BPA is available at https://www.planning.vic.gov.au.

Further information about the building control system and building in bushfire prone areas can be found on the Victorian Building Authority website https://www.vba.vic.gov.au. Copies of the Building Act and Building Regulations are available from http://www.legislation.vic.gov.au. For Planning Scheme Provisions in bushfire areas visit https://www.planning.vic.gov.au

Copyright © - State Government of Victoria
Disclaimer: This content is provided for information purposes only. No claim is made as to the accuracy or authenticity of the content. The Victorian Government does not accept any liability to any person for the information provided.

Read the full disclaimer at https://www.delwp.vic.gov.au/disclaimer



Russell Kennedy via Dye & Durham Property Pty Ltd LEVEL 20 535 BOURKE STREET, MELBOURNE VIC 3000

CERTIFICATE

Pursuant to Section 90 of the Catchment and Land Protection Act 1994

YOUR REF: CERTIFICATE NO: **65171367-021-1**

This Certificate is issued for the following property:

1275S POUND ROAD CLYDE NORTH

PROPERTY DESCRIPTION: Lot/Plan: Lot G PS807039Y

Crown description: Not available

Volume/Folio or Book/Memorial: 12387/695

Directory reference: Melways 131C10

Yes/No

1. A regional catchment strategy applies to the land.

2. The land is in a special area.

3. A special area plan applies to the land.

4. A land use condition applies to the land.

5. A land management notice is in force in relation to the land.

6. A copy of the land management notice is attached.

NO

NO

NO

NO

By Authority

Secretary to the Department of Environment, Land, Water & Planning

DATED: 13 July 2022





<u> ԿՈՈՈՈՈՈՈՈՈՈ</u>

THE TRUSTEE FOR NATALIE MONDOUS FAMILY TRUST
1B / 4 ROCKLEA DRIVE
PORT MELBOURNE VIC 3207

Our reference: 7128407266163

Phone: 13 28 66

7 April 2022

Your foreign resident capital gains withholding clearance certificate

- > Purchasers are not required to withhold and pay an amount
- > Provide a copy to the purchaser and retain a copy for your records

Hello,

We have decided that purchasers are not required to withhold and pay an amount. Your certificate is below:

Notice number	2410647965879
Vendor name	FRONTLINK PTY LTD as trustee for THE TRUSTEE FOR NATALIE MONDOUS FAMILY TRUST
Clearance Certificate Period	5 April 2022 to 5 April 2023

The Commissioner may withdraw this clearance certificate at any time if we obtain further information indicating you are a foreign resident.

Yours faithfully, Emma Rosenzweig Deputy Commissioner of Taxation

NEED HELP

Learn more about foreign resident capital gains withholding at ato.gov.au/FRCGW

CONTACT US

In Australia? Phone us on 13 28 66

If you're calling from overseas, phone **+61 2 6216 1111** and ask for **13 28 66** between 8:00am and 5:00pm Australian Eastern Standard time, Monday to Friday.

Victorian Aboriginal Heritage Register – Advice as to the existence of records in relation to a nominated area of land.

Reference Number:			
28903			
SECTION 1 – Applica	ant Information		
Name of applicant:			
Mr SAIG Property			
Organisation:			
SAI Global			
Postal address:			
PO BOX 447 SOUTHBAI	NK, VIC 3006		
SOUTHBANK			
VIC 3006	Casail address:	Customer Deference No	
Telephone number:	Email address: epropertysupport@saiglobal.com	Customer Reference No. 66336059:101237862	
1300 730 000	eproperty-apport@saiglobal.com	00000009.101207002	
SECTION 2 – Land D	Description (as provided by the ap	plicant)	
Subdivisional References	s (Lot / Plan):		
1/TP392956D			
Crown References:			
T: (1 D () () () ()	(E.E.)		
Title References (Volume	e / Folio) :		
4024/689 Street Address:			
1275 POUND Road			
CLYDE NORTH VIC 397	8		
OLIBE NORTH VIO 307	-		
Other description:			
Directory Reference:	Directory:		
Birectory reference.	VicRoads		
	0.0000000000000000000000000000000000000		
SECTION 3 – Regist			
Are there any registered Please see attached Abo	Aboriginal Places or Objects on the n	ominated area of land?	Yes
	s of cultural heritage sensitivity assoc	iated with the nominated area of	
land? (See over).	, , , , , , , , , , , , , , , , , , , ,		Yes
Does the Register contain relation to the nominat	n a record of a notified place (ie a pla ed area of land?	ce reported but not yet inspected)	No
Does a stop order exist in	n relation to any part of the nominated	d area of land?	No
Does an interim or ongoi area of land?	ng protection declaration exist in relat	ion to any part of the nominated	No
	agreement or Aboriginal cultural heritant of the nominated area of land?	age land management agreement	No
O'd		D-1 00/E-1/0001	

Signed: Date: 08/Feb/2021

Oona Phillips Senior Heritage Registrar Aboriginal Victoria

SECTION 4 - Terms & Conditions

Terminology

In these terms and conditions, the expressions "we", "us" and "our" are a reference to the Government of the State of Victoria, acting through Aboriginal Victoria, an agency of the Department of Premier and Cabinet.

Advice provided from the Register

Access to the information requested from the Register in the "Application for advice as to the existence of records in relation to a nominated area of land" form (the "Form") is subject to the discretion of the Secretary and the requirements of the Act.

The absence of records on the Register for a nominated area of land does not necessarily mean that the area is devoid of Aboriginal cultural heritage values. Applicants should be aware of the provisions of s.17 and s.24 of the Aboriginal Heritage Act 2006, which require the reporting of Aboriginal remains, Aboriginal places and objects discovered in Victoria. Applicants should also be aware that it is an offence under the Aboriginal Heritage Act 2006 to harm Aboriginal cultural heritage, for which significant penalties apply. This advice does not abrogate any requirement to prepare a Cultural Heritage Management Plan under the Aboriginal Heritage Act 2006.

Specific conditions of advice provided from the Register for an application under s.147

The Secretary, Department of Premier and Cabinet may refuse to provide any information to the Applicant if the provision of the information would be likely to endanger Aboriginal cultural heritage (refer to s.147 (4) of the Act).

Use of information

Information provided to the Applicant from the Register as a result of this application and for the land described in Section 2 ("Information") may only be used for the purposes nominated by the Applicant in the Form (and for no other purposes). The Information may not be on-sold or rebadged without our written permission.

Documents to be lodged with Registrar

Two copies (one of which must be in digital format) of any article, publication, report or thesis which relies on any Information provided to the Applicant must be lodged with the Registrar as soon as practicable after their completion.

Acknowledgment of source of Information

We must be acknowledged in any article, publication, report or thesis (including a newspaper article or display) which incorporates or refers to material supplied from the Register.

Copyright

We retain copyright in all materials for which legal title of the relevant organisation is clear. Apart from fair dealing for the purposes of private study, research, criticism or review, as permitted under the copyright legislation, and apart from uses specifically authorised by these terms and conditions, no part may be reproduced or reused for any commercial purposes whatsoever.

Specifically, and other than for the purposes of and subject to the conditions prescribed in the *Copyright Act* 1968 (Cth), you may not in any form or by any means adapt, reproduce, store, create derivative works, distribute, print, display, perform, publish or commercialise the Information without our written permission.

Disclaimer

The Information is provided for information purposes only. Except as expressly stated to the contrary, no claim is made as to the accuracy or authenticity of its content. The Information is provided on the basis that any persons having access to it undertake responsibility for assessing the relevance and accuracy of its content. We do not accept responsibility for any loss or damage, however caused (including through negligence) which you may directly or indirectly suffer in connection with your use of the Information, nor do we accept any responsibility for any such loss arising out of your use or reliance (or any other person's use or reliance) on the Information.

The disclaimer set out in these terms and conditions is not affected or modified by any of the other terms and conditions in these Terms and Conditions. Nevertheless, our disclaimer does not attempt to purport to exclude liability in relation to any term implied by law which cannot be lawfully excluded.

Indemnity

You agree to indemnify and hold us, our agents and employees, harmless from any claim or demand, made by any third party due to, or arising out of or in connection with, your breach of these terms and conditions, or your infringement of any rights of a third party, or the provision of any information to a third party.

Governing Law

These terms and conditions are governed by the laws in force in the State of Victoria, Australia.

Third Party Disclosure

Where the information obtained from the Register is provided to a third party, details of the above Terms and Conditions must also be provided.

Areas of Cultural Heritage Sensitivity

You can find out more about 'areas of Aboriginal Cultural Heritage Sensitivity' including maps showing these areas. at

https://w.www.vic.gov.au/aboriginal victoria/heritage/planning-and-heritage-management-processes/planning-and-development-of-land.html

1275 POUND ROAD CLYDE NORTH

Registered Aboriginal Heritage Places

	Component					
Place Number	Name	Number		Type		
7921-1038	THOMPSON RD 1	7921-1038-1	Artefact Scatter			
7921-1175	CLYDE NORTH PRECINCT STRUCTURE PLAN 6	7921-1175-1	Artefact Scatter			
7921-1176	CLYDE NORTH PRECINCT STRUCTURE PLAN 7	7921-1176-1	Artefact Scatter			

Total Components 3
Total Registered Places 3



Produced by Aboriginal Victoria

08/02/2021 Page No 1 of 1

Growth Areas Infrastructure Contribution (GAIC)

Certificate of Estimate



Certificate ID: 17272

Issue date: 09 June 2023

PART 1 - DETAILS OF APPLICANT

Russell Kennedy

C/O Dye & Durham

PART 2 - LAND DETAILS

Land Address: 1275 Pound Road

Clyde North 3978

Details of land:

Lot/Plan Lot G / PS 812433Q

Vol/Fol 12448 / 793

Municipality Casey
Land type: Type A
Land area: 52.27 ha

PART 3 – GROWTH AREAS INFRASTRUCTURE CONTRIBUTION LIABILITY STATUS

This land is presently subject to a Staged Payment Approval. The Growth Areas Infrastructure Contribution amount as at the date displayed on this certificate is \$4,837,799.08 (Including interest)

Note – this liability is subject to indexation and/or interest in accordance with section 201SMA of the Planning and Environment Act 1987.

PART 4 - CERTIFICATION

The information in this certificate relates only to the matters affecting the land detailed above and matters relevant to the Growth Areas Infrastructure Contribution (GAIC) amount as at the date of issue of the certificate. If there has been a change to any of the matters affecting the property or relevant to the Growth Areas Infrastructure Contribution amount, the information contained in this certificate is no longer valid and it may be advisable to apply for an updated certificate. **NB:** This certificate is for information purposes only and is **not** a notice of assessment for the purposes of the *Taxation Administration Act 1997*.

Paul Broderick Commissioner of State Revenue

Notes

General

- The GAIC is a contribution on certain land in the growth areas of metropolitan Melbourne (see details at www.sro.vic.gov.au).
- GAIC is calculated per hectare.
- The liability to pay the GAIC only arises upon the first occurrence of a GAIC event i.e. the issuing of a statement of compliance, the making of an application for a building permit for substantive building works or a dutiable transaction relating to the land.

Certificate of Estimate

This shows the amount of GAIC that:

- is due and unpaid,
- has been deferred,
- is subject to a staged payment approval,
- is affected by a work-in-kind agreement, or
- the potential amount of GAIC if the proposed GAIC event were to occur in the financial year of the issue of this certificate in respect of the land (certificate year).
- If a GAIC event is proposed to occur in a financial year for which the GAIC
 rates are not yet published, the potential GAIC amount on the GAIC
 certificate is calculated based on the GAIC rates of the certificate year. The
 GAIC amount is an estimate only and an updated GAIC certificate should
 be applied for when the new GAIC rates are published.
- A current GAIC certificate is to be attached to the vendor's statement in accordance with s 32(3)(f) of the Sale of Land Act 1962.

GAIC rates

- For 2022-23, the GAIC rate for type A land is \$103,260 per hectare. The rate for type B-1, B-2 and C land is \$122,660 per hectare.
- For each subsequent financial year, the GAIC rates per hectare are indexed based on the Consumer Price Index for Melbourne.
- GAIC rates are published before 1 June of the preceding financial year. Current GAIC rates are published on the State Revenue Office website www.sro.vic.gov.au.

Certificate Number

- The number is on the top right corner on the front of this certificate.
- Quoting this number will give you access to information about this certificate and enable you to enquire about your application by phone.
- You should quote the Certificate Number on any written correspondence.

This certificate is for information purposes only and is not a notice of assessment for the purposes of the *Taxation Administration Act 1997*.

For more GAIC information please contact the State Revenue Office

By Mail State Revenue Office, GPO Box 1641, MELBOURNE VIC 3001	Internet Email Phone	www.sro.vic.gov.au gaic@sro.vic.gov.au 13 21 61 (local call cost)
Victorian Planning Authority – GAIC enquiries Mail Victorian Planning Authority, Level 25, 35 Collins Street, MELBOURNE VIC 3000	Internet Email Phone Fax	www.vpa.vic.gov.au info@vpa.vic.gov.au 03 9651 9600 03 9651 9623





Notice Number 21-0050

Reference Number CF/21/319

In accordance with Section 201SR(4) of the *Planning and Environment Act 1987*, the Victorian Planning Authority, under delegation from the Minister for Planning, has approved this Growth Areas Infrastructure Contribution (GAIC) staged payment arrangement.

GROWTH AREAS INFRASTRUCTURE CONTRIBUTION (GAIC)

NOTICE OF APPROVAL OF STAGED PAYMENT ARRANGEMENT

A. APPLICANT DETAILS

Owner's name

Frontlink Pty Ltd ACN 074 034 496

Postal address

c/- 9/484 St Kilda Road Melbourne VIC 3004

Contact details for enquiries

Kathryn Elleman Russell Kennedy Lawyers 9609 1633 kelleman@rk.com.au

B. PROPERTY DETAILS

Full description of whole of the land on which GAIC is imposed

1275S Pound Road Clyde North

	Lot	Subdivision plan	Municipality	Precinct structure plan	Total area of property	
1 TP392956D		TP392956D	Casey	Clyde North	135.17414ha	
Volume Folio		Folio	Description	GAIC land type	GAIC area of property	
	04024	689	CP-59 (part) P-Cranbourne	A	96.00574ha	

C. GAIC TRANSACTION DETAILS

GAIC event (Statement of Compliance PS809748G)*



*future event (SPA subject to confirmation by SRO of status of secondary school subdivision)

GAIC liability (2021-22 financial year rate)

\$9,602,494.11

VICTORIA

D. SCHEDULE OF GAIC STAGED PAYMENT ARRANGEMENT

SPA payment	Estate	Non SPA	SPA area	SPA area	SPA	SPA	SOC	Payment due
(no)	(stage)	(ha)	(ha)	(%)	(%)	(\$)	expected	(date)
section 35	1B (PS846738A)	4.01007	-	-	-	-	-	-
"	1G (PS846748W)	4.34996	-	-	-	-	-	-
"	1H (PS846749U)	4.95902	-	-	-	-	-	-
"	1C (PS804776D)	3.88402	-	-	-	-	-	-
"	1D (PS807036F)	4.13449	-	-	-	-	-	-
"	1E (PS807038B)	1.50321	-	-	-	-	-	-
"	1F (PS807039Y)	3.03134	-	-	-	-	-	-
excluded school	1A (PS746170N)	5.38213	-	-	-	-	-	-
	1 (PS809748G)	0.32477	5.54838	5.78			31/03/2022	
	2 (PS809749E)	-	3.30491	3.44			30/04/2022	
	3 (PS809750V)	-	2.58385	2.69			30/05/2022	
	15	-	2.36627	2.46			31/07/2022	
1	5	-	3.20077	3.33	30.97	2 973 855.66	31/10/2022	30/06/2022
l I	7	-	2.81988	2.94	30.91	2 973 033.00	31/03/2023	30/00/2022
	26	-	0.61132	0.64			30/04/2023	
	4	-	2.32332	2.42			30/06/2023	
	8	-	3.17423	3.31			31/10/2023	
	6	7.54624	3.79968	3.96			28/02/2024	
2	14	-	4.61910	4.81	4.81	462 002.38	31/03/2025	30/06/2025
3	16	0.01770	3.06417	3.19	3.19	306 478.28	30/07/2025	30/06/2026
4	18	-	3.74012	3.90	3.90	374 086.80	30/11/2025	30/06/2026
5	10	-	1.79614	1.87	1.87	179 649.92	30/03/2026	30/06/2026
6	9	-	3.53061	3.68	3.68	353 131.61	30/07/2026	30/06/2027
7	11	-	2.40569	2.51	2.51	240 617.11	30/11/2026	30/06/2027
8	17	0.00550	2.71254	2.83	2.83	271 308.25	31/03/2027	30/06/2027
9	12	-	3.38217	3.52	3.52	338 284.64	31/07/2027	30/06/2028
10	13	-	3.28188	3.42	3.42	328 253.64	30/11/2027	30/06/2028
11	20	0.01995	3.21594	3.35	3.35	321 658.32	30/03/2028	30/06/2028
12	19	-	2.21053	2.30	2.30	221 097.21	31/07/2028	30/06/2029
13	21	-	4.92694	5.13	5.13	492 792.54	30/11/2028	30/06/2029
14	23	-	3.07343	3.20	3.20	307 404.47	31/03/2029	30/06/2029
15	22	-	3.24036	3.38	3.38	324 100.81	31/07/2029	30/06/2030
16	25	-	0.92397	0.96	0.96	92 415.48	31/07/2029	30/06/2030
17	24	-	20.14954	20.99	20.99	2 015 356.99	31/07/2029	30/06/2030
	135.17414	39.16840	96.00574	100.00	100.00	9 602 494.11		

Any other conditions:

The GAIC notice on any title will not be removed until the GAIC liability including accrued interest applicable to that title is fully paid.

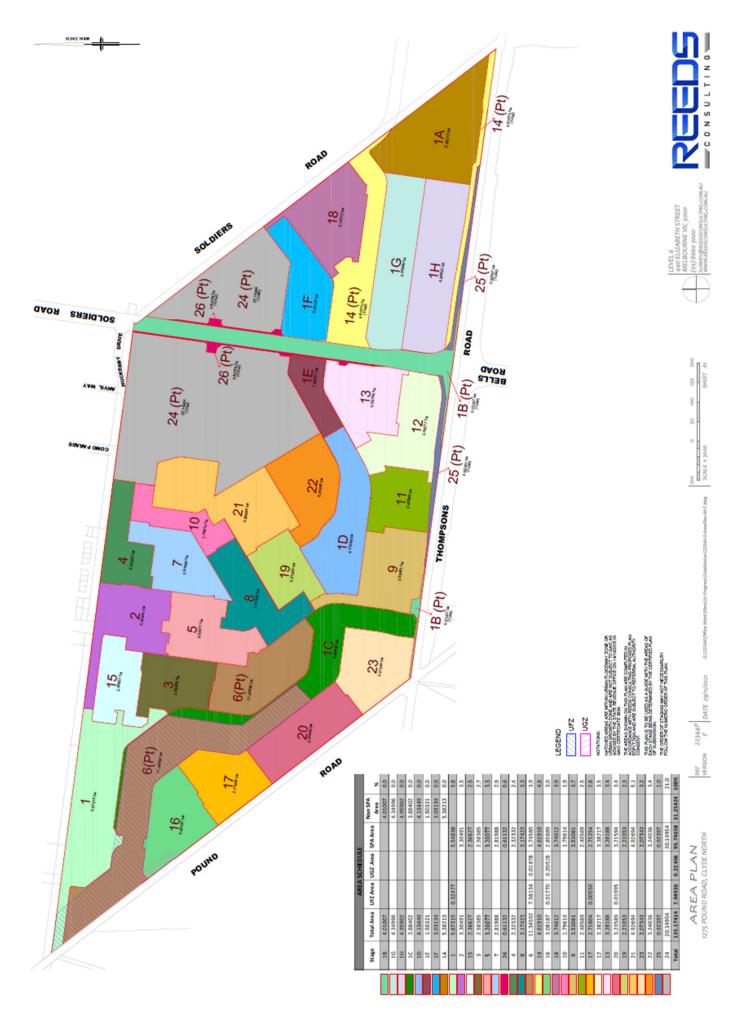
The subdivision area(s) associated with a payment may vary from the applicable area in the schedule by up to 0.50ha, without change to the associated payment amount.

An amendment application needs to be lodged at least 20 business working days prior to the next payment due date that is to be amended, failing which the current SPA will lapse.

A SPA will not lapse if the subdivision statement of compliance for payment one is issued within 90 days after its PAYMENT DUE DATE provided that the whole of that payment is made within 7 business days of the issue of the statement of compliance. All other payments and due dates in the schedule as approved remain unchanged.

The GAIC liability in this schedule is calculated using applicable 2021-22 financial year GAIC rate per hectare of \$100,020 for type A land or \$118,810 for type B1, B2 and C land.

If the subdivision statement of compliance for payment one is issued after 30 June 2022, the difference between the total liability in the schedule and the total liability calculated using the applicable GAIC rates for the 2022-23 financial year must be paid with payment one. All other payment amounts in the schedule as approved remain unchanged.



Page 3 of 4

Staged Payments and Interest to be paid to State Revenue Office in accord ance with the Schedule

The amounts set out in the GAIC Staged Payment Schedule are payable in full to the Commissioner of State Revenue on the stated due date along with any pro-rata interest calculated in accordance with Section 201ST of the *Planning and Environment Act* 1987. Details of the actual amount of GAIC plus interest payable at the relevant specified due date(s) can be obtained from the State Revenue Office.

Failure to comply with conditions of the Approval

All the GAIC Staged Payments for this application are to be made in accordance with this schedule. Failure to comply with any condition of this Approval, including a failure to make payments in accordance with the schedule will result in the contribution, plus applicable interest, becoming immediately payable as if the Approval has never been given.

Future GAIC events

If this approval relates to a staged payment for a future GAIC event, the GAIC payable set out in the GAIC Staged Payment Schedule is to be calculated using the relevant indexed GAIC rate that applies at the time the actual GAIC event occurs plus relevant interest calculated on a daily basis at the 10-year bond rate applying from time to time during the period of the staged payment approval. Details of the actual amount of GAIC plus interest payable at the relevant specified due date(s) can be obtained from the State Revenue Office.

Amendment to stages or payments in accordance with the Schedule

Any stage relating to a plan of subdivision not approved under this approval, or amendment to this approval to change the due date for a payment or the amount of a payment specified requires an application to, and further approval from the Minister.

Change of ownership of land subject to this approval

If the whole of the land, the subject of this approval, is sold, the former owner must notify the Minister for Planning of details of the subsequent landowner within 10 days of the land transfer. This staged payment approval is taken to have been granted to the subsequent landowner subject to the same conditions of this approval and on a written application, a new notice of approval will be issued to the subsequent owner.

However, if the subsequent landowner wishes to amend the schedule of payments or any other condition of this staged payment approval, they have to lodge an application for a further approval.

Copy of this Notice

The Minister for Planning will provide a copy of this Notice to the Commissioner of State Revenue and to the Victorian Planning Authority under Section 201SU of the *Planning and Environment Act 1987*.

Issued on behalf of the Minister for Planning

Name

Title

Rachel Dapiran

Acting Chief Executive Officer, Victorian Planning Authority

Signature

Raw Dgun

Application Approval Date

 1
 1

 D
 D

 M
 M

 Y
 Y

 Y
 Y





berwickwaters::

emerald bend.

design + siting guidelines april 2023



Berwick Waters is a master planned residential community that is being designed and developed by Frasers Property Australia and Mondous Property Australia. In order to protect your investment, we require that the development of homes maximises a high level of design and quality.

These guidelines deal with the planning and development of vacant residential lots at Berwick Waters, located within the City of Casey.

contents.

1	introduction	3
1.1	purpose	3
1.2	the value of design	3
1.3	operation	3
1.4	timeliness of application	4
1.5	landscaping construction	4
2	approval process	5
3	siting & orientation	7
3.1	considerations	7
3.2	land use	7
3.3	house orientation	7
3.4	building envelopes, setbacks from front,	
	side & rear boundaries	7
3.4.1	building envelopes	7
3.4.2	setbacks	8
4	built form	9
4.1	architectural style	9
4.1.1	corner and rear access lots	
	(double & single storey)	9
4.2	fibre to the home	10
4.3	external materials	11
4.4 4.5	dwelling size	11
4.5 4.6	energy efficiency roofs	11 11
4.7	garages and carports	12
4.7	garages and carports	12
5	external considerations	13
5.1	access and driveways	13
5.2	fences	13
5.3	water saving initiatives	15
5.4	general	15
5.5	landscaping and tree protection	16
appei	ndix	17

1. introduction

1.1 purpose

The principal aim of these Design Guidelines ("Guidelines") is to create a coherent vision for the Berwick Waters community.

Developed to enhance the lifestyle and investment of purchasers, the Guidelines are designed to help ensure all homes at Berwick Waters are built to a high standard whilst encouraging a variety of housing styles and compatibility with the streetscape.

The Guidelines will assist in providing you with peace of mind and help protect your investment.

1.2 the value of design

Each individual house design should contribute to the surrounding environment and the estate in a positive way.

Owners are encouraged to construct innovative and appropriate designs that address sustainability issues and present a cohesive residential image for the estate.

Building Envelopes have been designed for all allotments over 300sqm to ensure homes are appropriately sited with setbacks and height controls to help limit overlooking and overshadowing. These can be found in the Memorandum of common provisions in your contract of sale. Lots 300sqm and under are subject to the Small Lot Housing Code as designated on the Memorandum of common provisions.

1.3 operation

The Design Assessment Panel ("DAP") will be responsible for the review and approvals of your house plans.

All proposed building works including houses, garages, outbuildings and fencing are required to be approved by the DAP in relation to these Guidelines prior to seeking a Building Permit. In considering design, the DAP may exercise discretion in limited circumstances to waive or relax a requirement.

However, it is important to note that Covenants or Restrictions on the Memorandum of common provisions cannot be changed by the DAP and therefore must be adhered to at all times

1.4 timeliness of application

We recommend obtaining your house plan approvals and building permit promptly as this will provide you with the most flexibility with your design. After houses are built adjacent to your block the Building Regulations will then be applicable and may impact your proposed house design.

1.5 landscaping construction

To help establish pleasant streetscapes, your landscaping works should be completed within 6 months of Certificate of Occupancy.



2. approval process

The following steps outline the process to construct a house at Berwick Waters.

step 1—awareness



step 2—submission



step 3—approval

When all documents are submitted (refer Appendix A) and meet compliance, allow approximately 10 working days for approval.



↓ Not Approved ↑

step 4—re-submission

Any alterations made to the

in an accompanying letter.

resubmission other than the initial

highlighted on the plans or detailed

non-compliance should also be



step 5 - building permit

Approved 👃

Before you apply for a Building Permit you must first Plans that do not comply with gain approval of your house design from the DAP. the Guidelines will be returned with the areas of non-compliance A Building Permit can be applied for from the City highlighted. Amended plans can of Casey or a Private Building Surveyor. be resubmitted for approval.


exempt the plans from any building or statutory regulations. Separate approval must be obtained from the relevant authorities. Approval by the DAP does not infer compliance under the Building Code of Australia, Rescode and other applicable planning or building regulations.



step 6—construction

Once a Building Permit has been obtained, and all legal and conveyancing requirements have been met, construction of your house may commence.





3. siting & orientation

3.1 considerations

Careful siting of houses and garages is important for a number of reasons:

- Ensuring best visual presentation from the street
- Maximising the benefits of solar access
- Promoting energy efficiency
- Minimising overlooking
- Respecting the privacy and amenity of neighbours

3.2 land use

One dwelling only is permitted per allotment. Dual occupancy and further subdivision is not allowed. This excludes those lots designated for multiple dwellings or medium density housing. Refer to the Memorandum of common provisions for details of the expiry of this condition.

3.3 house orientation

Houses must face the primary frontage.

In the case of any lot where more than one boundary abuts a road, the shortest of the boundaries which abuts a road is the primary frontage and where there is a splayed corner on a lot, that part of the boundary which is created by the splay (i.e. the corner section) shall be disregarded. Where possible, houses should be sited so that habitable rooms and private open spaces face northwards to receive maximum solar efficiency.

3.4 building envelopes, setbacks from front, side & rear boundaries

3.4.1 building envelopes

Building Envelopes have been prepared for the lots in each stage at Berwick Waters and are contained within the Memorandum of common provisions. All buildings, including garages, must be contained within the Building Envelope specified for that allotment and in accordance with the profile diagrams.

3.4.2 setbacks

The following setbacks for houses and garages must be met:

(a) the front street

The front street setback is designated on the specified Building Envelope for each allotment. All houses must be set back in accordance with the Building Envelope incorporated into your Memorandum of common provisions.

(b) the side & rear boundaries

The side and rear setback is also designated on the specified Building Envelope for each allotment. All houses must be set back in accordance with the Building Envelope incorporated into your Memorandum of common provisions. Where an allotment permits building to the boundary on either side, the relevant setback must be applied to the opposite side.



4. built form

4.1 architectural style

At Berwick Waters, high standards of house design will be required and a variety of styles is encouraged. Designs should be responsive to the individual attributes of the allotment, having regard to any slope or vegetation.

Designs that break the front of the dwelling into distinct visual elements will be supported. The inclusion of projections integral to the design and style of the dwellings such as verandas/porticos are encouraged. Further enhancement can be achieved through the use of detail and shade in the form of pergolas and extended eaves.

Houses with identical façades may not be constructed in close proximity and identical houses must be separated by a minimum of four houses in any direction, excluding multiple dwellings and medium density housing.

4.1.1 corner and rear access lots (double & single storey)

If your home is located on a corner, its design must positively address both the front and side streets, along with any other frontage visible from public open space areas. A consistent architectural style should be used for all visible façades.

Where the DAP considers the dwelling design does not properly or adequately address the street corner and both street frontages, additional treatments may be required to obtain its approval.

- For corner and rear accessed allotments, windows that are readily visible from the street must be consistent in style and proportion. These include windows of the front elevation, on the ground floor forward of the corner fence and on the upper storey.
- A habitable room window must be provided at ground floor level to the secondary street frontage of your home forward of the return fencing to provide a clear view to the secondary streetscape. Highlight windows are not acceptable.
- Front, side street, reserve and rear laneway facing second storey façades
 must incorporate a habitable room window with a view to these public
 areas. They should also incorporate balconies and/or additional setbacks
 and articulation.
- Articulation of some form is required to the upper floor side street elevation.

Long uninterrupted expanses of wall must be avoided where the wall faces a street. The articulation can be achieved with some of but not limited to the following features:

- 1. Projections and recesses
- 2. Different materials, colours, and textures
- 3. Variable wall setbacks
- 4. Offsetting of upper floor walls

Every design submission will be assessed on its merits.

- Double storey homes on corner lots must have a minimum 20% glazing to the upper floor that faces the secondary frontages, measured as an area of the upper floor wall elevation.
- Upper floor habitable room windows facing a side street are to be clear glass only.
- Design elements such as verandahs, detailing, feature windows and materials, used on the primary frontage, must continue at a minimum forward of the return fencing.



Double Storey Corner Treatment. Credit: Porter Davis

4.2 fibre to the home

Fibre to the Home ('FTTH') will be provided to parts or all of the development. Due to the provision of FTTH throughout the estate, new technology is employed and as a result the wiring within your house needs to accommodate the fibre as part of its construction. This is something that will need to be addressed as part of the house design, and we therefore recommend that you raise this issue with your builder as part of the design process.

The fibre network has the capability to deliver free-to-air television and some pay TV, therefore you will not require an external television antenna on your roof for these services.

OptiComm Co Pty Ltd has been selected as the infrastructure services provider for fibre for the development. Refer to their web site for services and retail service providers (www.opticomm.net.au). When you've received your Certificate of Occupancy (or 4 weeks before you move in) you will need to call OptiComm to arrange connection to your home.

4.3 external materials

The materials of the walls and roofs of houses will have a major impact on the visual quality of Berwick Waters. The use of a combination of finishes is encouraged for the purpose of achieving a degree of individuality and interest.

Thoughtful selection of materials will achieve a degree of visual harmony between houses. For these reasons, purchasers are requested to submit roof and wall materials for approval, based on the following criteria:

- At least 50% of the external walls (excluding windows) of all dwellings (including garages and carports) must be constructed of brick, brick veneer, stone, masonry or masonry veneer.
- The external walls of all other usual outbuildings must be constructed of brick, stone, rendered concrete, concrete sheet, timber or coloured non-reflective metal.

4.4 dwelling size

The minimum dwelling size will be stated as a Restriction on the Memorandum of common provisions. Site coverage shall be in accordance with the building regulations.

4.5 energy efficiency

An energy smart home takes advantage of the sun's free warmth and light and, with the inclusion of energy efficient appliances and systems, will save a great deal of energy. Well-designed homes reduce the demand on heating and cooling. Any style of house can be energy efficient. Energy smart homes have a combination of features that work together to ensure you achieve the highest degree of comfort with minimum energy use.

Homes at Berwick Waters must achieve at least a 6 Star Energy Rating in accordance with the Victoria Home Energy Rating System. A 6 Star Energy Rating certificate will not be required prior to DAP approval; however a certificate will be required prior to obtaining a Building Permit.

It is recommended that the minimum Energy Rating be checked with the relevant authority at the time in case there has been a revision of the standard required by the authority.

4.6 roofs

Roofing form and controls are to provide visual interest and enhance the building design. All roofs must be constructed of masonry, terracotta or coloured non-reflective metal roofing material.

4.7 garages and carports

The garage and family car(s) have a significant impact on the streetscape. The design and location of garages should endeavour to make them an integral and unobtrusive part of the house.

All homes must allow for double garage car accommodation where the primary frontage of the allotment is 12.5m or greater.

Garages must be constructed within the Building Envelope and:

- Where the Building Envelope is set back 4 or more metres from the primary frontage, the garage must be sited a minimum of 5.5 metres from the primary frontage;
- Where the Building Envelope is set back 3 metres from the primary frontage, the garage must be sited a minimum of 5 metres from the primary frontage; except in specific instances where the Building Envelopes identifies lots as having an alternative garage setback whereby garages on those lots must not be setback between 3 and 5 metres from the primary frontage.

Garage openings must not occupy more than 40% of the width of the primary frontage, unless the dwelling is two or more storeys and on an allotment with an area between 250 to 300 square metres, in which case the garage opening must not exceed 30% of the area of the front façade of the dwelling. The area of the front façade will be measured from a two dimensional elevation plan of the façade excluding the area of the roof of the dwelling.

Where a garage is located on a side boundary the garage must not be built forward of the building envelope.

It is preferable for garages to be constructed under the main roof of the house. If garages are free standing and/or visible from the street, they should match the roof form and be constructed of the same materials as the house. The garage door is a major visual element of the streetscape and doors facing the street must be of a colour that complements the house. No roller doors are permitted to the front façade. Where the sides of the garages are constructed facing a street the side of the garage facing the street may be softened by landscaping or alternatively by the inclusion of a window (or windows) in that side wall. Carports can only be constructed if they are not visible from the street.

5. external considerations

5.1 access and driveways

Driveways are a major visual element at Berwick Waters and should be constructed using materials that blend with or complement the dwelling textures and colours.

Only one driveway will be permitted for each lot, unless there are special circumstances, which will be considered by the DAP.

If a new driveway is constructed to match the house design, the existing driveway must be removed at the time the new driveway is constructed.

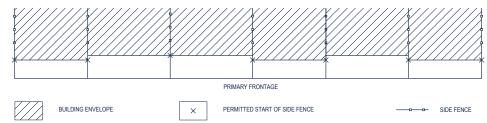
Driveways to all allotments must be set back a minimum of 0.5 metre from the side boundary to allow for landscaping along the length of the driveway.

Recommended paving materials include stone, brick, exposed aggregate or coloured concrete. All driveways must be completed prior to anyone moving into the house.

5.2 fences

The objective of the DAP is to provide a degree of uniformity throughout the estate and thereby avoid an untidy mix of various fence standards, colours and types.

To enhance the park-like character of the estate, front fencing will not be permitted, except for some low height feature stone walls at selected frontages in stage 8 and 10 that will be installed by the developer to help delineate a proposed linear reserve. On side boundaries, no fencing is permitted between the primary frontage and the front of the Building Envelope that is the closer to the primary frontage of the adjoining allotments.

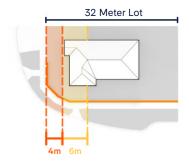


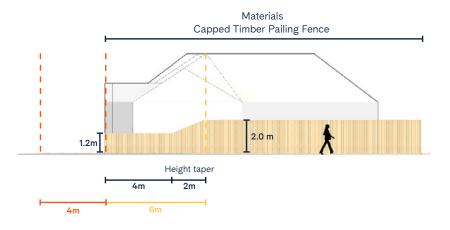
All side and rear fences are to be constructed of timber palings with a timber cap across the top, exposed timber posts on both sides of the fence, and to a height between 1.8 and 2.0 metres, including capping (excluding a screen required for overlooking purposes). In the instance of a fence erected by the developer a side fence may be constructed of a combination of a timber & steel/aluminum with possible stone elements.

For corner lots where the lot depth (excluding the corner lot splay and any electrical substation reserve in the rear of the lot) is:

- greater than 21 metres, the fence located on the secondary frontage must either end a minimum of 6 metres behind the front facade or transition down to a height of 1.2m or less over the next 2 metres from which point it can then continue to the front facade. Refer to image below.
- 21 metres of less, the length of the 1.8–2.0 metre high section of fence located on the secondary frontage must not exceed 60% of the depth of the lot (excluding the corner splay) taken from the rear boundary towards the primary frontage. The fence can then transition down from 1.8–2.0 metres in height to 1.2 metres or less over the next 2 metres from which point it can then continue to the front facade.

All fences located on the secondary frontage, regardless of the lot depth, must return to the dwelling at 90 degrees at the point of termination of the 1.8–2.0m high side fence section.





14

Secondary Frontage Fencing Example-Resident Installed

5.3 water saving initiatives

Berwick Waters is committed to saving water and encourages all residents to consider water saving initiatives in the home including:

- Front loading washing machine (AAAA rating or greater)
- Dishwasher (AAAA rating or greater)
- Garden with native plant species, or other appropriate drought tolerant plants
- Rainwater to infiltrate into the garden as opposed to draining out to the stormwater system
- Garden irrigation drip system (rather than sprayers)

Recycled water is mandated through the development. South East Water requirements for supply are to be complied with; please speak to your builder about this.

5.4 general

External fixtures must adhere to the following principles and the location must be noted on plans to be submitted to the DAP: Clothes-lines, Garden Sheds, External Hot Water Services and Ducted Heating Units or similar must not be visible from the street.

Solar Water Heaters are permitted and, where possible, are to be located out of view from the primary frontage and the street abutting it. The solar panels shall be located on the roof, not on a separate frame, and the storage tanks detached and located out of view from the street frontage.

Air-Conditioning Units Both refrigerated and evaporative air-conditioners must be positioned so that they are not visible from the primary frontage and the street abutting it. They must be painted to match the colour of the roof, be low profile units and installed as low as possible below the roof ridgeline towards the rear of the house.

Wall mounted air-conditioners must be located below the eaves line, screened so they are not visible from the primary frontage and the street abutting it and suitably baffled to reduce noise.

Satellite Dishes will only be approved if they are not visible from the primary frontage and the street abutting it.

Rainwater Tanks must not be visible from the primary frontage and the street abutting it.

Rubbish Bins & Recycling Bins should be stored out of view from the street. Bins are to be retrieved from the street and stored away in accordance with local bylaws.

Advertising Signage is not permitted on any residential lot except when the lot is being sold after:

- the expiration of 5 years from the registration of the Plan of Subdivision, or
- completion of a dwelling, whichever occurs first.

5.5 landscaping and tree protection

General Guidelines

The objective is to achieve a cohesive blend of indigenous vegetation and other landscape elements, integrating street landscaping with private gardens so that the streetscape presents as a landscaped garden.

Landscape design and plant selection should minimise the need for garden watering. Purchasers should make their own enquiries with the City of Casey and obtain a list of recommended vegetation.

Existing Landscape Feature

Existing landscape features, including the low height feature stone walls in stage 8 and 10 built by the developer, either located on site or within surrounding areas should be considered and incorporated into the landscape treatment of the property.

Front Gardens

All landscaped areas between the primary frontage and the dwelling should be established within 6 months of the issuing of the Occupancy Permit to ensure that a good presentation is achieved for the local community.

Front and side nature strips are Council-owned land however the maintenance responsibility rests with the allotment owner or tenant. Any street tree located within a nature strip cannot be removed without Council approval.

After settlement, you become responsible for the maintenance of your allotment, even if no construction has begun, and we recommend keeping the allotment neat and tidy to avoid any possible Council Infringement Notices being issued to you.

appendix a: design guidelines checklist Lot No: Owner's Name: Preferred Contact No: Address: Builder's Name: 2: Contact Name: Contact No: Signature of Owner/Builder (Please circle) Date / / Documentation required to be submitted for approval to the Berwick Waters Design Panel. 1. Site Plan Including dwelling, carports, garages and outbuildings. Including dimensioned setbacks from all boundaries. 2. Floor plans fully dimensioned House only. 3. Elevation fully dimensioned Front, rear and both sides. 4. Schedule of external materials and colours Walls and roofs of house and outbuildings. 5. Fencing Location, height and materials of all boundary fencing. 6. Landscape plan and planting proposal Each box is to be ticked. Applications cannot be assessed until all of the above information is available. Please submit the above documentation to:


Email: FPA.Approvals@frasersproperty.com.au

Or post: Berwick Waters Design Approval

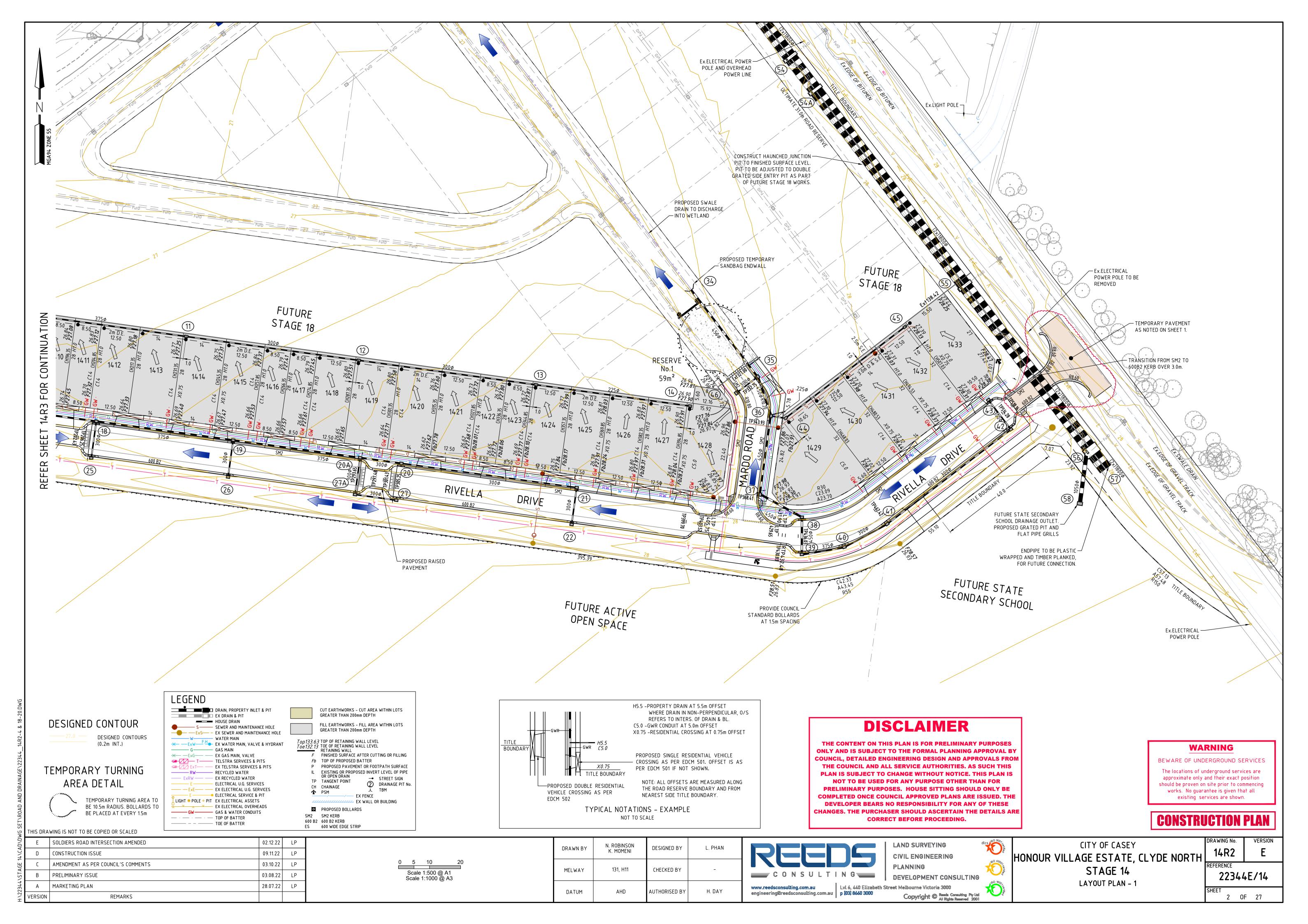
Frasers Property Australia Level 9, 484 St. Kilda Road

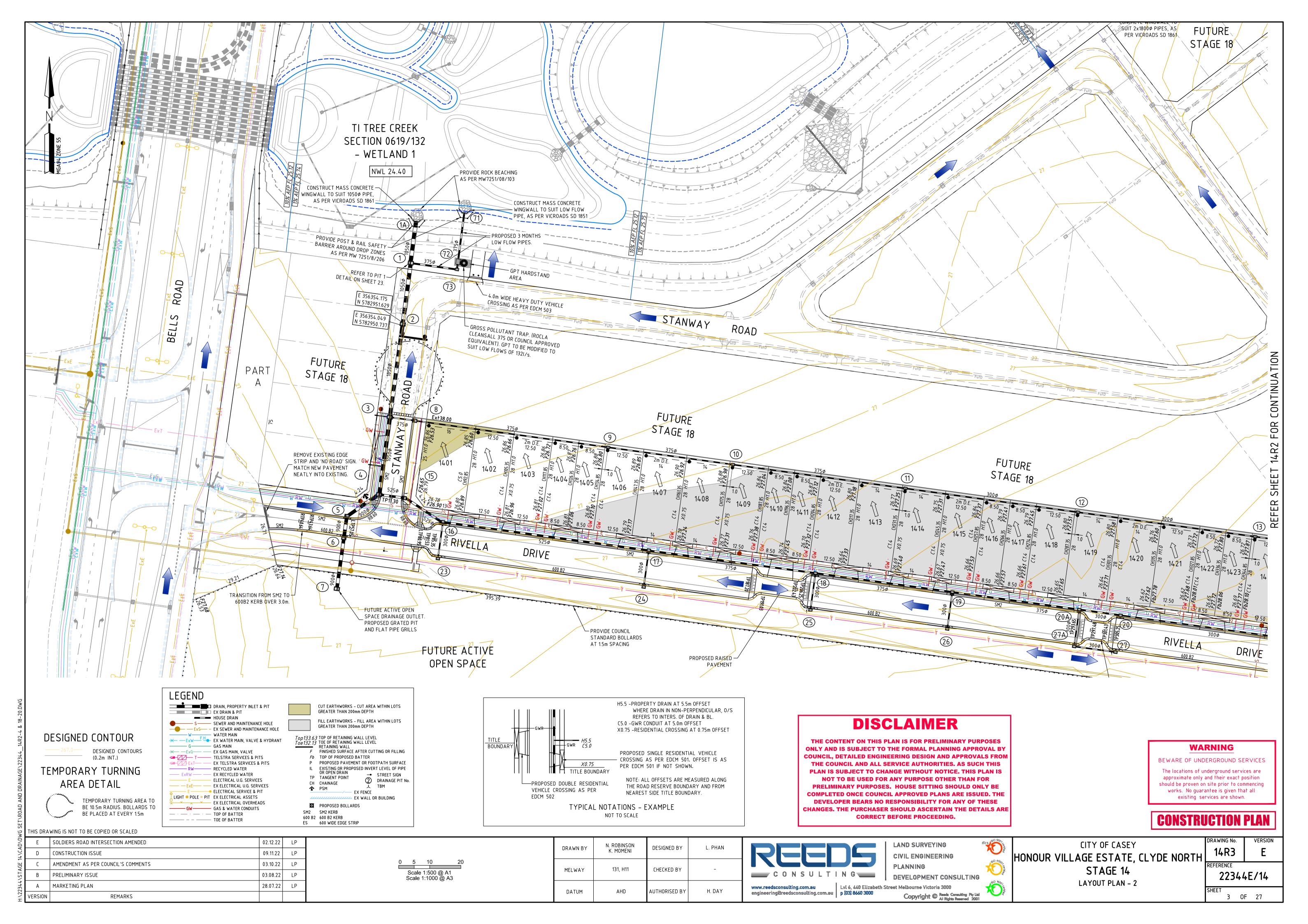
Melbourne 3004

A copy of this form must be included with the lodgement of plans for approval.



the pride of the south-east.





REQUIREMENTS AT ALL TIMES.

- BEFORE COMMENCING WORK THE CONTRACTOR IS TO LOCATE EXISTING SERVICES AND NOTIFY APPROPRIATE AUTHORITIES IN PARTICULAR THOSE NOMINATED IN THE SPECIFICATION OF ANY SERVICES AFFECTED BY WORKS. ANY EXISTING SERVICES SHOWN ON THE DRAWINGS ARE OFFERED AS A GUIDE ONLY AND ARE NOT
- COUNCIL TO BE NOTIFIED SEVEN CLEAR DAYS PRIOR TO COMMENCEMENT OF WORKS, TELECOMMUNICATIONS AUTHORITY TO BE NOTIFIED FOURTEEN CLEAR DAYS PRIOR
- THE CONTRACTOR SHALL OBSERVE AND FULFILL ALL CURRENT OH&S LEGISLATION, VICTORIAN WORKSAFE AUTHORITY AND OTHER AUTHORITY GUIDELINES AND
- PRIOR TO THE COMMENCEMENT OF WORKS THE CONTRACTOR IS TO HAVE AN ENVIRONMENTAL MANAGEMENT PLAN (EMP) THAT SATISFIES CURRENT EPA AND COUNCIL REQUIREMENTS AND A TRAFFIC MANAGEMENT PLAN (TMP) TO SATISFY COUNCIL AND ROAD AUTHORITY REQUIREMENTS. THE REQUIREMENTS OF THE EMP AND TMP ARE TO BE MAINTAINED THROUGHOUT THE COURSE OF THE WORK. CONTRACTOR TO GAIN COUNCIL APPROVAL TO THE EMP AND TMP TWO WEEKS PRIOR TO
- ALL SITEWORKS AND DEWATERING TO BE CARRIED OUT IN ACCORDANCE WITH EPA REQUIREMENTS (REFER EPA PUBLICATION "ENVIRONMENTAL GUIDELINES FOR MAJOR CONSTRUCTION SITES"). ON-SITE TREATMENT OF SITE WATER MAY BE REQUIRED PRIOR TO ANY DISCHARGE TO THE STORMWATER DRAINAGE SYSTEM.
- IT IS THE CONTRACTOR'S RESPONSIBILITY TO MAINTAIN THE CONSTRUCTION AREA IN A SAFE CONDITION AND TO BE SURE THAT ADEQUATE BARRIERS, LIGHTS AND SIGNS ARE INSTALLED AND MAINTAINED WHERE NECESSARY, ALL SIGNS AND TRAFFIC CONTROL MEASURES SHALL BE IN ACCORDANCE WITH AS 1742.1, 2 AND 3 AND AS DIRECTED BY THE SUPERINTENDENT.
- ALL TRENCHING SHALL COMPLY WITH THE CODE OF PRACTICE FOR TRENCHES. BEFORE COMMENCING EXCAVATION ON ANY TRENCH GREATER THAN 1.5 METRES IN DEPTH, A NOTICE IS TO BE SENT TO THE VICTORIAN WORKCOVER AUTHORITY IN ACCORDANCE WITH THE CODE. ALSO OBSERVE THE PROVISIONS OF THE OCCUPATIONAL HEALTH AND SAFETY ACT 2004 AND ITS RELEVANT CODES OF PRACTICE.
- ALL TREES ARE TO BE RETAINED UNLESS SHOWN OTHERWISE ON THE APPROVED ENGINEERING OR TOWN PLANNING PLANS. NO TREE SHALL BE REMOVED OR TREE ROOTS CUT WITHOUT THE SPECIFIC PERMISSION OF COUNCIL'S WORKS SUPERVISOR.
- 10. ALL LEVELS ARE TO AUSTRALIAN HEIGHT DATUM (AHD) IN METRES, ALL COORDINATES ARE IN METRES TO MAP GRID AUSTRALIA (MGA94) ZONE 55.
- 11. PERMANENT SURVEY MARKS (PSM) TO BE PROVIDED WITHIN FOOTPATH AREA AS SHOWN ON LAYOUT PLAN ARE TO BE HIGH STABILITY TYPE, DIMENSIONS AND LEVELS ARE IN METRES TO AHD AND COORDINATES ARE TO MGA94.
- 12. ALL ROAD CHAINAGES ALL ARE MEASURED ALONG THE ROAD CENTRELINE EXCEPT KERB RETURNS AND COURT HEADS, WHERE LIP OF KERB CHAINAGES ARE SPECIFIED. ALL DIMENSIONS AND RADII ARE GIVEN TO THE FACE OF KERB, EXCEPT LIP LINE GRADINGS. DO NOT SCALE OFF THESE DRAWINGS, WRITTEN DIMENSIONS ONLY SHALL

EARTHWORKS

- 13. ALL AREAS THAT INVOLVE EARTHWORKS ARE TO BE STRIPPED OF TOPSOIL AND ALL VEGETABLE MATTER, TOPSOIL TO BE STOCKPILED FOR LATER REINSTATEMENT. ALL FILL SHOULD BE UNDERTAKEN IN ACCORDANCE WITH AS 3798-2007 "GUIDELINES ON EARTHWORKS FOR COMMERCIAL AND RESIDENTIAL DEVELOPMENTS". (i) ALL FILL MATERIAL MUST CONFORM TO THE EPA FILL MATERIAL GUIDELINES AND TO BE APPROVED BY THE GEOTECHNICAL ENGINEER PRIOR TO IMPORTING TO SITE. (ii) FILL SHALL BE PLACED IN NEAR HORIZONTAL UNIFORM LAYERS OF BETWEEN 100-400mm THICK DEPENDING MATERIAL BEING USED AND EQUIPMENT BEING USED. (iii) THE MINIMUM RELATIVE COMPACTION ON FILL COMPACTION TO CONFORM TO AS 1289 5.4.1 – 1993 AND ANY REVISIONS THERETO.
 - RESIDENTIAL ALLOTMENTS & ROAD RESERVES 95% SCTD, - COMMERCIAL ALLOTMENTS 98% SCTD.
 - UNDER PAVEMENTS TOP 300mm 98% SCTD
 - (iv) ALL FILLING TO COMPLY WITH AS 3798-2007, LEVEL 1. (v) IF ANY EXISTING SUBSTANDARD FILLING IS ENCOUNTERED ON THE SITE, IT MUST BE REMOVED AND REPLACED WITH APPROVED FILL MATERIAL COMPACTED TO COUNCIL REQUIREMENTS.
- UNLESS OTHERWISE SHOWN, BATTERS INTO ALLOTMENTS SHALL NOT BE STEEPER THAN 1 IN 3 CUT AND 1 IN 6 FILL. CUT AND FILL BATTERS ASSOCIATED WITH ROADWORKS TO BE COVERED WITH TOPSOIL, SEEDED WITH GRASS SEED AND STABILISED TO THE SATISFACTION OF THE ENGINEER. BATTERS STEEPER THAN 1 IN 6 TO BE HYDROMULCHED. VEHICLE CROSSINGS TO ALLOTMENTS ADJACENT TO CUT BATTERS EXCEEDING 1m IN HEIGHT TO HAVE ACCESS RAMPS TO PROPERTY OWNER'S AND COUNCIL SATISFACTION.
- 15. ALL LOTS SHALL HAVE A MINIMUM GRADE OF 1 IN 150. ON COMPLETION, THE CONTRACTOR IS RESPONSIBLE FOR REMOVAL OF ALL RUBBISH AND SPOIL FROM THE SITE,
- ALL NATURE STRIPS AND CUT OR FILLED AREAS ARE TO BE TOPSOILED WITH 75mm OF APPROVED MATERIAL. IF THE LOCAL SOIL IS NOT SUITABLE, APPROVED SOIL SHALL BE IMPORTED AT THE CONTRACTOR'S EXPENSE

DRAINAGE

- 17. DRAINAGE AND PITS TO BE SET OUT FROM SETOUT DETAILS PROVIDED IN PIT SCHEDULE AND IN SETOUT DETAILS. DRAINAGE PITS TO BE IN ACCORDANCE WITH PIT SCHEDULE AND COUNCIL'S STANDARD DRAWINGS
- 18. CONCRETE DRAINAGE PIPES TO BE RUBBER RING JOINTED REINFORCED CONCRETE MINIMUM CLASS '3' FOR ROAD CROSSINGS, CLASS '2' ELSEWHERE, UNLESS SHOWN OTHERWISE. PVC DRAINAGE PIPES > 150mm DIAMETER TO BE UPVC-DWV SN8, UNLESS SHOWN OTHERWISE.
- 19. ALL PIPES BEHIND KERB & CHANNEL, UNDER CONCRETE AND ROAD PAVEMENTS SHALL BE BACKFILLED WITH 20mm CLASS 3 CRUSHED ROCK IN 150mm COMPACTED LAYERS TO 97% STANDARD COMPACTION. WHERE DRAINAGE IS IN THE NATURE STRIP THE CRUSHED ROCK BACKFILL SHALL BE COMPACTED TO A LEVEL WHERE THE 45° INFLUENCE LINE FROM THE BACK OF KERB (BoK) INTERSECTS WITH THE NEAR TRENCH SIDE.
- 20. SUBSOIL DRAINS SHALL BE 100mm DIAMETER CLASS 400 CORRUGATED PERFORATED PLASTIC PIPE WITH FILTER SOCK INSTALLED BEHIND ALL KERB AND CHANNEL AS PER COUNCIL SPECIFICATION AND STANDARD DRAWINGS. SUBSOIL DRAINS SHALL BE 100mm DIAMETER CLASS 1000 CORRUGATED PERFORATED PLASTIC PIPE INSTALLED AT INTERFACE OF NEW AND OLD PAVEMENTS AS PER COUNCIL SPECIFICATION AND STANDARD DRAWINGS.
- 21. A CCTV INSPECTION OF ALL DRAINAGE LINES IS TO BE UNDERTAKEN BY THE CONTRACTOR TO THE SATISFACTION OF COUNCIL'S WORK SUPERVISOR. NOTE THE PIT No. AND KEY TAG TO BE SHOWN ON THE CCTV AND D-Spec REPORTS TO BE SUBMITTED TO COUNCIL.
- 22. ALL LOTS TO BE CONNECTED AT THE LOW SIDE OF THE PROPERTY WITH MIN.100 DIAMETER SN10 PVC HOUSE DRAIN, UNLESS SHOWN OTHERWISE TO AN UNDERGROUND DRAIN AS PER COUNCIL'S STANDARD DRAWINGS OR TO KERB AND CHANNEL USING A KERB ADAPTOR AS PER COUNCIL'S STANDARD DRAWINGS, EXTENDING A MIN. 600mm INSIDE THE PROPERTY LINE AND TO HAVE A MIN. 500mm COVER.

SERVICES

- 23. CONDUIT LOCATIONS SHOWN ON THESE PLANS ARE SUBJECT TO AMENDMENT AND CONDUITS SHALL NOT BE LAID UNTIL APPROVAL IS GIVEN BY THE SUPERINTENDENT. CONDUIT SIZES TO BE AS FOLLOWS: ELECTRICAL AND TECOMMUNICATIONS AS PER THEIR APPROVED PLANS, WATER AS PER MELBOURNE WATER RETAIL AUTHORITY STANDARD DRAWING MRWA-W-110 . TABLE 110-B GAS CONDUIT TO BE DN50 DIA. HEAVY DUTY PVC, UNLESS SHOWN OTHERWISE.
- 24. SERVICE CONDUITS INSTALLED UNDER ROAD PAVEMENTS TO EXTEND 1000mm BEHIND KERBS AND TO BE INSTALLED UNDER ALL FOOTPATHS. CONDUIT LOCATIONS ARE TO BE CLEARLY MARKED WITH THE LETTERS G, W, E AND C ABOVE CONDUIT LOCATIONS AS PER COUNCIL'S STANDARD DRAWINGS OR THE VARIOUS SERVICE AUTHORITIES REQUIREMENTS. NON DRINKING WATER CONDUIT TO BE CLEARLY MARKED WITH "NON-DRINKING WATER" STAMP.
- 25. TELECOMMUNICATIONS CONDUITS TO BE INSTALLED IN TRENCHES EXCAVATED AND BACKFILLED BY THE CONTRACTOR. TELECOMMUNICATION CONDUIT SIZE VARIES -
- CONDUITS UNDER ROADS SHALL BE LAID AT A MINIMUM DEPTH OF 600mm BELOW KERB INVERT OR 150mm BELOW PAVEMENT SUBGRADE, WHICH EVER IS DEEPER OR AT THE MIN. DEPTH REQUIRED ON THE VARIOUS SERVICE AUTHORITY APPROVED PLANS.
- 27. THE CONTRACTOR SHALL CO-OPERATE WITH OTHER AUTHORITIES AND SHALL ENSURE THAT ALL SERVICES ARE INSTALLED PRIOR TO THE FINAL PAVEMENT COURSE.

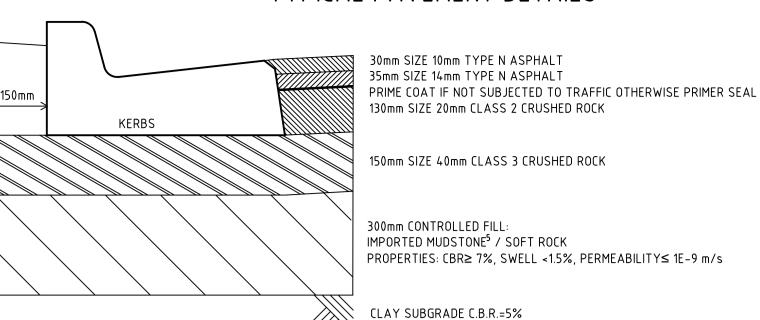
MISCELLANEOUS

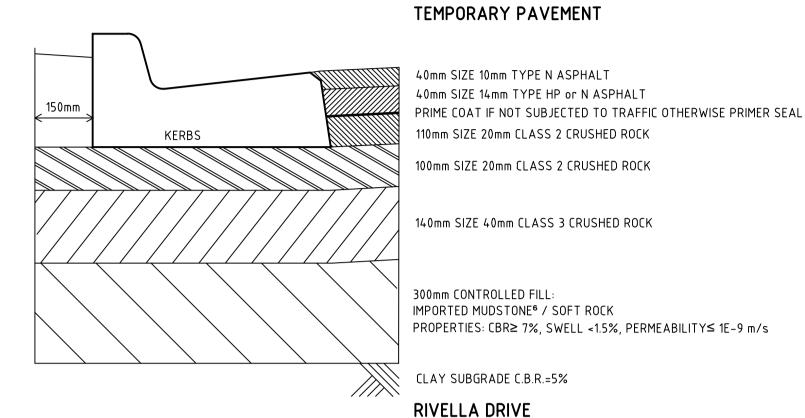
WHITE PVC.

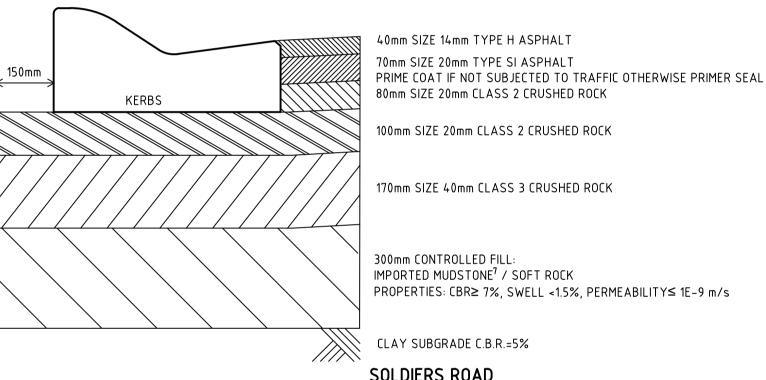
- 28. CONCRETE STRENGTH TO HAVE A 28 DAY STRENGTH OF 25 MPa, UNLESS OTHERWISE NOTED.
- 29. VEHICLE CROSSINGS TO BE CONSTRUCTED IN ACCORDANCE WITH COUNCIL'S STANDARDS. VEHICLE CROSSINGS TO BE LOCATED AS DETAILED.
- 30. ALL FOOTPATHS AND SHARED PEDESTRIAN/BICYCLE PATHS ARE TO BE A CONCRETE THICKNESS IN ACCORDANCE WITH COUNCIL'S STANDARD DRAWINGS. ALL PATHS ARE TO BE SET 50mm OFF TITLE BOUNDARY UNLESS SHOWN OTHERWISE. TACTILE GROUND SURFACE INDICATORS (TGSI) ARE TO BE INSTALLED AT ALL PRAM CROSSINGS AND PEDESTRIAN CROSS POINTS IN ACCORDANCE WITH AS1428.
- ROAD SIGNS, PAVEMENT MARKINGS AND DELINEATORS ARE TO BE INSTALLED AS SHOWN IN ACCORDANCE WITH AS 1742.2. ALL PAVEMENT MARKINGS TO BE LONG LIFE, LINE MARKING (CENTRE, LANE, EDGE, TURN & CONTINUITY) TO BE EXTRUDED THERMOPLASTIC MATERIAL AND ROAD MARKINGS (STOP/GIVE WAY LINES, PEDESTRIAN LINES, ARROWS, ETC.) TO BE COLD APPLIED PLASTIC TROWELLED INTO PLACE (MATERIAL DEGADUR OR PLASTELINE). ROAD NAME PLATE SIGN TO BE IN ACCORDANCE WITH COUNCIL STANDARD DRAWINGS.
- 32. ANY EXISTING PAVEMENT, CONCRETE SURFACE OR DRAINAGE WORKS DAMAGED DURING CONSTRUCTION OR THE MAINTENANCE PERIOD TO BE REINSTATED TO THE SATISFACTION OF THE COUNCIL REPRESENTATIVE.
- 33. NO SURPLUS MATERIALS INCLUDING TREES, VEGETATION OR OTHER MATERIAL IS TO BE BURNT ON SITE.

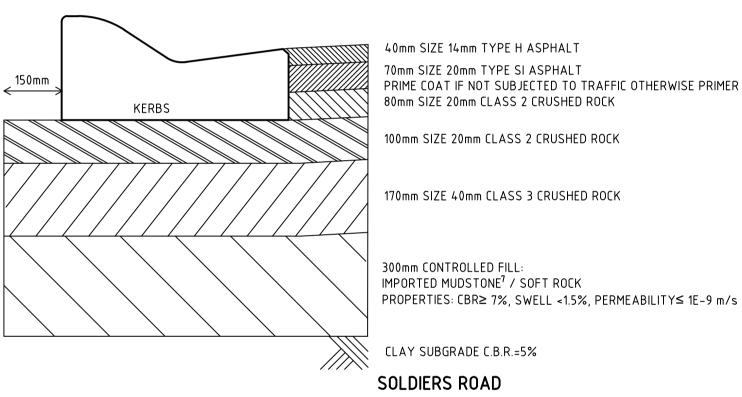
TYPICAL PAVEMENT DETAILS

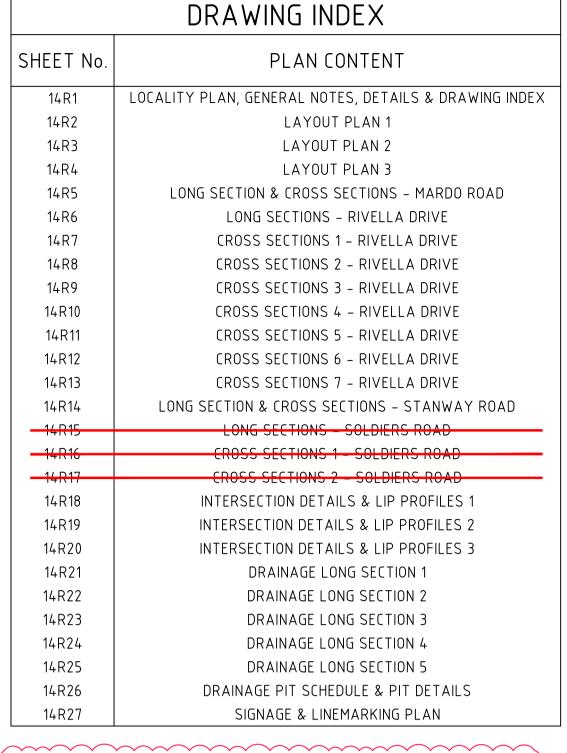
ALL OTHER ROADS &



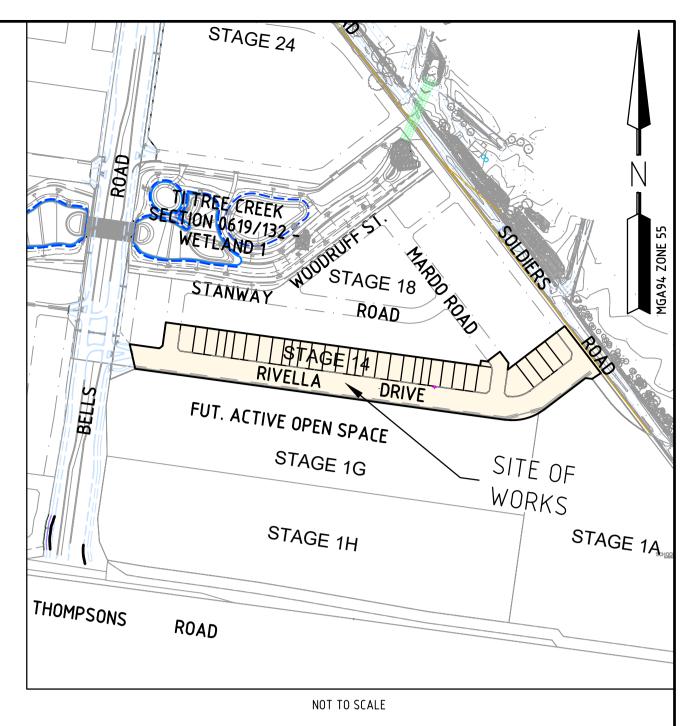




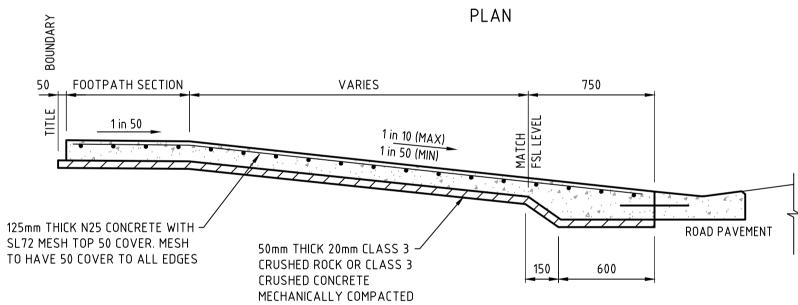




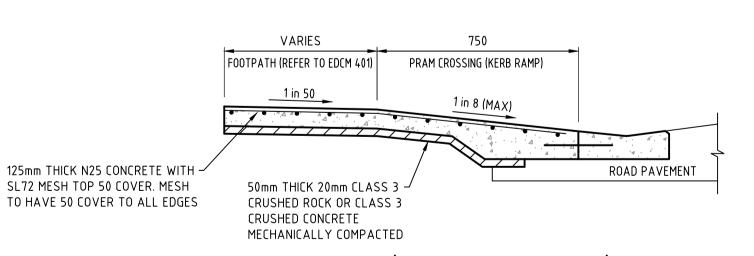
SHEETS 15, 16 AND 17 HAVE BEEN REMOVED FROM HONOUR VILLAGE STAGE 14 CONSTRUCTION DRAWING SET. THE INTERSECTION OF SOLDIERS ROAD AND RIVELLA DRIVE WILL BE CONSTRUCTED AS PART OF FUTURE STAGE 18 WORKS



- PROPERTY BOUNDARY 3500 PROPERTY LINE **EXPANSION JOINT** TROWEL JOINT EXPANSION JOINT KERB TO LAYBACK TRANSITION KERB & CHANNEL 4700 PLAN



SECTIONAL ELEVATION (NORMAL CROSSFALL) VEHICULAR CROSSING (EDCM STANDARDS)



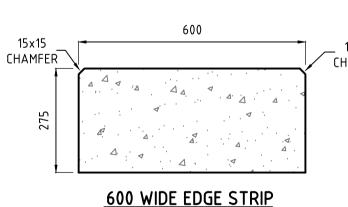
PRAM CROSSING (EDCM STANDARDS)

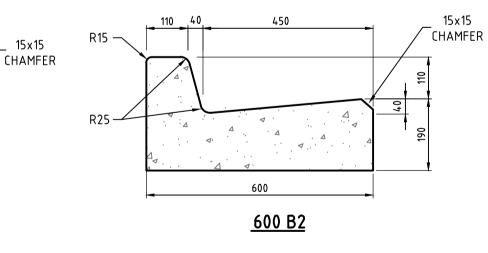
WARNING

BEWARE OF UNDERGROUND SERVICES The locations of underground services are approximate only and their exact position should be proven on site prior to commencing works. No guarantee is given that all existing services are shown.

CONSTRUCTION P

110	190	300	+	
				15x15 CHAMFER
R15	R225 R75	15 CHAMFER	150 125	275
-	60	00		
	<u>s</u>	<u>M2</u>		





SERVICES SCHEDULE								
STREET NAME	GAS	ND-WATER	D-WATER	TELSTRA	ELECT.	SEWER	TREES BOTH SIDES	ROAD RESERVE
MARDO ROAD	2.10 E	2.60 E	3.10 E	1.775 W	2.60 W	1.00 W	1.00 B.O.K.	16.00
RIVELLA DRIVE	2.10 N	2.60 N	3.10 N	7.30 S	7.80 S	1.50 S	1.00 B.O.K.	25.00
SOLDIERS ROAD (FUT SCHOOL)	2.75 W	3.25 W	3.75 W	2.60E	3.40E	1.50E	1.00 B.O.K.	31.00
SOLDIERS ROAD (LOT 1433)	2.10 W	2.60 W	3.10 W	2.60E	3.40E	1.50E	1.00 B.O.K.	31.00
STANWAY ROAD	2.10 W	2.60 W	3.10 W	1.775 E	2.60 E	1.00 W	1.00 B.O.K.	16.00
▼ DENOTES EXISTING SERVICE EXACT LOCATION TO BE PROVEN ON SITE BY CONTRACTOR								

KERB DETAILS

imes DENOTES EXISTING SERVICE EXACT LOCATION TO BE PROVEN ON SITE BY CONTRACTOR. ALL OFFSETS ARE REFERENCED TO NEAREST BL.

THIS DO ALVING IS NOT TO BE CODIED OF SCALED

W	THIS DRAWING IS NOT TO BE COPIED OR SCALED							
AU\U	E	SOLDIERS ROAD INTERSECTION AMENDED	02.12.22	LP				
2344151AUE 141CA	D	CONSTRUCTION ISSUE	10.11.22	LP				
	С	RIVELLA DRIVE ASHPALT NOTATION	08.11.22	LP				
	В	AMENDMENT AS PER COUNCIL'S COMMENTS	03.10.22	LP				
	Α	PRELIMINARY ISSUE	03.08.22	LP				
н: / 7,	VERSION	REMARKS						

DRAWN BY	N. ROBINSON K. MOMENI	DESIGNED BY	L. PHAN	
MELWAY	131, H11	CHECKED BY	-	
DATUM	AHD	AUTHORISED BY	H. DAY	



LAND SURVEYING **CIVIL ENGINEERING PLANNING DEVELOPMENT CONSULTING**

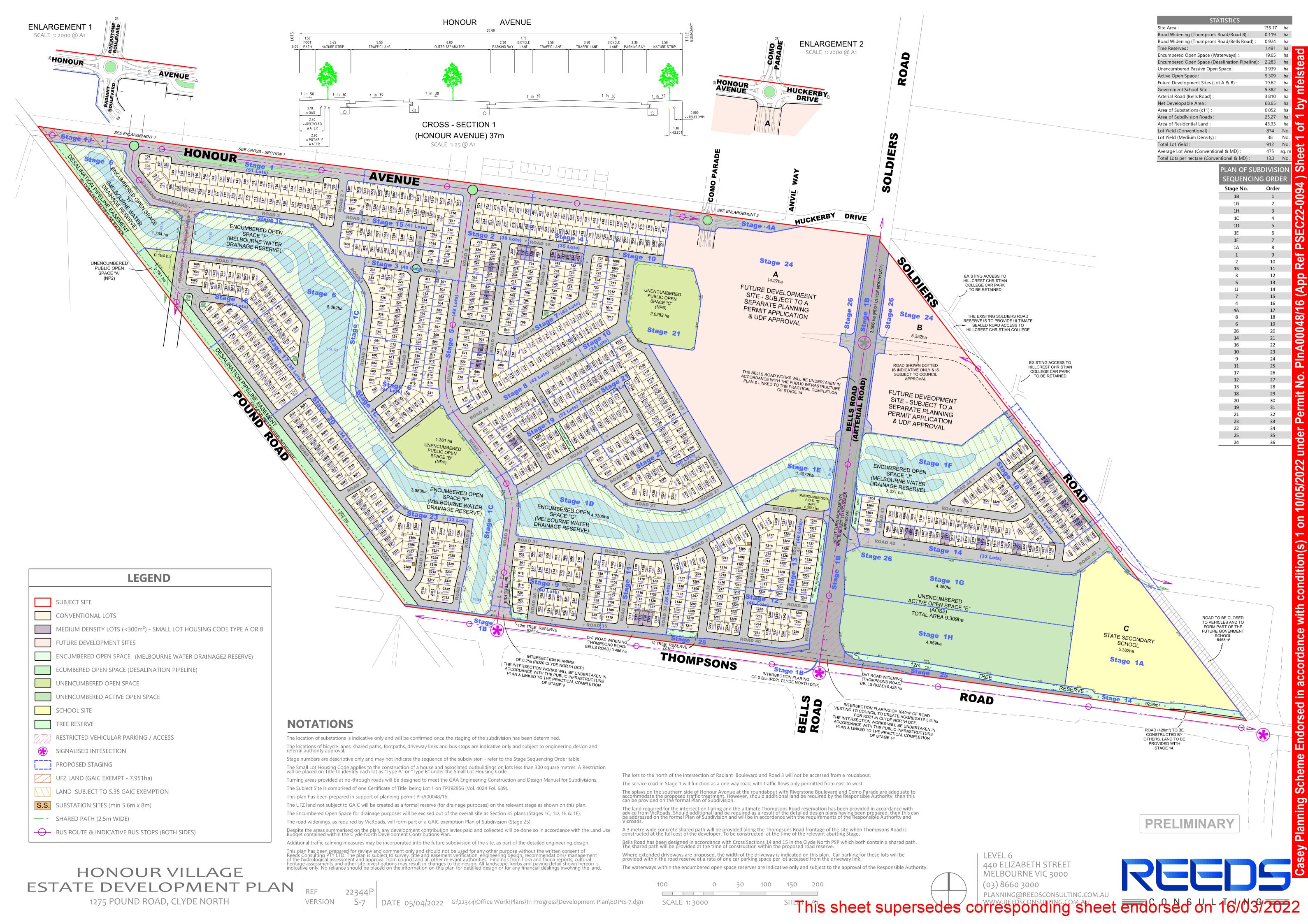
CITY OF CASEY HONOUR VILLAGE ESTATE, CLYDE NORTH STAGE 14

VERSION 22344E/14

www.reedsconsulting.com.au engineering@reedsconsulting.com.au p [03] 8660 3000

LvI 6, 440 Elizabeth Street Melbourne Victoria 3000 Copyright © Reeds Consulting Pty Ltd All Rights Reserved 2001 GENERAL NOTES, LOCALITY PLAN & DRAWING INDEX

1 OF 27



Due diligence checklist

What you need to know before buying a residential property

Before you buy a home, you should be aware of a range of issues that may affect that property and impose restrictions or obligations on you, if you buy it. This checklist aims to help you identify whether any of these issues will affect you. The questions are a starting point only and you may need to seek professional advice to answer some of them. You can find links to organisations and web pages that can help you learn more, by visiting the Due diligence checklist page on the Consumer Affairs Victoria website (consumer.vic.gov.au/duediligencechecklist).

Urban living

Moving to the inner city?

High density areas are attractive for their entertainment and service areas, but these activities create increased traffic as well as noise and odours from businesses and people. Familiarising yourself with the character of the area will give you a balanced understanding of what to expect.

Is the property subject to an owners corporation?

If the property is part of a subdivision with common property such as driveways or grounds, it may be subject to an owners corporation. You may be required to pay fees and follow rules that restrict what you can do on your property, such as a ban on pet ownership.

Growth areas

Are you moving to a growth area?

You should investigate whether you will be required to pay a growth areas infrastructure contribution.

Flood and fire risk

Does this property experience flooding or bushfire?

Properties are sometimes subject to the risk of fire and flooding due to their location. You should properly investigate these risks and consider their implications for land management, buildings and insurance premiums.

Rural properties

Moving to the country?

If you are looking at property in a rural zone, consider:

- Is the surrounding land use compatible with your lifestyle expectations? Farming can create noise or odour that may be at odds with your expectations of a rural lifestyle.
- Are you considering removing native vegetation? There are regulations which affect your ability to remove native vegetation on private property.
- Do you understand your obligations to manage weeds and pest animals?

Can you build new dwellings?

Does the property adjoin crown land, have a water frontage, contain a disused government road, or are there any crown licences associated with the land?

Is there any earth resource activity such as mining in the area?

You may wish to find out more about exploration, mining and quarrying activity on or near the property and consider the issue of petroleum, geothermal and greenhouse gas sequestration permits, leases and licences, extractive industry authorisations and mineral licences.

Soil and groundwater contamination

Has previous land use affected the soil or groundwater?

You should consider whether past activities, including the use of adjacent land, may have caused contamination at the site and whether this may prevent you from doing certain things to or on the land in the future.

(04/10/2016)



Land boundaries

Do you know the exact boundary of the property?

You should compare the measurements shown on the title document with actual fences and buildings on the property, to make sure the boundaries match. If you have concerns about this, you can speak to your lawyer or conveyancer, or commission a site survey to establish property boundaries.

Planning controls

Can you change how the property is used, or the buildings on it?

All land is subject to a planning scheme, run by the local council. How the property is zoned and any overlays that may apply, will determine how the land can be used. This may restrict such things as whether you can build on vacant land or how you can alter or develop the land and its buildings over time.

The local council can give you advice about the planning scheme, as well as details of any other restrictions that may apply, such as design guidelines or bushfire safety design. There may also be restrictions – known as encumbrances – on the property's title, which prevent you from developing the property. You can find out about encumbrances by looking at the section 32 statement.

Are there any proposed or granted planning permits?

The local council can advise you if there are any proposed or issued planning permits for any properties close by. Significant developments in your area may change the local 'character' (predominant style of the area) and may increase noise or traffic near the property.

Safety

Is the building safe to live in?

Building laws are in place to ensure building safety. Professional building inspections can help you assess the property for electrical safety, possible illegal building work, adequate pool or spa fencing and the presence of asbestos, termites, or other potential hazards.

Building permits

Have any buildings or retaining walls on the property been altered, or do you plan to alter them?

There are laws and regulations about how buildings and retaining walls are constructed, which you may wish to investigate to ensure any completed or proposed building work is approved. The local council may be able to give you information about any building permits issued for recent building works done to the property, and what you must do to plan new work. You can also commission a private building surveyor's assessment.

Are any recent building or renovation works covered by insurance?

Ask the vendor if there is any owner-builder insurance or builder's warranty to cover defects in the work done to the property.

Utilities and essential services

Does the property have working connections for water, sewerage, electricity, gas, telephone and internet?

Unconnected services may not be available, or may incur a fee to connect. You may also need to choose from a range of suppliers for these services. This may be particularly important in rural areas where some services are not available.

Buyers' rights

Do you know your rights when buying a property?

The contract of sale and section 32 statement contain important information about the property, so you should request to see these and read them thoroughly. Many people engage a lawyer or conveyancer to help them understand the contracts and ensure the sale goes through correctly. If you intend to hire a professional, you should consider speaking to them before you commit to the sale. There are also important rules about the way private sales and auctions are conducted. These may include a cooling-off period and specific rights associated with 'off the plan' sales. The important thing to remember is that, as the buyer, you have rights.