# **PLAN OF SUBDIVISION**

## EDITION 1

## PS819190C/S17

## LOCATION OF LAND

PARISH: MAMBOURIN

TOWNSHIP: -SECTION: 20

CROWN ALLOTMENT: 3 (PART)

CROWN PORTION: -

TITLE REFERENCE: C/T VOL 12400 FOL 282

LAST PLAN REFERENCE: S17 on PS 819190C/S16

POSTAL ADDRESS: 370 BLACK FOREST ROAD (at time of subdivision) MAMBOURIN VIC 3024

MGA94 CO-ORDINATES: E: 289 150 ZONE: 55

(of approx centre of land in plan) N: 5 803 560

Council Name: Wyndham City Council

Council Reference Number: WYS5886/21 Planning Permit Reference: WYP11481/19 SPEAR Reference Number: S185836V

#### Certification

This plan is certified under section 6 of the Subdivision Act 1988

Digitally signed by: Mark Tenner for Wyndham City Council on 06/09/2023

Public Open Space

A requirement for public open space under section 18 or 18A of the Subdivision Act 1988

has been made and the requirement has been satisfied

Statement of Compliance issued: 06/09/2023

## VESTING OF ROADS AND/OR RESERVES

IDENTIFIER	COUNCIL / BODY / PERSON
ROAD R-17	WYNDHAM CITY COUNCIL
RESERVE No.13	WYNDHAM CITY COUNCIL

Land being subdivided is enclosed within thick continuous lines.

Lots 1 to 1700, and S1 to S17 (all inclusive) have been omitted from this plan.

None of the easements and rights set out in section (2) of Section 12 of the

Subdivision Act 1988 are implied over any of the land in this plan.

Lots in this plan may be affected by one or more Owners Corporation(s). For details of Owners Corporation(s) including purpose, responsibility and entitlement and liability, see Owners Corporation search, Owners Corporation rules and Owners Corporation additional information.

**NOTATIONS** 

NOTATIONS

**DEPTH LIMITATION: DOES NOT APPLY** 

SURVEY:

This plan is based on survey BP003363K & PS825328P

STAGING:

This is a staged subdivision

Planning Permit No. WYP 11481 / 19

This survey has been connected to permanent marks No(s). PM28 & PM63

In Proclaimed Survey Area No. -

## EASEMENT INFORMATION

LEGEND: A - Appurtenant Easement E - Encumbering Easement R - Encumbering Easement (Road)

Easement Reference	Purpose	Width (Metres)	Origin	Land Benefited / In Favour of		
E-33	PARTYWALL	0.20	THIS PLAN - PS819190C/S17	RELEVANT ABUTTING LOT		
E-36	DRAINAGE	2	THIS PLAN - PS819190C/S17	WYNDHAM CITY COUNCIL		
E-46	SEWERAGE	SEE DIAGRAM	THIS PLAN - PS819190C/S17	GREATER WESTERN WATER CORPORATION		
E-47	DRAINAGE	SEE DIAGRAM	THIS PLAN - PS819190C/S17	WYNDHAM CITY COUNCIL		
E-49	SEWERAGE	SEE DIAGRAM	THIS PLAN - PS819190C/S17	GREATER WESTERN WATER CORPORATION		
E-49	DRAINAGE	SEE DIAGRAM	THIS PLAN - PS819190C/S17	WYNDHAM CITY COUNCIL		
E-53	SEWERAGE	3	THIS PLAN - PS819190C/S17	GREATER WESTERN WATER CORPORATION		
E-53	DRAINAGE	3	THIS PLAN - PS819190C/S17	WYNDHAM CITY COUNCIL		
E-58	SEWERAGE	5	THIS PLAN - PS819190C/S17	GREATER WESTERN WATER CORPORATION		
E-58	SUPPLY OF WATER (THROUGH UNDERGROUND PIPES)	5	THIS PLAN - PS819190C/S17	GREATER WESTERN WATER CORPORATION		

MAMBOURIN ESTATE - STAGE 17 (49 LOTS)

AREA OF STAGE - 2.505ha

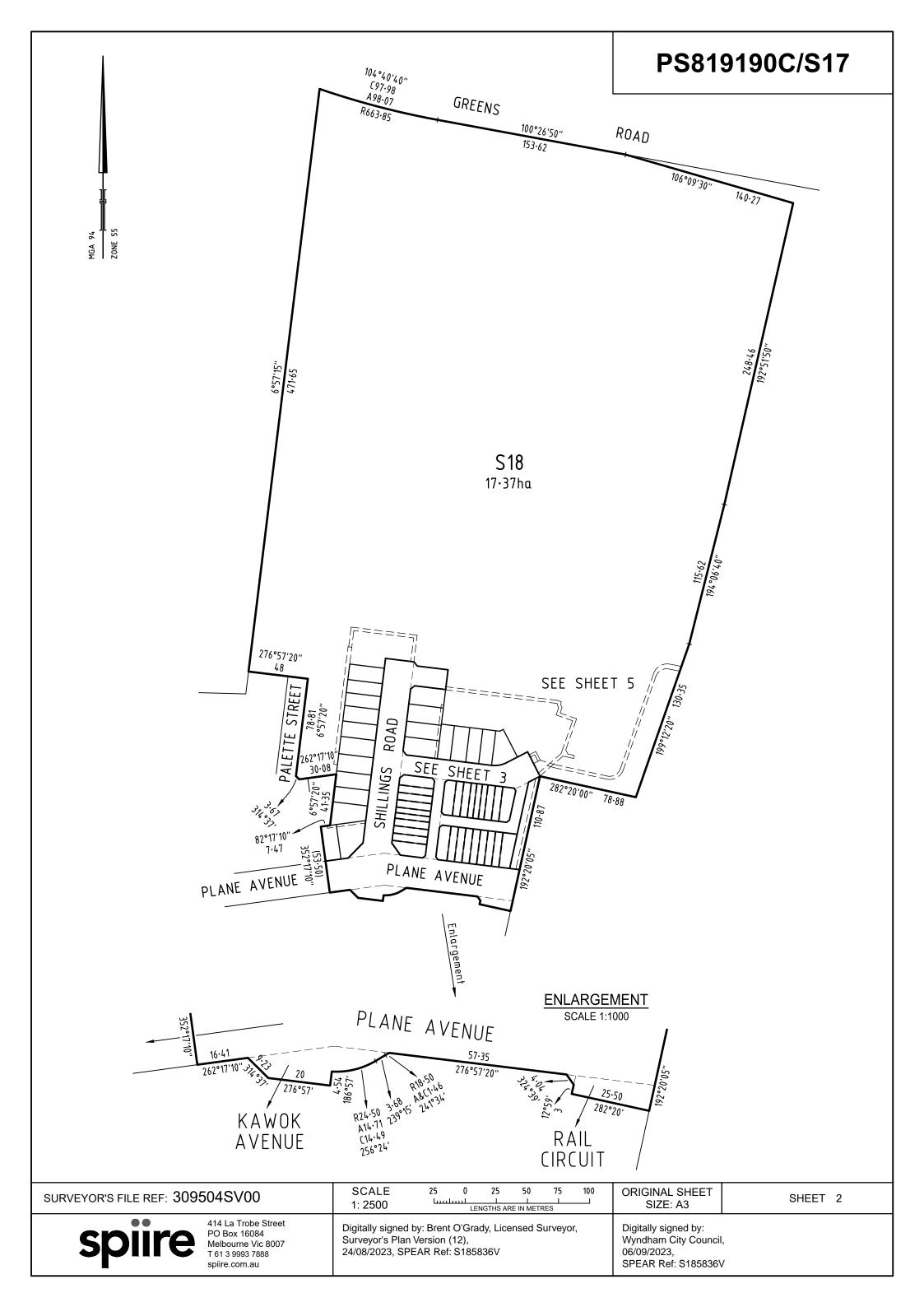


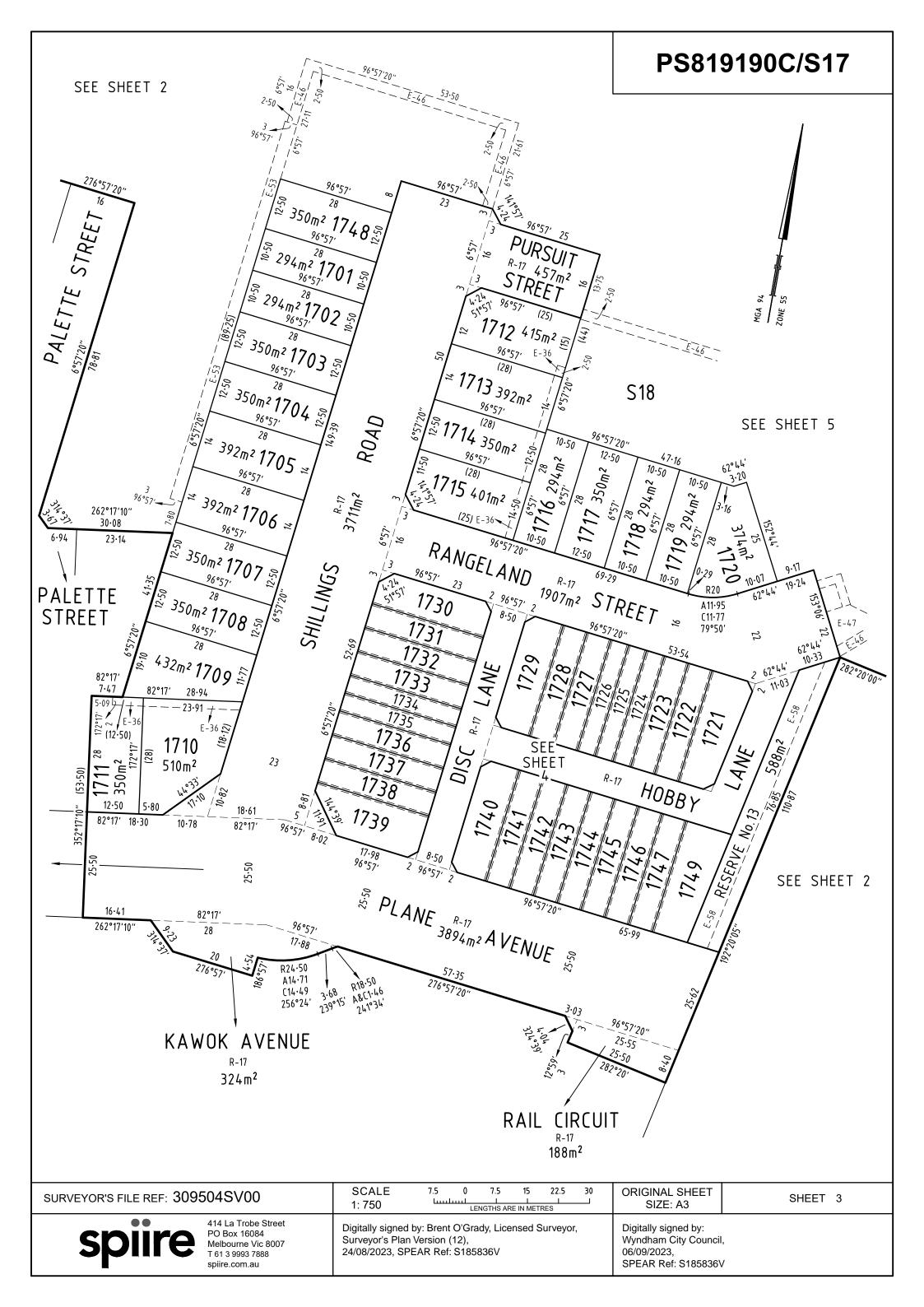
414 La Trobe Street PO Box 16084 Melbourne Vic 8007 T 61 3 9993 7888 spiire.com.au SURVEYORS FILE REF: 309504SV00

ORIGINAL SHEET SIZE: A3

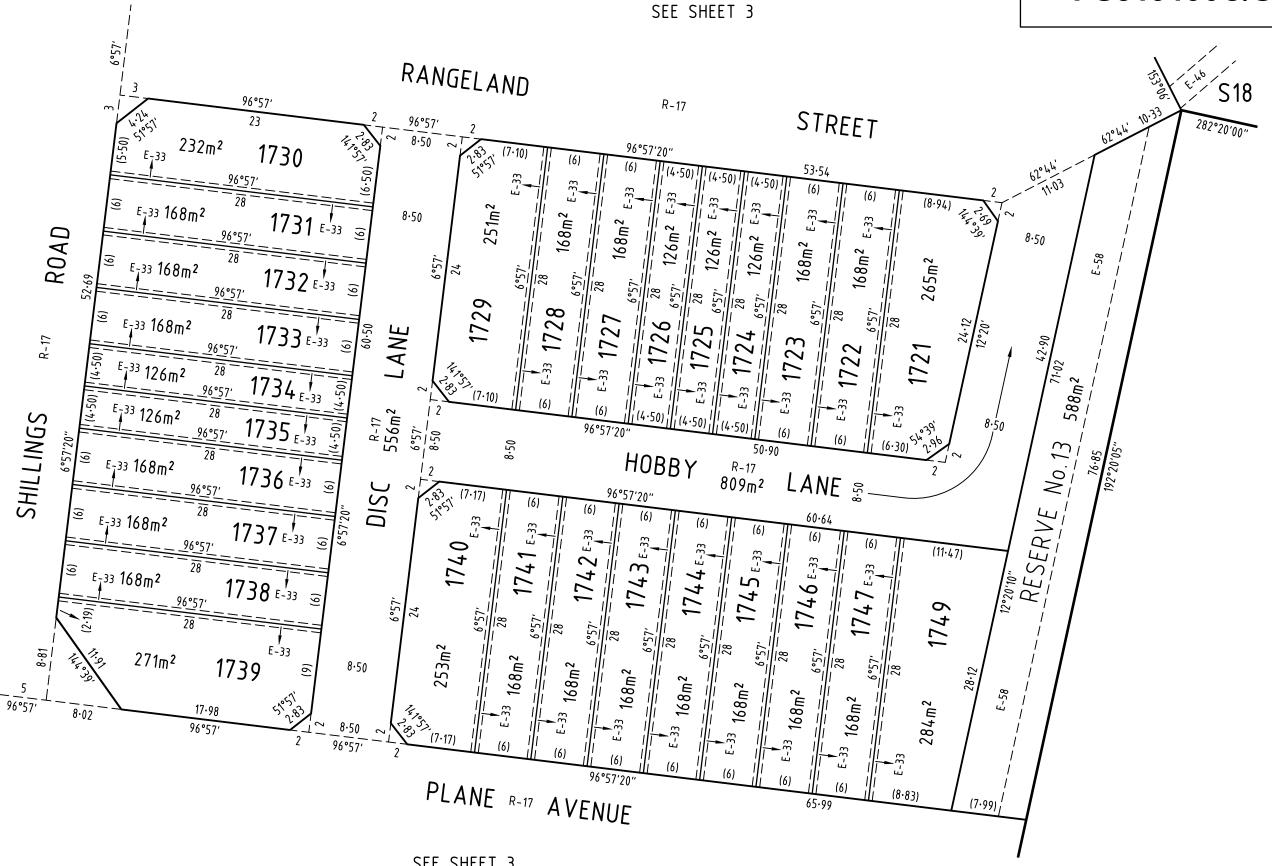
SHEET 1 OF 6

Digitally signed by: Brent O'Grady, Licensed Surveyor, Surveyor's Plan Version (12), 24/08/2023. SPEAR Ref: S185836V





## PS819190C/S17



SEE SHEET 3

SURVEYOR'S FILE REF: 309504SV00

MGA 94

414 La Trobe Street PO Box 16084 Melbourne Vic 8007 T 61 3 9993 7888

SCALE 1: 400 LENGTHS ARE IN METRES

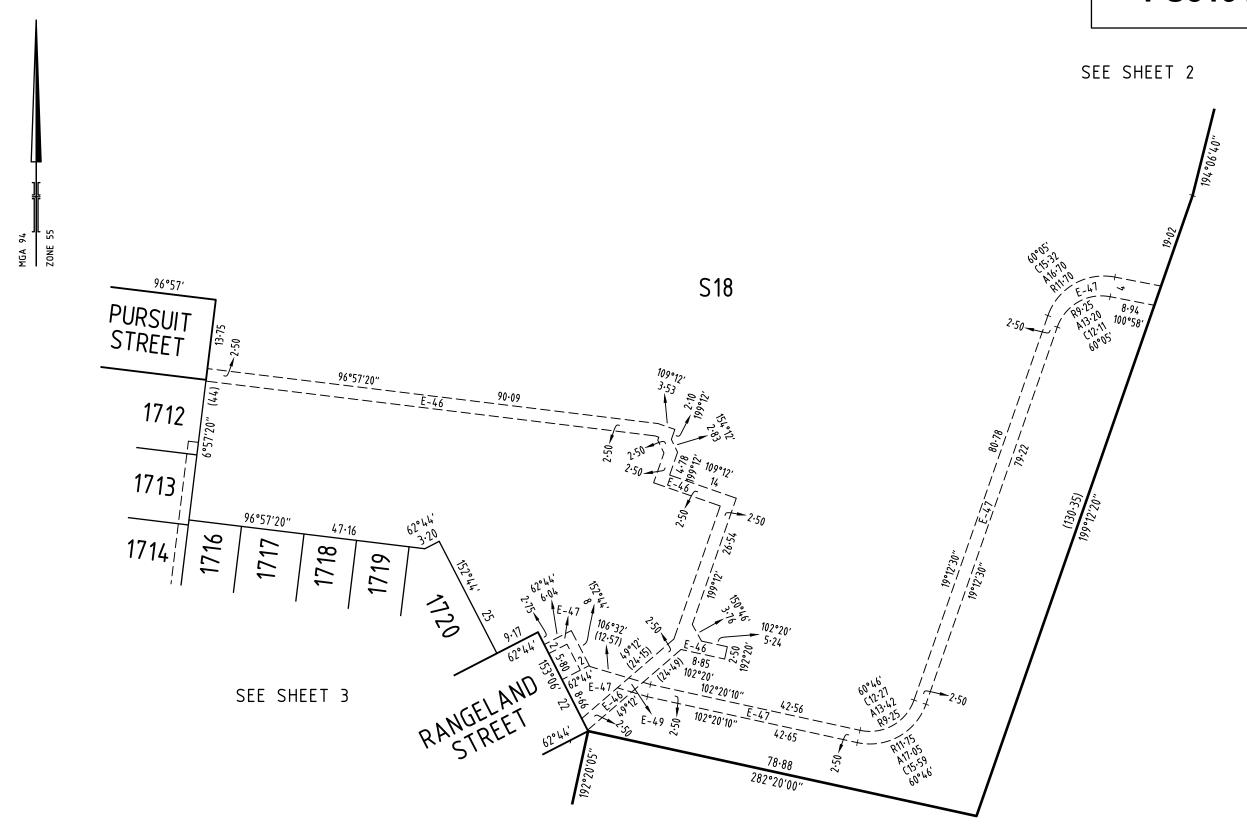
**ORIGINAL SHEET** SIZE: A3

SHEET 4

Digitally signed by: Brent O'Grady, Licensed Surveyor, Surveyor's Plan Version (12), 24/08/2023, SPEAR Ref: S185836V

Digitally signed by: Wyndham City Council, 06/09/2023, SPEAR Ref: S185836V

# PS819190C/S17



SURVEYOR'S FILE REF: 309504SV00

spiire

414 La Trobe Street PO Box 16084 Melbourne Vic 8007 T 61 3 9993 7888 spiire.com.au SCALE 7.5 0 7.5 15 22.5 30 1: 750 LENGTHS ARE IN METRES

Digitally signed by: Brent O'Grady, Licensed Surveyor, Surveyor's Plan Version (12), 24/08/2023, SPEAR Ref: S185836V ORIGINAL SHEET SIZE: A3

SHEET 5

Digitally signed by: Wyndham City Council, 06/09/2023, SPEAR Ref: S185836V

## PS819190C/S17

### **CREATION OF RESTRICTION 17A**

The following restriction is to be created upon registration of Plan of Subdivision No. PS819190C/S17 (Plan of Subdivision) by way of a restrictive covenant and as a restriction as defined in the Subdivision Act 1988.

#### TABLE OF LAND BURDENED AND LAND BENEFITED:

Burdened Lot No.	Benefited Lots	Burdened Lot No.	Benefited Lots	Burdened Lot No.	Benefited Lots	Burdened Lot No.	Benefited Lots
1703	1702, 1704	1707	1706, 1708	1711	1709, 1710	1715	1714, 1716
1704	1703, 1705	1708	1707, 1709	1712	1713	1717	1716, 1718
1705	1704, 1706	1709	1708, 1710, 1711	1713	1712, 1714, 1716	1720	1719
1706	1705, 1707	1710	1709, 1711	1714	1713, 1715, 1716	1748	1701

#### **DESCRIPTION OF RESTRICTION**

Except with the written consent of each and every registered proprietor of a benefiting Lot on the Plan of Subdivision the registered proprietor or proprietors for the time being of any burdened Lot on the Plan of Subdivision shall not:

#### Design Guidelines and MCP

- (a) build or allow to be built on the Lot any building other than a building which has been constructed in accordance with the endorsed Memorandum of Common Provisions (MCP) registered in Dealing Number AA9390, which MCP is incorporated into this Restriction.
- (b) build or allow to be built on the lot any building other than a building that has been approved by Frasers Property Australia in accordance with the Mambourin Design & Siting Guidelines prior to the issue of a building permit.

#### **Expiry**

(1) This restriction shall cease to burden any lot on the Plan of Subdivision upon the issue of an occupancy permit under the Building Act 1993 or with effect 5 years from the date of registration.

### **CREATION OF RESTRICTION 17B**

The following restriction is to be created upon registration of Plan of Subdivision No. PS819190C/S17 (Plan of Subdivision) by way of a restrictive covenant and as a restriction as defined in the Subdivision Act 1988.

#### TABLE OF LAND BURDENED AND LAND BENEFITED:

Burdened Lot No.	Benefited Lots	Burdened Lot No.	Benefited Lots	Burdened Lot No.	Benefited Lots	Burdened Lot No.	Benefited Lots
1701	1702, 1748	1725	1724, 1726	1734	1733, 1735	1743	1742, 1744
1702	1701, 1703	1726	1725, 1727	1735	1734, 1736	1744	1743, 1745
1716	1713, 1714, 1715, 1717	1727	1726, 1728	1736	1735, 1737	1745	1744, 1746
1718	1717, 1719	1728	1727, 1729	1737	1736, 1738	1746	1745, 1747
1719	1718, 1720	1729	1728	1738	1737, 1739	1747	1746, 1749
1721	1722	1730	1731	1739	1738	1749	1747
1722	1721, 1723	1731	1730, 1732	1740	1741		
1723	1722, 1724	1732	1731, 1733	1741	1740, 1742		
1724	1723, 1725	1733	1732, 1734	1742	1741, 1743		

Lot 1701, 1702, 1716, 1718, and 1719 are defined as Type A lots under the Small Lot Housing Code.

Lot 1721 to 1747 (both inclusive), and 1749 are defined as Type B lots under the Small Lot Housing Code.

### DESCRIPTION OF RESTRICTION

Except with the written consent of each and every registered proprietor of a benefiting lot on the Plan of Subdivision the registered proprietor or proprietors for the time being of any burdened Lot on the Plan of Subdivision in the table as a lot subject to the 'Small Lot Housing Code' shall not:

Small Lot Housing Code

- (a) build or allow to be built or remain on lots 1701, 1702, 1716, 1718, and 1719 any remaining building or structure that has not been constructed in accordance with the 'Small Lot Building Code (Type A)' unless in an accordance with a planning permit granted to construct a dwelling on the lot.
- (b) build or allow to be built or remain on lots 1721 to 1747 (both inclusive), and 1749 any remaining building or structure that has not been constructed in accordance with the 'Small Lot Building Code (Type B)' unless in an accordance with a planning permit granted to construct a dwelling on the lot.

### Expiry

(1) This restriction shall cease to have effect on a lot after the issuing of the occupancy permit under the Building Act 1993 for the whole of the dwelling on that lot.

## **CREATION OF RESTRICTION 17C**

The following restriction is to be created upon registration of Plan of Subdivision No. PS819190C/S17 (Plan of Subdivision) by way of a restrictive covenant and as a restriction as defined in the Subdivision Act 1988.

### TABLE OF LAND BURDENED AND LAND BENEFITED:

Burdened Lot No. Benefited Lots

1721 1722
1749 1747

Note: The burdened lots fall within the Design and Development Overlay Schedule 10 (DDO10) under the Wyndham Planning Scheme.

### DESCRIPTION OF RESTRICTION

The registered proprietor or proprietors for the time being of any burdened lot must not construct a dwelling on that burdened lot unless the dwelling proposed to be constructed contains the building treatments detailed below;

- (a) External Façade Window/Doors
- Conventional external façade glazing system.
- (a) External Façade Walls
  - Masonry construction including brick veneer combined with an internal stud wall clad internally with 10mm thick plasterboard. The stud wall will be separated from the veneer by 20mm, and the cavity will include fibreglass fibrous insulation not less than 75mm x 11kg/m3. Care must be taken to ensure that mortar is full depth, and that all junctions and gaps are well sealed using resilient mastic eg. Sikaflex Pro.
  - Should lightweight construction be adopted, facade walls will be constructed using 92mm steel studs clad externally using 9mm cement sheet and internally using 13mm thick fire rated plasterboard. The partition cavity must include 75mm x 14kg/m3 fibreglass fibrous insulation, and all junctions and gaps must be well sealed using resilient mastic eg. Sikaflex Pro.
- a) Roof / Ceiling Construction
- Conventional roof / ceiling construction including external metal deck sheeting, building blanket incorporating fibrous insulation and sisalation, and a suspended plasterboard ceiling.

SURVEYOR'S FILE REF: 309504SV00		ORIGINAL SHEET SIZE: A3	SHEET 6
Spire 414 La Trobe Street PO Box 16084 Melbourne Vic 8007 T 61 3 9993 7888 spiire.com.au	Digitally signed by: Brent O'Grady, Licensed Surveyor, Surveyor's Plan Version (12), 24/08/2023, SPEAR Ref: S185836V	Digitally signed by: Wyndham City Council 06/09/2023, SPEAR Ref: S185836\	

## **OWNERS CORPORATION SCHEDULE**

## PS819190C/S17

Owners Corporation No. 1 Plan No. PS819190C

Land affected by Owners Corporation: ALL LAND AFFECTED BY OWNERS CORPORATION 1 ON PREVIOUS STAGES OF THIS PLAN AND ALL OF THE LOTS IN THE TABLE

**BELOW** 

Common Property No.: 1

Limitations of Owners Corporation:

Notations

Unlimited

Totals		
	Entitlement	Liability
This schedule	5890	491
Balance of existing OC	8610	6611
Overall Total	14500	7102

	Lot Entitlement and Lot Liability										
Lot	Entitlement	Liability	Lot	Entitlement	Liability	Lot	Entitlement	Liability	Lot	Entitlement	Liability
1701	10	10									
1702	10	10									
1703	10	10									
1704	10	10									
1705	10	10									
1706	10	10									
1707	10	10									
1708	10	10									
1709	10	10									
1710	10	10									
1711	10	10									
1712	10	10									
1713	10	10									
1714	10	10									
1715	10	10									
1716	10	10									
1717	10	10									
1718	10	10									
1719	10	10									
1720	10	10									
1721	10	10									
1722	10	10									
1723	10	10									
1724	10	10									
1725	10	10									
1726	10	10									
1727	10	10									
1728	10	10									
1729	10	10									
1730	10	10									
1731	10	10									
1732	10	10									
1733	10	10									
1734	10	10									
1735	10	10									
1736	10	10									
1737	10	10									
1738	10	10									
1739	10	10									
1740	10	10									
1741	10	10									
1742	10	10									
1743	10	10									
1744	10	10									
1745	10	10									
1746	10	10									
1740	10	10									
1747	10	10									
1748	10	10									
S18	5400	10									
310	J-100	<u>'</u>		<u> </u>		1				<u> </u>	



414 La Trobe Street PO Box 16084 Melbourne VIC 8007 T 61 3 9993 7888 spiire.com.au

Surveyors file reference: 309504SV00

SHEET 1

ORIGINAL SHEET SIZE: A3

Surveyor's Plan Version (12),

Digitally signed by: Wyndham City Council, 06/09/2023, SPEAR Ref: S185836V

Digitally signed by: Brent O'Grady, Licensed Surveyor, 24/08/2023, SPEAR Ref: S185836V