Delivered by LANDATA®, timestamp 08/12/2022 14:32 Page 1 of 10 © State of Victoria. This publication is copyright. No part may be reproduced by any process except in accordance with the provisions of the Copyright Act 1968 (Cth) and for the purposes of Section 32 of the Sale of Land Act 1962 or pursuant to a written agreement. The information is only valid at the time and in the form obtained from the LANDATA® System. None of the State of Victoria, LANDATA®, Secure Electronic Registries Victoria Pty Ltd (ABN 86 627 986 396) as trustee for the Secure Electronic Registries Victoria Trust (ABN 83 206 746 897) accept responsibility for any subsequent release, publication or reproduction of the information.

# Memorandum of common provisions Section 91A Transfer of Land Act 1958

**Privacy Collection Statemen** 

The information in this form is collected under statutory authority and is used for the purpose of maintaining publicly searchable registers and indexes.

| Lodged by      |  |   |
|----------------|--|---|
| Name:          | RUSSELL KENNEDY                          |   |
| Phone:         | 9609 1539                                | 1                                       |
| Address:       | LEVEL 12, 469 LA TROBE STREET, MELBOURNE |   |
| Reference:     | KAE 308647-00638 STAGE 48 THE GROVE      | *************************************** |
| Customer code: | 17829T                                   |   |

This memorandum contains provisions which are intended for inclusion in instruments and plans to be subsequently lodged for registration.

#### **PRELIMINARIES**

- Α This MCP provides details of the approved building envelopes and the information necessary to interpret the approved building envelopes.
- В This MCP includes:
  - i. Any varied design parameters from the Building Regulations.
  - Matters not covered by the Building Regulations.
- C Any matter not addressed in this MCP will still need to be addressed as required by the Building Regulations.
- This MCP is retained by the Registrar of Titles pursuant to Section 91(A) of the Transfer of Land D Act.

# **PROVISIONS**

Any building requiring a building permit to be constructed on a lot to which this MCP applies must be sited within the approved building envelope.

This MCP will specify any encroachments allowed outside the approved building envelope.

#### 1 **TEXT OF RESTRICTIONS**

- 1.1 Minimum street setbacks (refer regulation 74)
- The following may encroach a maximum of 1.5 metres into the minimum front street setback and 1 1.1.1 metre into the setback on a side street or laneway:
  - Façade treatments, balconies, verandas, open porches, covered walkways and porticos that а are less than 6.6 metres high.
  - b Eaves, facias and gutters.

35271702A V3

- 1. The provisions are to be numbered consecutively from number 1.
- 2. Further pages may be added but each page should be consecutively numbered.
- 3. To be used for the inclusion of provisions in instruments and plans.

### 91ATLA

Page 1 of 10

### THE BACK OF THIS FORM MUST NOT BE USED

# 1.2 Side and rear Setbacks (refer regulation 79)

- 1.2.1 Side and rear setbacks for building elements (such as walls and roof coverings) must comply with the requirements specified in the height and setback profiles. The setback profile identifier codes are noted on the building envelope plans contained in this MCP.
- 1.2.2 If a lot is shown with the profile identifier codes A and B on opposite side boundaries, the codes can be interchanged.
- 1.2.3 In addition to the allowable encroachments in the Building Regulations, the following can encroach into the minimum side and rear setback specified by the relevant setback profile identifier code:
  - a Outbuildings not exceeding 10 square metres in area and 3 metres in height.

# 1.3 Walls on boundaries (refer regulations 80)

- 1.3.1 A dwelling wall on a rear boundary must be setback 1 metre except for a garage which may be constructed on the rear boundary.
- 1.4 Solar access to existing north-facing habitable room windows (refer regulation 82)
- 1.4.1 Reference to an existing north-facing habitable room window refers to ground floor windows only.
- 1.4.2 Any proposed north-facing habitable room window at ground level in a proposed dwelling on a lot must be clear to the sky and setback more than 3 metres from the north boundary of that lot if it is to be considered, once constructed, as an 'existing' north-facing habitable room window for the purposes of regulation 82.

### 1.5 Overshadowing of recreational private open space (refer regulation 83)

- 1.5.1 If sunlight to the secluded private open space of an existing dwelling on an adjoining lot is to be reduced by the construction of a dwelling, then at least 25 square metres with a minimum dimension of 3 metres of secluded private open space should receive a minimum of 5 hours of sunlight between 9am and 3pm on 22 September.
- 1.5.2 The 25 square metres minimum area with a minimum dimension of 3 metres can be measured in different locations during the day provided the area is always secluded private open space.

### 1.6 Overlooking (refer regulation 84)

1.6.1 The overlooking control area is identified in the relevant setback identifier profile codes shown on the building envelope plan.

### 1.7 Lots 300 square metres in area or greater

The following additional clauses apply to lots that are 300 square metres in area or greater:

### 1.7.1 Garages:

A garage on a lot must be set back at least 5 metres from the front boundary of the lot.

### 1.7.2 One dwelling on a lot:

Only one dwelling may be constructed on the lot.

91ATLA V3

Page 2 of 10

# THE BACK OF THIS FORM MUST NOT BE USED

#### 1.8 Lots less than 300 square metres in area

1.8.1 Except for provision 1.9.1, this MCP does not apply to lots less than 300 square metres in area. Relevant lots are subject to the Small Lot Housing Code or a separate specific Planning Permit for the construction of a dwelling.

#### 1.9 **Design Approval**

The design of a dwelling must be in accordance with The Grove Design and Siting Guidelines and any building or part of a building that is visible from a road reserve or other reserve must be approved by Frasers before lodging an application for a building permit.

#### 2 NOTES ON THIS MCP

#### 2.1 **Conflicting Annotation**

2.1.1 In the case of a conflicting annotation between the plan of subdivision and this MCP, the MCP supersedes the plan.

#### 2.2 **Natural Ground Level**

Ground level after engineering works associated with the subdivision is to be regarded as natural ground level.

#### 2.3 **Easements**

2.3.1 Buildings must not cover registered easements unless approved by the relevant authority.

#### 2.4 **Edge Lots**

- 2.4.1 Edge lots are those lots that are part of the same certified plan of subdivision but share one or more common boundaries with or otherwise adjoin a lot that is not part of the same certified plan of subdivision.
- 2.4.2 Regulation 71 applies to an edge lot regardless of Section 1 of this MCP.

#### 2.5 **Driveway Crossovers**

Relocation of a driveway crossover or addition of a driveway crossover to a corner lot is permitted with written approval from Frasers and Council. Relocated crossovers must be constructed at the lot owners expense in accordance with Wyndham City Council specifications and be of the same finish as that originally provided. The existing crossover must be removed and the verge, kerb and footpath constructed to the same standard as the adjoining verge, kerb and footpath at the expense of the lot owner.

#### 2.6 **General Definitions**

- 2.6.1 Approved building envelope means the building envelope for a particular lot contained in this MCP.
- 2.6.2 **Building envelope** means an area within each lot where development of a dwelling, shed and garage is allowed subject to the provisions of this MCP.
- Building envelope plan means the plan which is contained in this MCP showing dwelling setbacks and other related matters.

91ATLA V3

Page 3 of 10

### THE BACK OF THIS FORM MUST NOT BE USED

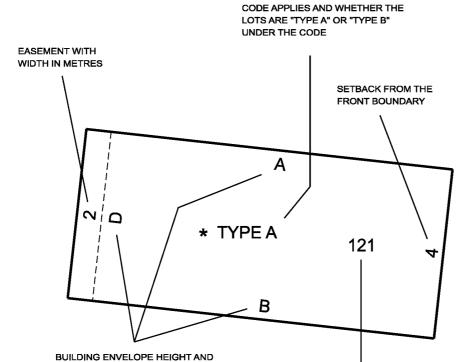
- 2.6.4 **Corner lot** means a lot sited at the intersection of two streets (excluding laneways) where those streets form boundaries of the lot.
- 2.6.5 **Frasers** means Frasers Property The Grove Pty Ltd ACN 107 356 383 or any associated entity or related body corporate of Frasers.
- 2.6.6 Front Fence means a fence forward of the side boundary fence or along the front boundary.
- 2.6.7 Front Building Line means the front façade wall excluding any façade treatment or engaged pier.
- 2.6.8 **Private Open Space** has same the meaning as in the building regulations.
- 2.6.9 **Regulations** means the Building Regulations 2018 or any subsequent regulations made pursuant to the Building Act.
- 2.6.10 Secluded Private Open Space has the same meaning as in the building regulations.
- 2.6.11 **The Grove Design and Siting Guidelines** means the design and siting guidelines prepared by Frasers, as amended from time to time.

91ATLA V3

# DIAGRAMS ILLUSTRATING THE INTERPRETATION OF THE BUILDING ENVELOPE AND THE ANNOTATION WITH RESPECT TO ALL EDGE LOTS IN THIS STAGE DEVELOPMENT

INDICATES THE SMALL LOT HOUSING

LOT NUMBER







Breese Pitt Dixon Pty Ltd 1/19 Cato Street Hawthorn East Vic 3123 Ph: 8823 2300 Fax: 8823 2310 www.bpd.com.au info@bpd.com.au 8352/48, SURVEYORS VERSION C

Page 5 of 10

91ATLA

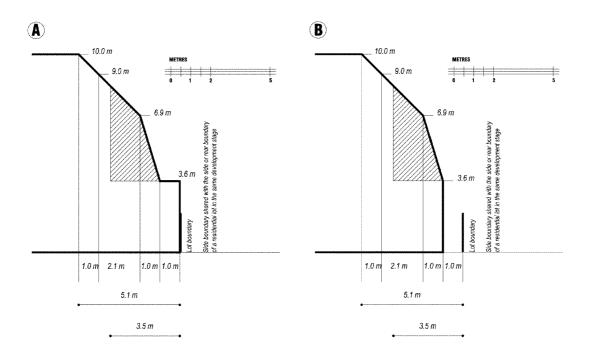
# THE BACK OF THIS FORM MUST NOT BE USED

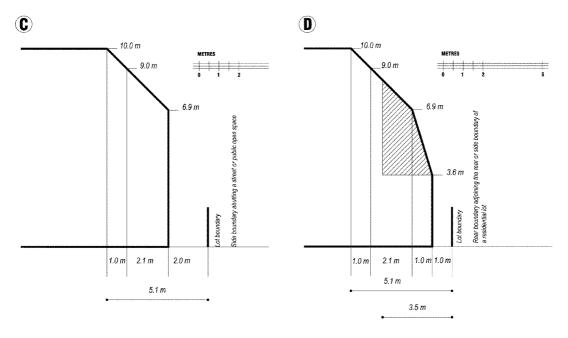
SETBACK PROFILE IDENTIFIER CODE

Land Use Victoria contact details: see www.delwp.vic.gov.au/property>Contact us

V3

### BUILDING HEIGHT AND SETBACK PROFILES REFERENCED IN BUILDING ENVELOPE DIAGRAM







Breese Pitt Dixon Pty Ltd 1/19 Cato Street Hawthorn East Vic 3123 Ph: 8823 2300 Fax: 8823 2310 www.bpd.com.au info@bpd.com.au 8352/48, SURVEYORS VERSION C

#### **EASEMENT REQUIREMENT**

WHERE A PROFILE WHEN APPLIED COVERS AN EASEMENT, THE PORTION OF THE PROFILE ABOVE THE EASEMENT CANNOT BE CONSIDERED FOR APPROVAL / BUILT UPON. THIS MAY VARY ONLY IN THE CIRCUMSTANCES WHERE BUILDING ON THE EASEMENT RECEIVES PRIOR WRITTEN CONSENT OF THE RELEVANT AUTHORITY.



OVERLOOKING CONTROL AREA

(refer 'overlooking' in MCP)

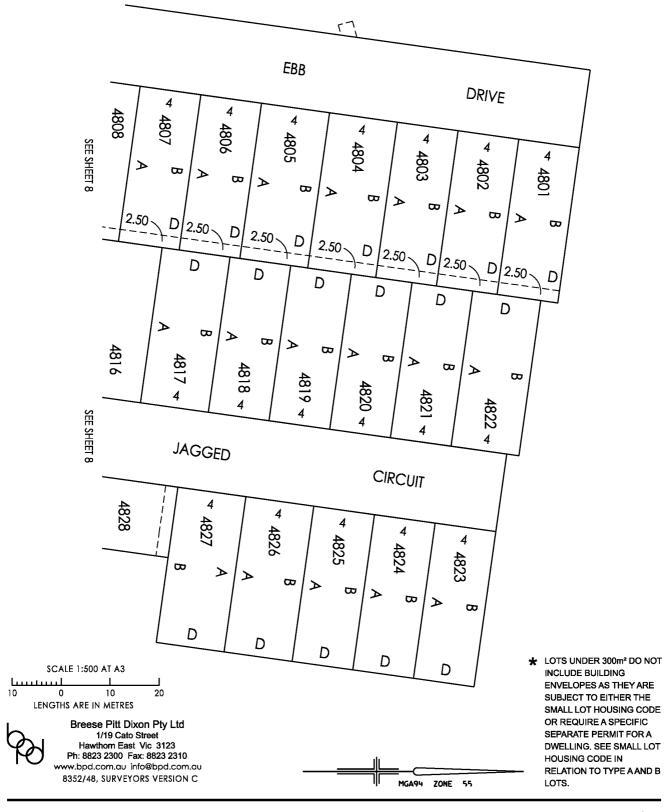
METRES

91ATLA V3

Page 6 of 10

# THE BACK OF THIS FORM MUST NOT BE USED

### BUILDING ENVELOPE DIAGRAM INCLUDING HEIGHT AND SETBACK PROFILE IDENTIFIER CODE

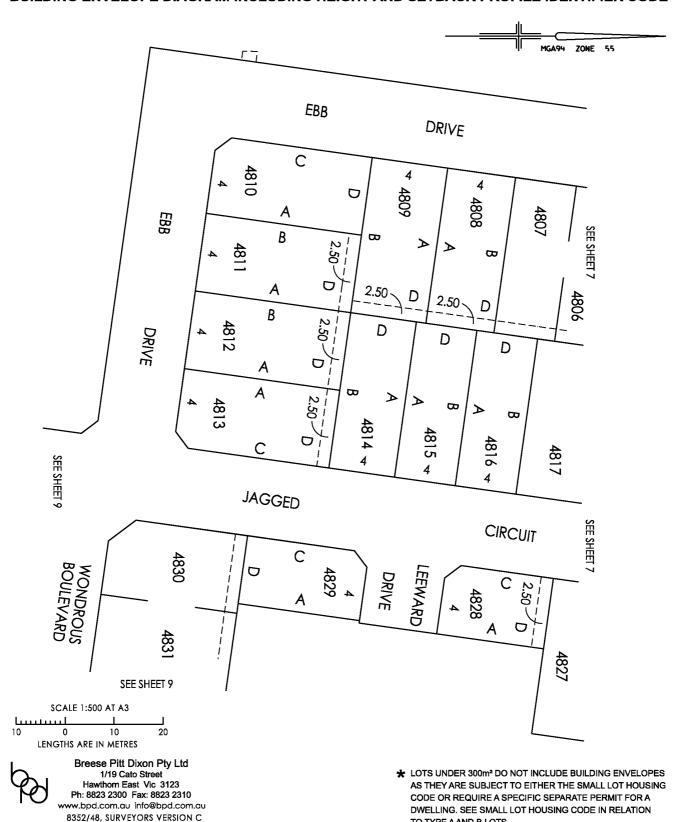


91ATLA V3

Page 7 of 10

# THE BACK OF THIS FORM MUST NOT BE USED

# BUILDING ENVELOPE DIAGRAM INCLUDING HEIGHT AND SETBACK PROFILE IDENTIFIER CODE



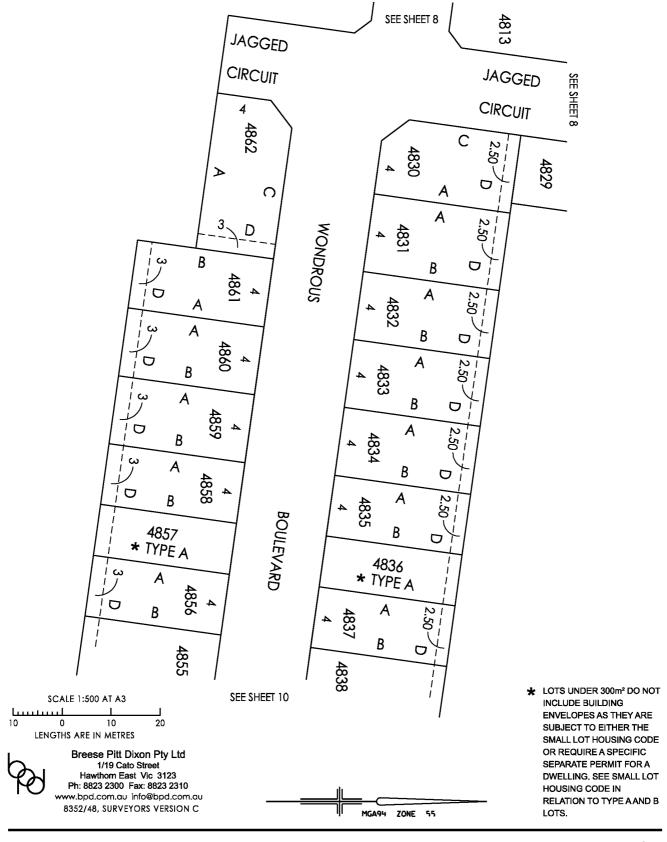
91ATLA V3

TO TYPE A AND B LOTS.

Page 8 of 10

# THE BACK OF THIS FORM MUST NOT BE USED

# BUILDING ENVELOPE DIAGRAM INCLUDING HEIGHT AND SETBACK PROFILE IDENTIFIER CODE

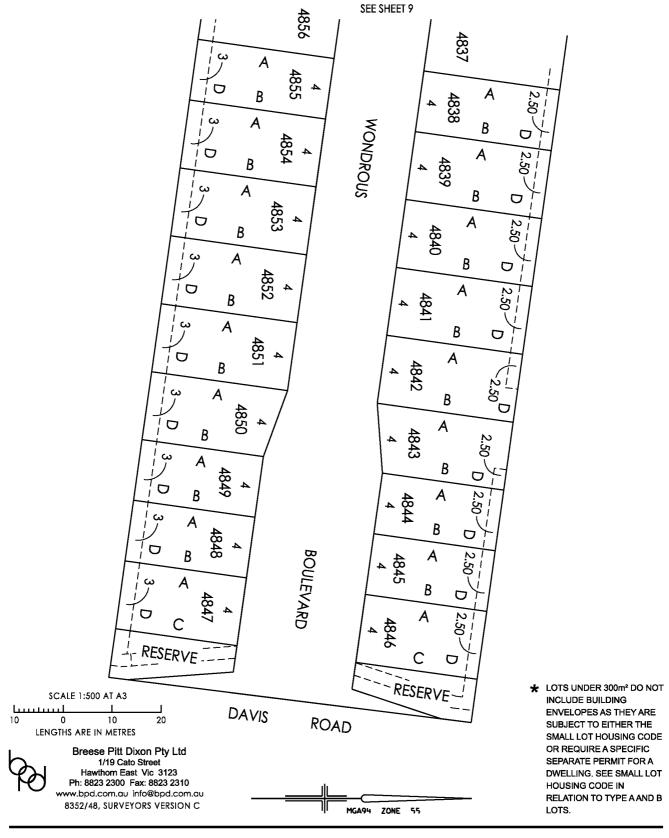


91ATLA V3

Page 9 of 10

# THE BACK OF THIS FORM MUST NOT BE USED

### BUILDING ENVELOPE DIAGRAM INCLUDING HEIGHT AND SETBACK PROFILE IDENTIFIER CODE



91ATLA V3

Page 10 of 10

# THE BACK OF THIS FORM MUST NOT BE USED